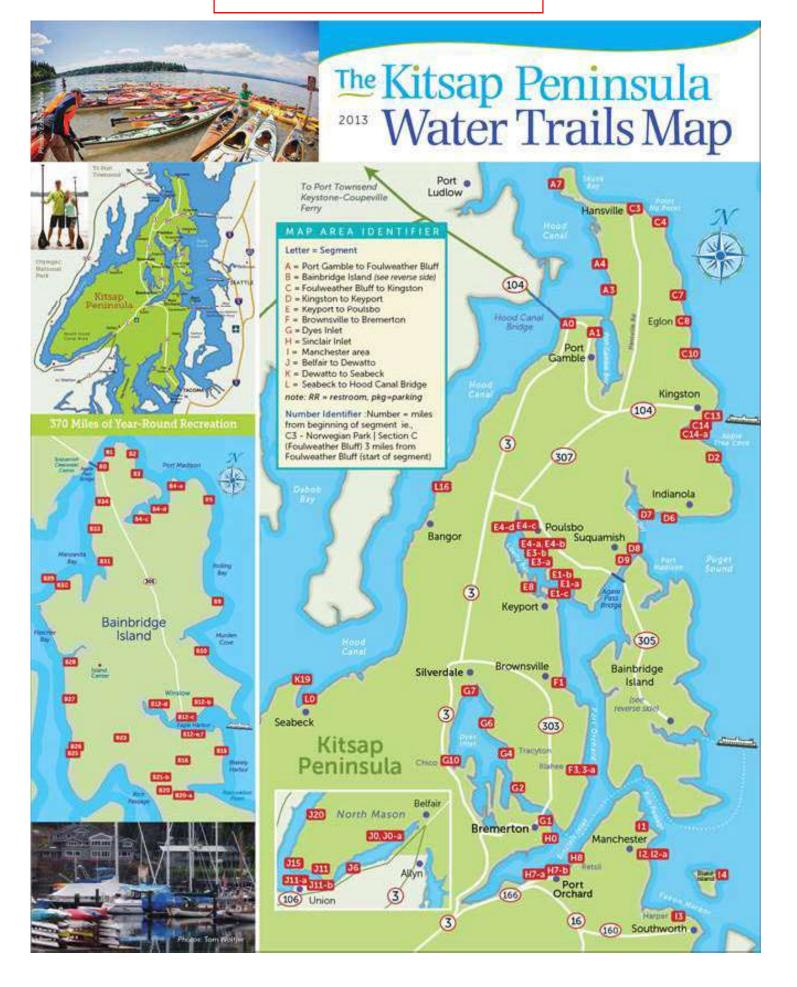
APPENDIX C



Non-Motorized Facilities



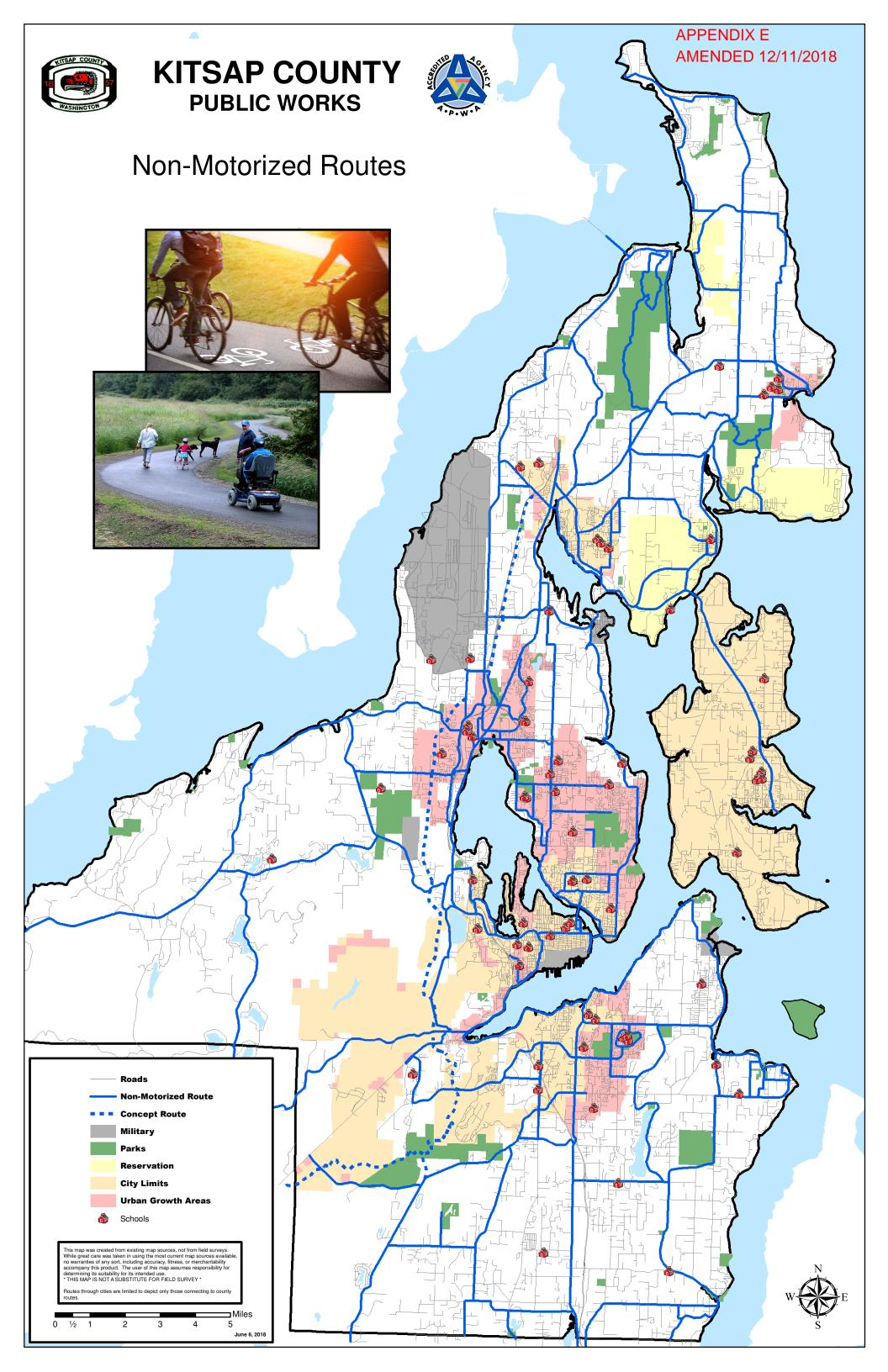


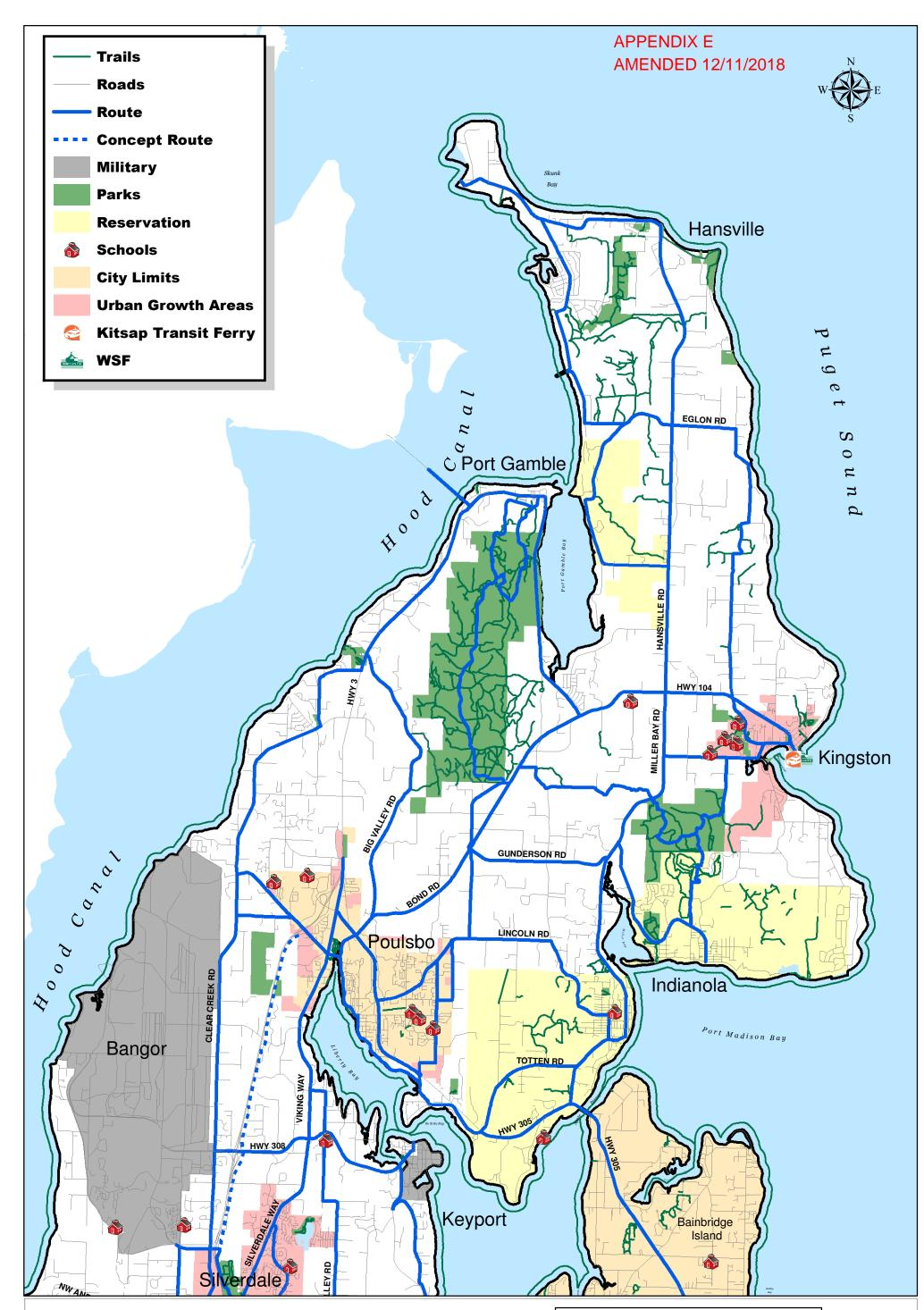
tewardship of the lands and waters being used. In short, users assume a personal responsibility for the care of the

source.

The vision for KISapa KIKSap Lounty Water Irali Is a network of launch and landing sites, or "trail heads," that allow people in paddle or small sail boats to enjoy the historic, scenic and environmental richness of Puget Sound through multiple-day and single-day trips. The water trails will promote safe and responsible use, while protecting and increasing appreciation of environmental and cultural resources through education and coordination.









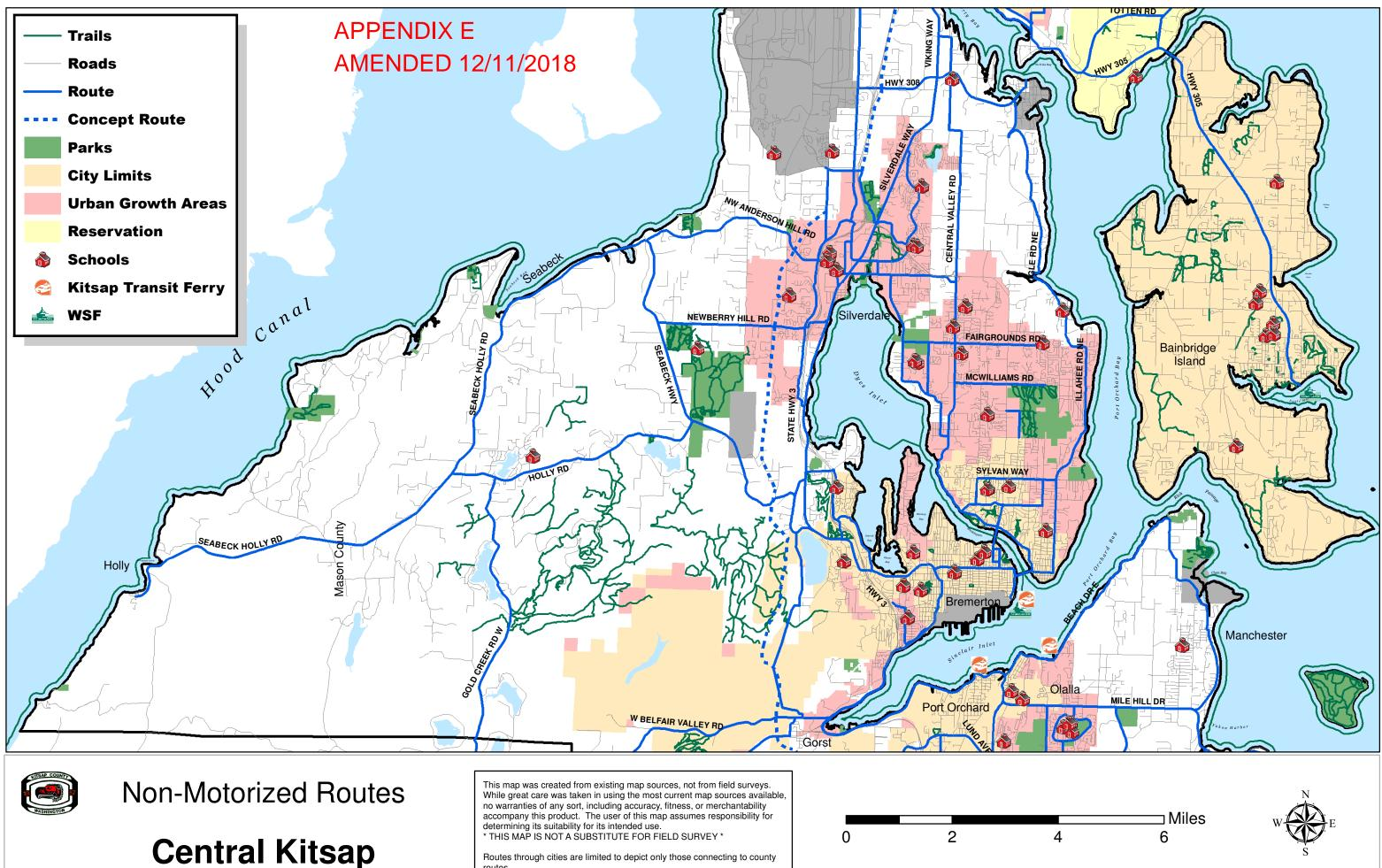
Non-Motorized Routes

North Kitsap

This map was created from existing map sources, not from field surveys. While great care was taken in using the most current map sources available, no warranties of any sort, including accuracy, fitness, or merchantability accompany this product. The user of this map assumes responsibility for determining its suitability for its intended use. * THIS MAP IS NOT A SUBSTITUTE FOR FIELD SURVEY *

Routes through cities are limited to depict only those connecting to county routes.



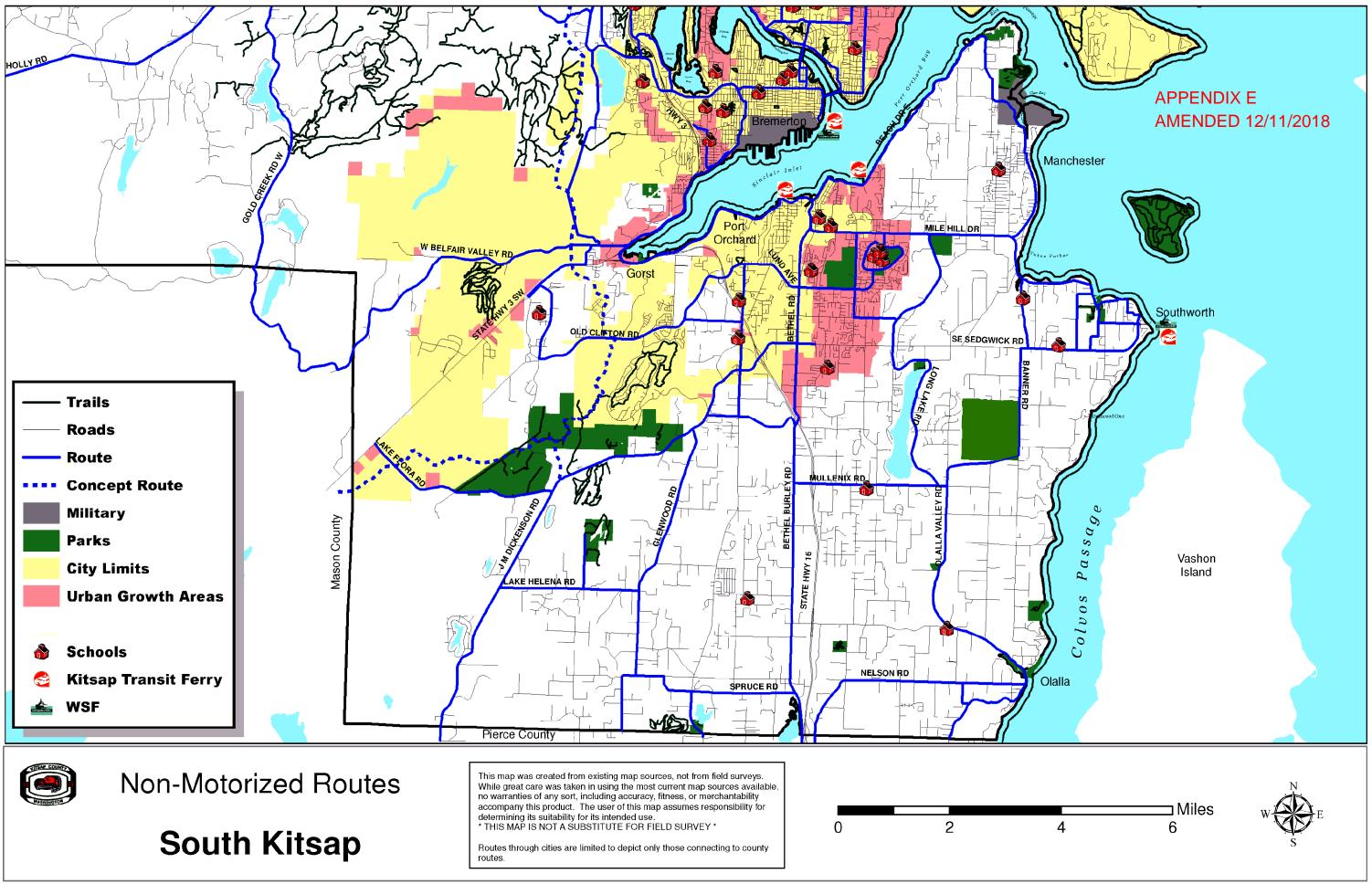


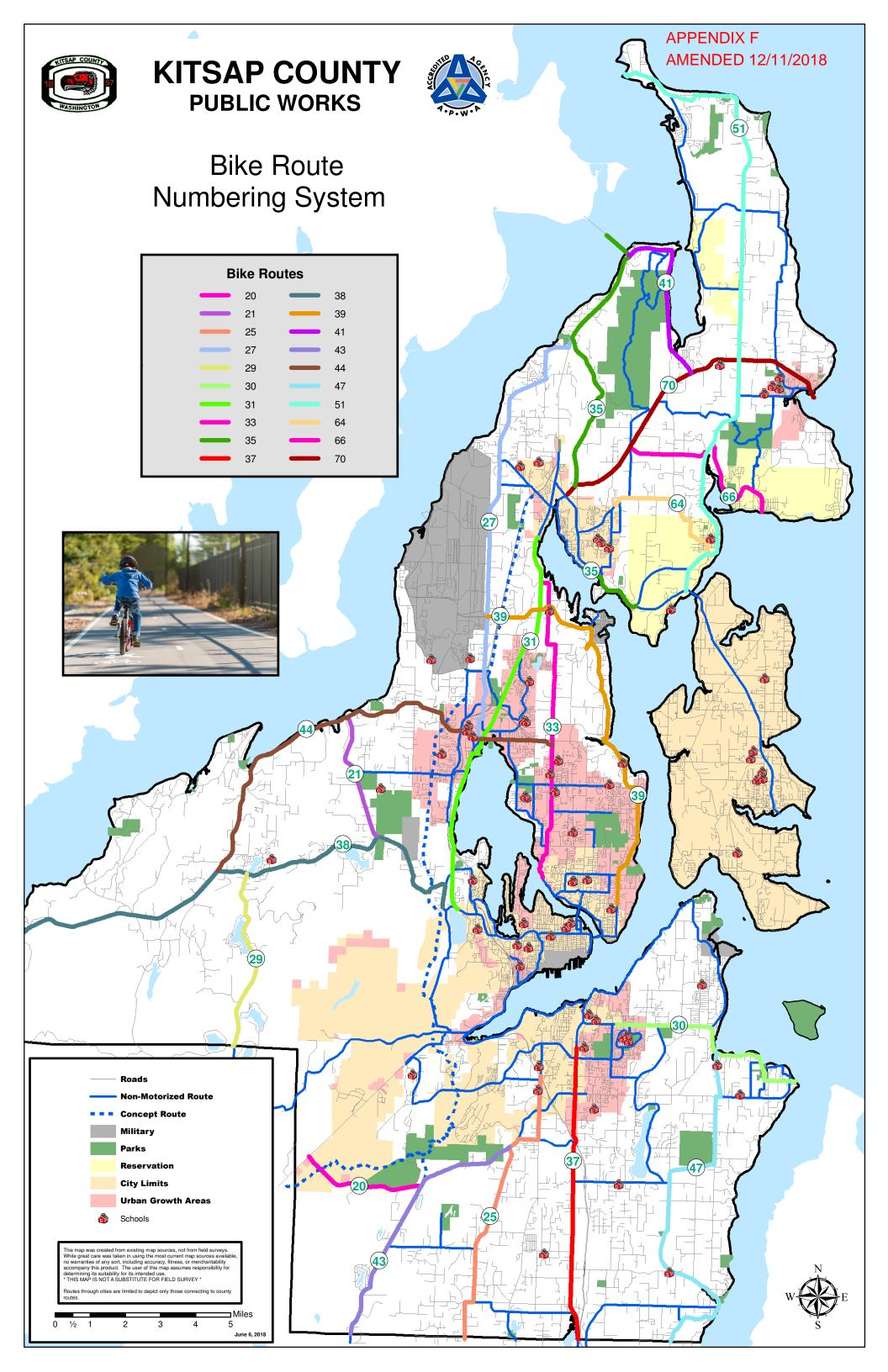


Central Kitsap

routes.





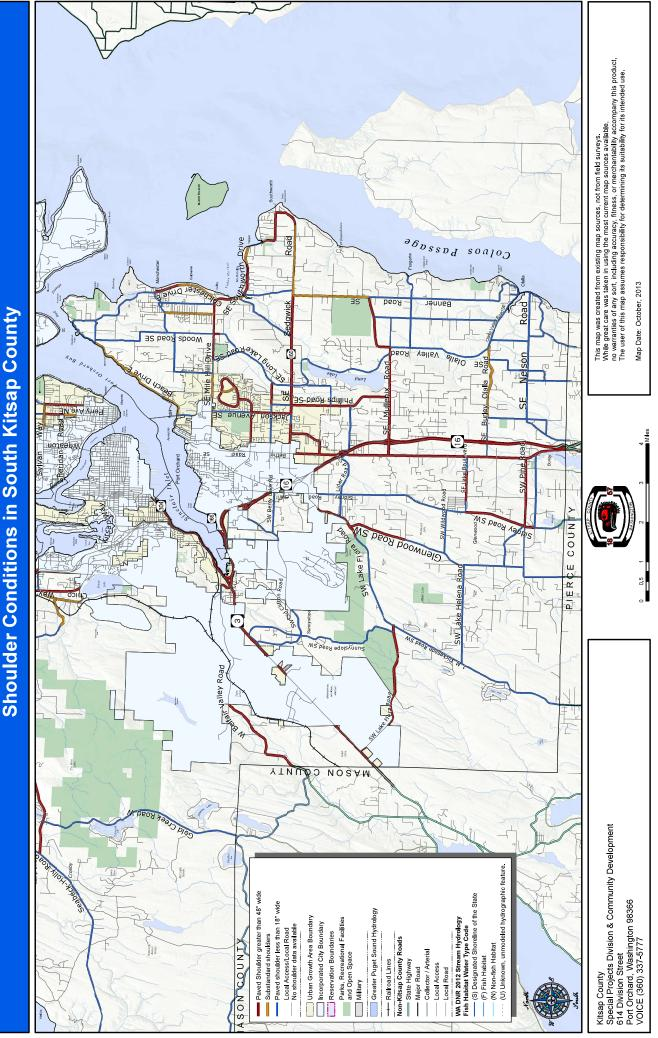


Shoulder Conditions in North Kitsap County

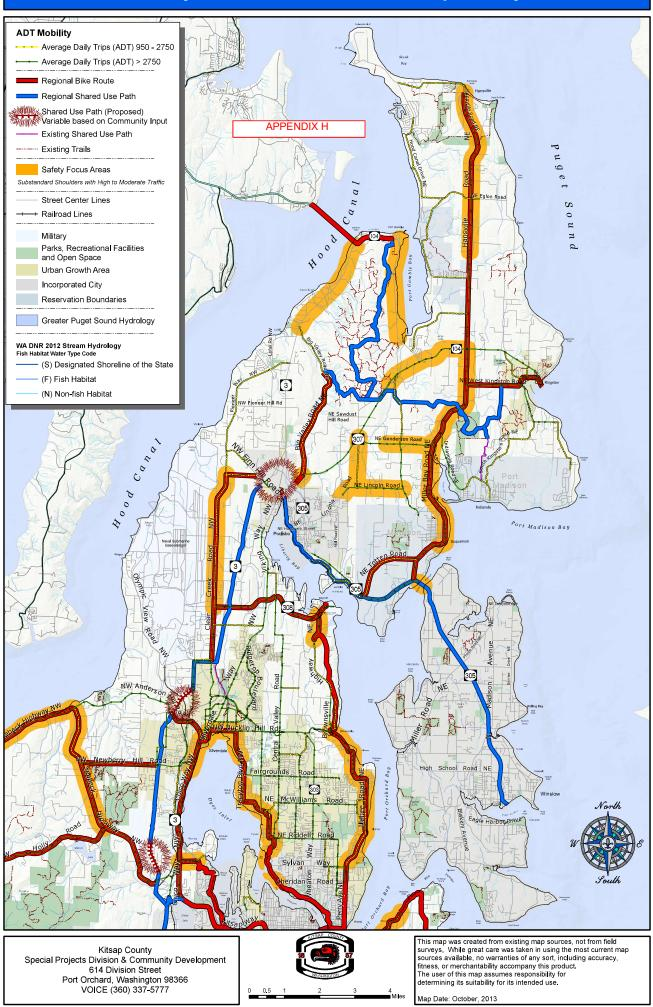


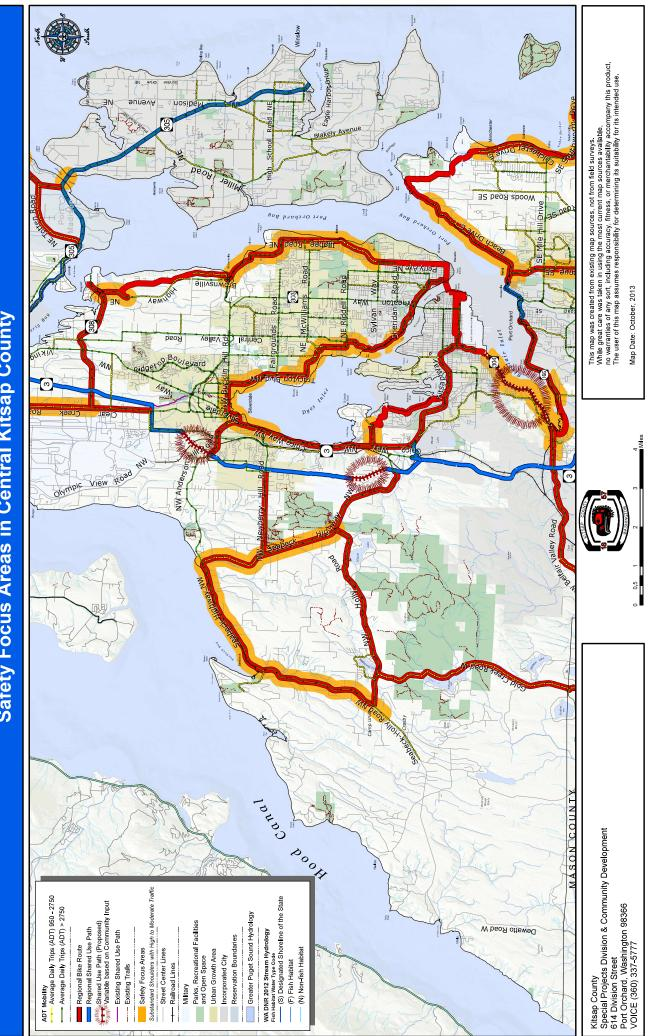


Shoulder Conditions in Central Kitsap County



Safety Focus Areas in North Kitsap County





Safety Focus Areas in Central Kitsap County

