

# **Executive Summary**

**Department:** Community Development

**Issue Title:** Shoreline Master Program Periodic Review Update

Meeting Date: April 19, 2021

Time Required: 30 minutes

**Attendees:** Jeff Rimack, Angie Silva, Dave Ward, Kirvie Mesebeluu-Yobech

### Action Requested at This Meeting:

None. For briefing and discussion.

# **Background**

The Department of Community Development is undertaking a periodic review of the County's Shoreline Master Program, as required by the Washington State Shoreline Management Act, RCW 90.58.080(4). The Shoreline Management Act requires Kitsap County's Shoreline Master Program be reviewed, and revised if needed, once every eight years. The periodic review ensures the Shoreline Master Program remains current with changes in state laws and rules and remains internally consistent with County plans and regulations. This periodic review also provides an opportunity to propose clarifications and process improvements consistent with the Shoreline Management Act.

#### Where we are

Phase 3: Review and Analysis (February – April 2021)

Proposed amendments to the Shoreline Master Program and associated revisions to development codes were available for formal public consideration per Kitsap County Code (KCC) 21.08.100 (review by planning commission). Kitsap County and the Washington State Department of Ecology accepted comments on the periodic review of the Shoreline Master Program under RCW 90.58.080(4). Kitsap County opted for a joint review, public hearing and comment period with the state Department of Ecology per WAC 173-26-104 and WAC 173-26-110. A joint Kitsap County Planning Commission and Department of Ecology public hearing was held on March 2, 2021. The public comment period closed on March 3, 2021 at 5:00 P.M.

The Department received and recorded 20 comments since the opening of the public comment period on February 2<sup>nd</sup>. Four public testimonies were recorded during the joint public hearing on March 2<sup>nd</sup>.

# State Environmental Policy Act (SEPA) Determination

A Determination of Nonsignificance was issued per WAC 197-11-340(2) on February 18. The SEPA comment and appeal period ended on March 4. The Department received one SEPA comment letter from the Suquamish Tribe. The Suquamish Tribe also submitted the same letter as its comments on the proposed amendments and are addressed by the Department as part of the comment matrix. The SEPA Determination is attached in the updated Staff Report (Attachment 1).

# <u>Planning Commission Deliberations and Recommendation</u>

The Planning Commission met on March 16 and April 6 to deliberate on the proposed amendments and consider public comments received.

Due to tight turnaround timeframes as well as the complexity to fully vet public comments received, including time for legal counsel review, the Department transmitted responses and recommendations in phases over the March 16 and April 6 Planning Commission deliberations. A complete and final response and recommendations are noted in <a href="Comment Matrix Part 3">Comment Matrix Part 3</a>. It is anticipated the Planning Commission will review and approve their Findings of Fact and Recommendations at their April 20th meeting.

### Submittal to Ecology for Initial Determination

The Department submitted draft amendments and other supporting documentation to Department of Ecology on April 9 for their initial determination and comments. The SMP documents transmitted to Ecology include a Comment Response Matrix; proposed draft amendments to Kitsap County Code Titles 15, 19, 21, and 22; draft No Net Loss Addendum; and the Consistency Analysis Report completed in November 2020. Ecology has 30-days to review proposed amendments and provide initial determination for consistency with the Shoreline Management Act and related rules. After receiving initial determination and comments from Ecology, the Department will update proposed draft amendments as necessary and prepare final ordinance for the Board of County Commissioner's public and agency comment and consideration.

#### **Next steps**

Phase 4: Adoption (May – June 2021)

The Board of County Commissioners will hold a public hearing and provide an opportunity for additional public and agency comment in May 2021. Following the close of the Board of County Commissioner's testimony period, they will deliberate and render a final local decision by the June 30, 2021 deadline (see below tentative schedule).

Once Commissioners take final local action via ordinance, the Department will submit Shoreline Master Program amendments to Ecology for final approval and action per WAC 173-26-120. Ecology will review the amendments for consistency with state laws and rules. Ecology may either approve the program as adopted locally, may recommend changes or deny based upon consistency with RCW 90.58.

# **Upcoming meetings and important dates**

- **April 15** Monthly SMP project update
- April 19 Board of County Commissioners update
- April 20 Planning Commission SMP Findings of Fact
- May 5 Board of County Commissioners work study
- May 24 Board of County Commissioners Public Hearing
- June 9 Board of County Commissioners deliberation
- June 28 Board of County Commissioner decision

### **Attachment:**

- 1. Staff Report (3/26/2021)
- 2. Proposed Amendments Subject to the Planning Commission's Joint Public Hearing
  - a. DRAFT Shoreline Master Program (KCC Title 22) and SMP Appendix F
  - b. <u>DRAFT Critical Areas Ordinance</u> (KCC Chapter 19.200)
  - c. <u>DRAFT Land Use and Development Procedures</u> (KCC Chapter 21.04)
  - d. DRAFT Flood Hazard Areas (KCC Title 15)
- 3. Comment Response Matrix (Transmitted to Ecology 4/9/2021)
- 4. Written Comments and Verbal Testimonies Received between February 2 to March 3, 2021 (numbered 1 20)
- 5. Draft No Net Loss Addendum

# Public Comment Matrix Submittal to the Department of Ecology for Initial Determination of SMP Consistency

# **Introduction to the Planning Commission Public Comment Matrix:**

The Public Comment Matrix includes all public comments received during the joint Kitsap County Planning Commission and Washington State Department of Ecology comment period and public hearing. The comments are binned into topic areas shown in bold text under column 3- Summary of Concern. Column one includes the Issue Reference Number. Column two includes the Comment Reference Number(s) which correspond with specific comment letters received and recorded during the public comment period. The full comment letters are numbered 1 – 20 and attached to this matrix for reference. The Summary of Concern column includes a summary of the public comment. The Department Response column indicates whether a public revision to the proposed code amendment is recommended, based on the comment and includes the reason for the recommendation.

		ission Public Comment Matrix: RESPONSE	
Issue Ref. No.	Comment Reference Number(s) (PC)	Summary of Concern (See comment matrix below for detailed comments)	Department Response
1	3	View Blockage - (KCC 22.400.135) View Blockage: D.1 Any appeal process should NOT be solely Administrative. It should be a type 3.	Change not recommended: The proposed amendment creates an alternative pathway for an applicant to file for a "conditional waiver" from strict application of the section. Granting a conditional waiver is a Type II administrative decision. All land use appeals are a Type III decision, and subject to a Hearing Examiner, quasi-judicial decision, under KCC 21.04.290.
2	1, 5, 14, 17	View Blockage a. Add requirement to KCC 22.400.135 "New plantings within	a. Change not recommended:  Vegetation in general is not considered view blockage

15 feet of side yard boundary of the Buffer and Shoreline Setback zone described in this section above shall not be greater than 6 ft at maturity" and vegetation along the shoreline is vitally important for ecological function.

 b. (KCC 22.150.485) Request for accessory buildings to have a defined height so they cannot block views. b. Change not recommended:

Kitsap County Code 22.400.120(D)(1)(e)(ii) limits the height of water-orientated storage structures (i.e. boat houses or boat storage facilities) to 14 feet above grade and comply with view blockage provisions of the Shoreline Master Program. All other structures within the shoreline jurisdiction have a height limit of 35 feet per KCC 22.400.140(A) Development Standards. The proposed language in KCC 22.400.135(B)(1) further states that accessory structures may not substantially obstruct the view of adjacent principal buildings.

 Change wording in View Blockage (KCC 22.400.135) to allow for future remodeling or reconstruction.

# c. Change recommended:

The Kitsap County Code 22.400.135(A) preamble describes view blockage. Clarifying language proposed to be added to cross-reference KCC 22.400.100(B) enabling future remodeling or reconstruction of those lawfully constructed existing structures and uses. Increased nonconformances as it relates to the current SMP will not be permitted.

# **Proposed language:**

"In order to protect water views, all principal buildings and all additions to a principal building, shall be so located as to maintain the minimum shoreline structure setback line. All such buildings must also

		d. (KCC 22.400.135) Why change? The existing SMP is not ambiguous regarding use of structures in view blockage calculation, including ADUs and boathouses. The line should be set by the largest structure.  View Blockage	principal buildings on adjoining and neighboring property or properties. Reconstruction of existing principal buildings is allowed per Section  22.400.100(B). The shoreline structure setback line for the purpose of this subsection is based on the location of the principal building(s) at the time of a permit for a new principal building, and shall be determined as follows:"  d. Change not recommended:  The Department proposed the language clarification in order to apply development standards consistently and streamline Permit Center customer inquiries. The proposed language is consistent with the Director's Interpretation – Shoreline View Blockage, Adjacent and Accessory Structure published on December 27, 2018: <a href="https://www.kitsapgov.com/dcd/CodeInterpretations/T21%20-%20DI%20Shoreline%20View%20Blockage%20Adjacent%20Accessory%20Structure.pdf">https://www.kitsapgov.com/dcd/CodeInterpretations/T21%20-%20DI%20Shoreline%20View%20Blockage%20Adjacent%20Accessory%20Structure.pdf</a> Change not recommended:
3	8	(KCC 22.400.135 (A)(3)) WDFW does not support the use of stringline setbacks if the setbacks would increase the need for future bank protection at the site.	Kitsap County Code 22.600.170(B)(3) includes the requirement that new and remodeled residential development and new subdivisions not be designed or located such that stabilization structures would be needed to protect such structures and uses.

4	8	Light Penetration  - (KCC 22.400.120(D)(1)(c))  Proposed language specifies grating with 40% light penetration on stair landings. WDFW suggests making this 60% light penetration, which would be consistent with the state Hydraulic Code requirements for overwater structures.	Change recommended: Proposed language: "Stair landings in the vegetation conservation buffer or below OHWM must comply with the provisions of WAC 220-660-380 in saltwater areas or WAC 220-660-140 in freshwater areas."
5	8	Trams - (KCC 22.400.120(D)(d)) WDFW recommends that Kitsap County require tram landings to be landward of the ordinary high water mark	Change not recommended: While the County agrees that tram landings should be located landward of the ordinary high water mark, their location shall only be limited in geologically hazardous areas which are not always conducive to a safe upland position. Trams provide shoreline access, particularly in geologically hazardous areas (steep slopes) and require geotechnical reports and documentation of No Net Loss to shoreline ecological functions, prepared by a qualified professional. Tram projects and their landings are subject to Hydraulic Project Approval from Washington Department of Fish and Wildlife. Trams are prohibited in aquatic and natural shoreline environment designations.
6	11	No Net Loss - (KCC 22.600) Require specific language of no net loss of ecological functions for specific uses and modifications	Change not recommended: The requirement to achieve no net loss of ecological functions (NNL) is required throughout the SMP, including application to all development under KCC 22.400.115, Mitigation, subsection A.2, which requires that mitigation sequencing achieve NNL of ecological functions. Furthermore, the requirement to document NNL is listed specifically in most use and modification regulations in KCC 22.600. Reference to No Net Loss

			requirements is also included in many policies, specifically Policies SH-8 for critical areas in the shoreline jurisdiction and SH-20 for shoreline use and development activities.
7	11, 12	Mitigation Options  - (KCC 22.500.100(C)(3)(c) and KCC 22.600.175(C)(11)(b)(i)) Recommend a strong mitigation funding system, where new purchasers of shorelines properties pay into a mitigation account used to purchase or restore shorelines  - Consider use of a mitigation banking system for shoreline improvements so voluntary shoreline enhancement is incentivized	Change not recommended: The County currently requires mitigation sequencing per KCC 22.400.110 (mitigation sequencing options and compliance) but currently does not have a shoreline property mitigation bank. The County may undertake discussion of mitigation funding options in the future, the creation of a mitigation funding system, including a shoreline property mitigation bank. The creation of a mitigation bank is outside the scope of the periodic update. The County appreciates this suggestion for future consideration.
8	2, 3, 6, 7, 11, 16	Climate Change  Removing hearing examiner review will result in buffer reductions with adverse effects (Table 21.04)  (KCC 22.300.125) Include requirements for climate change affects such as sea level rise and storm surge  (KCC 22.400.105 & KCC 22.400.150) require avoidance of effects of climate change  (KCC 22.700.130) Require	Change not recommended: The Shoreline Management Act and Ecology Guidelines currently contain no requirements for SMPs to address climate change or sea level rise. The Guidelines do encourage jurisdictions to consult Ecology guidance for new information on emerging topics such as sea level rise WAC 173-26-090(1).  In June 2020, Kitsap County completed a Climate Resiliency Assessment, which documents and evaluates risk from a variety of climate change and sea-level rise impacts based on magnitude, confidence, and timing. The assessment is available at: <a href="https://www.kitsapgov.com/dcd/Pages/Climate Change">https://www.kitsapgov.com/dcd/Pages/Climate Change</a>

		cumulative climate change effects analysis  Limit new development due to the exacerbating effects on climate change  Limit development to allow landward migration of vegetation and wetlands in response to rising sea level  Change floodplain regulations to account for 2100 sea level  Prohibit redevelopment in same footprint when damage is due to rising seas  (KCC 22.400.150) recommend a moratorium on building construction within 1 meter vertical height above OHWM on the FEMA coastal flooding and marine tsunami zones.  Address climate change in SMP, provide a timeline for sea level rise adaptation, and describe how addressed in the future	Resiliency KC.aspx Impacts evaluated include public health, economic impacts, culture and recreation, coastal flooding and infrastructure, land use, geologic and natural hazards, habitat and fire. That assessment is intended to inform a more wholistic community-based approach, rather than a piecemeal approach, to addressing climate resiliency, possibly guided by recent action in the legislature to include climate planning as a Comprehensive Plan element.
9	6	<ul> <li>Tribal Lands &amp; Tribal Treaty Rights</li> <li>Concern over threats to physical access to the shoreline to practice social and cultural Tribal Treaty Rights</li> </ul>	Change recommended: Kitsap County fully recognizes the Point No Point Treaty and sovereign nations' treaty rights. Additionally, public access to shorelines is encouraged by the Shoreline Management Act whenever feasible and within County

			regulations while protecting ecological functions of the shoreline.  Prior to shoreline use and development, there are specific permit processes to inform tribes prior to a local decision. In many cases, whether that be an Administrative CUP, a Shoreline CUP or a Type II or Type II Variance, after a local decision, the Department of Ecology must approve the local action as well.  Proposed language:  22.100.110 Purpose and intent.  The Kitsap County Comprehensive Plan explains that Kitsap County's shorelines provide valuable habitat for fish and wildlife, economic diversity, and recreational opportunities used by all residents, without exclusionef all ages. Kitsap County fully recognizes the Point No Point Treaty and the usual and accustomed tribal areas. Shorelines also play an important role in enhancing the quality of life for our county's citizens. Therefore, the purpose of the master program is to guide the future development of the shorelines in Kitsap County in a manner consistent with the Shoreline Management Act of 1971, hereinafter the "Act." The Act and this program comprise the basic state and county law regulating use of shorelines in the county.
10	3, 15	Letter of Exemption - (KCC 22.500.100(C)(2) the requirement to have shoreline exemptions undergo shoreline review will add time and expense - requirement that the County	Change not recommended: The proposed amendment is a clarification to specifically describe the process the County currently takes to document review and approve shoreline exemptions. A Shoreline Exemption is an exemption from a Shoreline Substantial Development Permit as guided by RCW

		prepare a 'Letter of Exemption' for any action not undergoing formal review under the SMP	90.58.030 and by WAC 173-27-040. These authorized exemptions must still comply with requirements under the Shoreline Master Program and Shoreline Management Act.
	5, 14, 15, 17	Study requirements and added cost to landowner concerns a. (KCC 22.400.120(D)(1)(a) Adding stormwater requirements for trails is costly; retain original language	a. Change recommended. Stormwater requirements will apply anyway when triggered, the change was to merely note that possibility.
			Proposed language: "Trails may be permitted but shall be limited to five feet in width, except where demonstrated necessary for a water-dependent use.  Trails shall comply with requirements of Title 12  (Storm Water Drainage) if applicable."
11		b. (KCC 22.400.120(D)(1)(b) Adding no net loss requirements is costly; retain original language	b. Change not recommended. Current code unintentionally provides a loophole for oversized decks and viewing platforms that does not protect ecological functions. The County's recommended amendment closes this loophole and is consistent with other allowed dimensional standards.
		c. (KCC 22.400.125) request not to require SDAP	c. Change not recommended.  This is an existing requirement of KCC Title 12 Storm Water Drainage and is not within the scope of the Shoreline Master Program periodic review amendments.

		Shoreline Stabilization  a. Add a statement that recognizes that all shoreline stabilization measures come with the requirement for appropriate maintenance	a. Change not recommended.  The County agrees with the comment, shoreline stabilization may need maintenance following installation. However, an unmaintained structure on a property is subject to Kitsap County Code Chapter 9.56 Public Nuisances. Maintenance of property and structures is the responsibility of individual property owners and encouraged under KCC Title 9 Health, Welfare and Sanitation, specifically KCC 9.56.020(10).
12	3, 7	b. Request a critical area study to determine buffers for geologic hazard areas	b. Change not recommended.  Kitsap County Code 22.700.120 requires that whenever a development is proposed in a geologically hazardous area where required in this program, or when the department determines that additional soils and slope analysis is appropriate on a particular site, the applicant is required to submit a geotechnical or geological report that evaluates the surface and subsurface soil conditions on the site.  Furthermore, KCC 22.700.120(D)(5) describes geological report submittal standards to include conceptual siting's of structures and general recommendations, which include methods and practices that avoid and/or reduce slope and shore impacts. KCC 22.700.120 also contains required elements of a geotechnical report and geological report.
13	8	Hybrid Shoreline Stabilization	

# a. (KCC 22.150.570) Additional clarification is needed to help differentiate between "soft" and "hybrid" bank protection

# a. Change recommended.

The Department agrees with this comment, a clear differentiation between soft and hybrid bank protection definitions is valuable for applicants during the design process and project feasibility. One of the benefits of using the term "hybrid" is it promotes soft shoreline stabilization by allowing design flexibility for properties with adjoining hard stabilization or significant erosion risks. The County disagrees with the commenter's suggestion to limit use of hard elements only for the anchoring of large wood. However, the County does agree that some length limitation is warranted for the use of hard measures.

# **Proposed language:**

22.150.570 Shoreline Stabilization

"Actions taken to address erosion impacts to property and dwellings, businesses, or structures caused by natural processes, such as current, flood, tides, wind or wave action.

These actions include structural and nonstructural methods. Nonstructural methods, for example, include approaches such as building setbacks, structure relocation, groundwater management, and land use planning. Structural methods can be "hard" or "soft." "Hard" structural stabilization measures refer to those with solid, hard surfaces, such as concrete bulkheads, while "soft" structural measures rely on less rigid materials, such as bioengineering vegetation measures or beach enhancement.

"Hybrid" structures are a composite of both soft and

 Suggest adding clarification such as "Beach nourishment used for compensatory mitigation does not reclassify a project as a hybrid

structure."

hard elements and techniques along the length of the armoring. If any portion of a proposed development contains a measure or measures related to those listed in Section 22.150.570(B), except hard measures necessary to protect the connection to existing hard stabilization on adjoining properties and measures no more than 15 percent of the shoreline length proposed for development, the whole development must be considered a 'hybrid'.

Generally, the harder the construction measure, the greater the impact on shoreline processes including sediment transport, geomorphology, and biological functions.

There are a range of measures for shoreline stabilization varying from soft to hard that include, but are not limited to:

A. Soft. 1. Vegetation enhancement; 2. Beach enhancement; 3. Bioengineering measures; 4. Anchored logs and stumps; and 5. Gravel placement/beach nourishment. B. Hard. 1. Rock revetments; 2. Gabions; 3. Groins; 4. Bulkheads; 5. Seawalls; and 6. Pile Walls"

# b. Change recommended.

The Department agrees with this comment. Beach nourishment used for compensatory mitigation does not reclassify a project as a hybrid structure.

**Proposed language** [third paragraph of 22.150.570 quoted in full above]: Beach nourishment used for compensatory mitigation does not reclassify a project as a hybrid structure.

	1		
		Environmental Toxins  a. (KCC 22.150.321, KCC 22.200.100) concern about effluent discharging from and proliferation of floating homes in Manchester	a. Comment noted. Puget Sound is a 'No Discharge Zone' under federal and state regulations. Vessel sewage must be managed in accordance with WAC 173-228. In addition, Kitsap County Code 22.600.160 states that mooring buoys and/or anchors shall not be used for moorage of live-aboard vessels. Other extended moorage or anchoring shall only be allowed in waters of the state when permission is obtained from the state and impacts to navigation and public access are mitigated.
14	4, 7, 11	b. (KCC 22.400.115C.2) Request for updated riparian buffers to prevent toxins from entering fish habitat	b. Comment noted. Kitsap County recognizes the site potential tree height recommendations in the Department of Fish and Wildlife Riparian Ecosystem Management Recommendations (Volume 2). Further evaluation of riparian buffers will be considered during the critical areas ordinance (CAO) comprehensive update due in 2025. The scope of this Shoreline Master Program Periodic Review does not cover an evaluation of riparian buffers.
		c. (22.600.185) Mitigation is needed to address excessive nutrients from sewage treatment plants	c. Comment noted.  Wastewater treatment plants have separate permit requirements under the state's Department of Health and Department of Ecology. Any sewage discharge or associated mitigation are administered by appropriate state agencies through their permitting requirements and associated RCWs; not enforced at the local level.
15	3	Internal County Monitoring	Change not recommended.

		Request for program consistency monitoring (i.e. shoreline permit consistency between permit authors) and permit enforcement and monitoring to ensure no net loss.	Kitsap County Code 22.500.105(K) states that the County will track all shoreline permits and exemption permits to evaluate whether the Shoreline Master Program is achieving no net loss of ecological functions. the County is to conduct system-wide monitoring of shoreline conditions and development activity that occur in shoreline jurisdiction outside of critical areas and their buffers to the degree practical. Activities tracked using the County's permit system include development, conservation, restoration and mitigation. Project monitoring is also required for individual restoration and mitigation projects consistent with the critical areas' regulations (KCC 22.400.115).  Additionally, the Department is currently developing, with assistance of a National Estuary Program grant, a sustainable program to monitor projects after completion to ensure mitigation efforts maintain no loss of ecological function. This project will conclude in 2022. Long term, the County will use data and information from the permit system and monitoring reports to ensure the code is working effectively and applied consistently.  A No Net Loss Addendum to the Cumulative Impacts Analysis of Kitsap County's Shoreline Master Program completed in January 2013 is being developed to
			address new development standards and provisions for this SMP periodic review update.
16	7, 8, 9	Critical Areas  a. Request a critical area study to determine buffers for geologic hazard areas	Change not recommended     The County already requires a special report to determine buffers when slope hazard indicators are

b. (22.500.105(C)(11)(e)) Require the delineation of critical areas within 200 feet of the project to ensure the project won't impact buffers.

present per KCC 22.400.115(A) which references the Critical Areas Ordinance and Appendix E: KCC 19.400.415 (upon adoption, the new CAO provision referenced will be KCC 19.400.435).

# b. Change not recommended

KCC 22.500.105(C) outlines the minimum requirements for application submittal for a Shoreline Substantial Development Permit (SSDP), Shoreline Conditional Use Permit and Shoreline Variance requests. These minimum requirements also include the submittal of a SEPA checklist and special reports, if required. Both require the applicant to identify any environmental constraints on the property and within its vicinity. The current code does not preclude the need for special reports as noted in KCC 22.700 such as a wetland delineation and the minimum requirements contained within it. To require an actual wetland delineation if there are no mapped critical areas present or noted with field verification within 200 feet of the proposal is a costly burden to applicants. Additionally, prior to determination of application completeness and permit intake review, the Department will review the proposed application submittal with the applicant to ensure all necessary reports are uploaded prior to determination of application completeness.

 c. (19.200.210(C)) The section on exemptions for small isolated wetlands is not consistent with most recent Ecology guidance.
 WDFW recommends updating this section to meet "no net loss"

# c. Change recommended

After review of Ecology's 2016 Best Available Science on exempt wetlands and associated buffer quidance

(https://apps.ecology.wa.gov/publications/documents/

requirements.	1606001.pdf) the Department proposes revisions to KCC 19.200.210(C) to ensure it meets 1) the intent of the periodic review of the SMP update of no net loss for lands within the SMP jurisdiction, 2) meets the intent of the Growth Management Act of use of best available science for Critical Areas Ordinances and 3) ensures internal consistency and predictability for applicants and reviewers by using one standard for exempt wetlands, whether it be it in the SMP or CAO jurisdiction.
	Proposed language:  C. Exemptions for Small Wetlands. Category III wetlands that are less than one thousand two thousand five hundred square feet and Category IV wetlands that are less than four thousand seven thousand five hundred square feet that do not contain federally listed species or their critical habitat are exempt from the buffer provisions in this chapter when the following are met:
	They are isolated wetlands and not part of a wetland mosaic;
	2.They are not associated with riparian areas or their buffers;
	23. They are not associated with shorelines of the state or their associated buffers;
	34. They do not contain a Class I fish and wildlife habitat conservation area, identified by the Washington Department of Fish and Wildlife;

d. (19.200) Washington State
Department of Ecology reviewed
for consistency with their published
guidance and recommends several
amendments to the wetland
section, including exemptions for
small wetlands, buffer reduction
limits, and reference to mitigation
standards.

- 5. They do not contain federally listed species or their critical habitat; and
- <u>46</u>. The <u>A</u> wetland report <u>is prepared that</u> identifies the specific wetland function affected or at risk and <u>the provides</u> proposed mitigation to replace the <u>affected or lost</u> wetland function, on a per function basis.

# d. Change recommended

See response to 16.c on exempt wetlands.

With regard to the suggested deletions in KCC 19.200.220(B)(1) and (2), these provisions act to limit to the ability to modify the standard buffer widths and deleting would potentially allow greater reductions Further, buffer reductions (through averaging or administrative reductions) are only allowed "where the applicant can demonstrate that such averaging can clearly provide as great or greater functions and values as would be provided under the standard buffer." This satisfies the SMA's no net loss requirements. We are open to considering a more streamlined or simplified approach as is suggested by WDOE, for this and other wordsmithing changes, but so long as the existing CAO language will satisfy the SMA's requirements for no net loss such is not within the proposed scope of changes for this SMP periodic review update.

With regard to inserting references to KCC 19.200.230(D) to allow applicants to utilize provisions

contained in the KCC 19.200.230, the Department agrees, and proposed language is suggested below: **Proposed language:** KCC 19.200.220(B)(2) The department may administratively reduce the buffer pursuant to the variance criteria listed in Section 19.100.135. Applicants may propose to utilize provisions contained in KCC 19.200.230. KCC 19.200.220(B)(2)(c)(v) Applicants may propose to utilize provisions contained in KCC 19.200.230. KCC 19.200.220(B)(3) Variance. In cases where proposed development cannot meet the administrative buffer reduction criteria described in this section, a variance shall be required as described in Section 19.100.135. Applicants may propose to utilize provisions contained in KCC 19.200.230. KCC 19.200.225(C)(4) Mitigation shall be performed in accordance with specific project mitigation plan requirements. Applicants may propose to utilize provisions contained in KCC 19.200.230. With regard to inserting new language into KCC 19.200.225(G)(5) to address drilling in utility corridors, the Department has reviewed Ecology's 2016 Best Available Science on activities in wetlands and associated buffers (https://apps.ecology.wa.gov/publications/documents/ 1606001.pdf), and proposes the following addition to

			KCC 19.200.225(G)(5) to ensure it meets 1) the intent of the periodic review of the SMP update of no net loss for lands within the SMP jurisdiction, 2) meets the intent of the Growth Management Act of use of best available science for Critical Areas Ordinances and 3) ensures internal consistency and predictability for applicants and reviewers by using consistent standards for utility corridors in wetlands and their buffers.
			Proposed language: KCC 19.200.225(G)(5)(d) Drilling for new utility corridors shall have entrance/exit portals located completely outside of the wetland buffer boundary, and drilling shall not interrupt the ground water connection to the wetland or percolation of surface water down through the soil column. Specific studies by a hydrologist are necessary to determine whether the ground water connection to the wetland or percolation of surface water down through the soil column would be disturbed.
17	10	Site Specific Concerns - Concern regarding unstable slope near home and future planned upland development impacts	Change not recommended: Site specific considerations related to existing and future development are reviewed at the time of a development application.
18	3, 11	Federal and Tribal Land Exclusions - request that Tribal Trust Land not have an exemption in KCC 22.100.120(d) - (KCC 22.100.120(B)) – Military	Change not recommended: Exclusions of federal and tribal lands are not discretionary as these are explicitly stated in WAC 173.27.060. The Department of Ecology Periodic Review Checklist Guidance states, "Ecology amended a permit

		bases and national parks should meet the requirements of the SMP	rule that addressed lands within federal boundaries to clarify that areas and uses in those areas that are under exclusive federal jurisdiction as established through federal or state statutes are not subject to the jurisdiction of the SMA. For example, exclusive jurisdiction ceded to the United States in Mount Rainier National Park (RCW 37.08.200), Olympic National Park (RCW 37.08.210), and for acquisition of land for permanent military installations (RCW 37.08.180)."
			The County prefers to provide these statements in KCC 22.100.120 for consistency with state law. KCC 22.100.120(B) describe that direct federal agency activities affecting the uses or resources subject to the Act must be consistent to the maximum extent practicable with the enforceable provisions of the Act and with this master program as required by WAC 173-27-060.  There are no National Parks or National Forests in Kitsap County.
19	3, 11	Should vs Shall  Throughout many of the management policies, refrain from using the term "should" and replace with "shall" or rephrase to remove apparent ambiguity (e.g. use "prohibited" rather than "discouraged")  (KCC 22.600.145(a)) replace 'may' with 'shall'" Forest practice that	Change not recommended: Policies commonly use the term "should" and it is defined to mean that a particular action is required unless there is a sufficient reason to not take the action. The term "shall" be commonly used in regulation to define when a specific action is required, such as those policies that apply to no net loss. "May" is a permissive term, used to convey an actions acceptability but may not always apply. It is not necessarily interchangeable with "shall."

		includes new or reopened right of ways, grading, culvert installations or stream crossings SHALL (may) be considered development.	
20	11	<ul> <li>Nonconforming Uses and Structures</li> <li>a. (KCC 22.400.100(A)(2) Nonconforming developments should not be allowed to have their nonconformity increase by expanding and modifying their uses, footprints, etc.</li> <li>b. (KCC 22.400.100(B)(1)(a) If structures could not meet the requirements of this program today, then they should be considered non-conforming as they no longer meet the current law.</li> </ul>	Comments noted.  a. and b. Local governments typically develop their own approaches to addressing non-conforming use and development per WAC 173-27-080. In 2014, during the last comprehensive SMP update, non-conforming use and developments were reviewed as part of that process. KCC 22.400100(A)(1) states that lawfully established uses occurring as of the effective date of this program shall be considered conforming to this program, with the exception of existing over-water residences and existing non-water oriented commercial or industrial uses, which shall be considered nonconforming. This is consistent with RCW 90.58.620. Furthermore, this is consistent with WAC 173-27-080, comply with the SMA and SMP, and demonstration of no net loss.
21	15, 18	Lack of available information and public participation  a. Consistency Analysis Report is not readily available	<ul> <li>Comments noted.         <ul> <li>a. Please find the Consistency Analysis Report available online at the following locations:</li></ul></li></ul>

	The Consistency Analysis Report was presented to the Board of County Commissioners on November 25, 2020. The full report was posted on the Shoreline Master Program periodic review webpage under Meeting Date 11/25/2020 Board of County Commissioners briefing.
	On December 1, 2020, the Consistency Analysis Report was presented to the Kitsap Planning Commission. The Consistency Analysis Report is also posted under Meeting Date 12/01/2020 Planning Commission briefing.
	On December 5, 2020, Department staff sent via email the Consistency Analysis Report to partners and interested parties listed including Kitsap Alliance of Property Owners on the Shoreline Master Program periodic review Public Participation Plan.
	Directions to navigate the project website and find project documents and links were provided at monthly project updates, to the Board of County Commissioners, and to the Planning Commission.
b. Concern about lack of availability of SMP appendices mentioned in staff report and confusion surrounding lack of attachments which are also mentioned	b. All attachments to the Staff Report are available on the Kitsap SMP periodic review webpage. Please find Staff report and associated attachments:  https://www.kitsapgov.com/dcd/PEP%20Documents/ SMP Planning%20Commission Staff%20Rerport 2- 10-2021.pdf
c. All non-mandated amendments should be removed as the process	c. Please see response to a. and b. In addition, Staff Report Section 7 'Public Involvement and Outreach'

has lacked involvement by shoreline property owners. Only items #3 and #24 in the "Other Issues for Consideration" section of the Consistency Analysis, should be considered to carry forward contains a list of various outreach activities available to the public, property owners and development community (Page 11 of 14). Note, monthly project update notification are distributed via Kitsap GovDelivery, to sign-up for notifications please visit <a href="https://public.govdelivery.com/accounts/WAKITSAP/subscriber/new?topic id=WAKITSAP">https://public.govdelivery.com/accounts/WAKITSAP/subscriber/new?topic id=WAKITSAP 36&pop=t</a>

Please find monthly project update presentations links below:

- December 2020: <a href="https://www.kitsapgov.com/dcd/Documents/Monthl">https://www.kitsapgov.com/dcd/Documents/Monthl</a>
   v%20Project%20Update%20Dec%2017.pdf
- February 2021: <a href="https://www.kitsapgov.com/dcd/PEP%20Documents/Monthly%20Project%20Update%20February%2">https://www.kitsapgov.com/dcd/PEP%20Documents/Monthly%20Project%20Update%20February%2</a>
   <a href="https://www.kitsapgov.com/dcd/PEP%20Documents/Monthly%20Project%20Update%20February%2">https://www.kitsapgov.com/dcd/PEP%20Documents/Monthly%20Project%20Update%20February%2</a>
   <a href="https://www.kitsapgov.com/dcd/PEP%20Documents/Monthly%20Project%20Update%20February%2">https://www.kitsapgov.com/dcd/PEP%20Documents/Monthly%20Project%20Update%20February%2</a>
   <a href="https://www.kitsapgov.com/dcd/PEP%20Documents/Monthly%20Project%20Update%20February%2">https://www.kitsapgov.com/dcd/PEP%20Documents/Monthly%20Project%20Update%20February%2</a>
   <a href="https://www.kitsapgov.com/dcd/PEP%20Documents/monthly%20Project%20Update%20February%2">https://www.kitsapgov.com/dcd/PEP%20Documents/monthly%20Project%20Update%20February%2</a>
   <a href="https://www.kitsapgov.com/dcd/PEP%20Update%20February%2">https://www.kitsapgov.com/dcd/PEP%20Update%20February%2</a>
   <a href="https://www.kitsapgov.com/dcd/PEP%20Update%20Update%20February%2</a>
   <a href="http

Upcoming monthly project updates:

- March 18, 2021
- April 15, 2021
- May 20, 2021
- June 17, 2021

Discretionary items noted as part of this scope of work was approved by the Board of County Commissioners. These proposed amendments are intended to assist and provide predictability to

			applicants and reviewers in the permitting process, clarify regulation problematic language experienced since the last SMP update, fix errors or omissions, expand upon existing state legislation, and incorporate best practices for improved ecological function within the shoreline jurisdiction.
22	13, 16	Trails  a. (KCC 22.400.120(D)(1)(a)) State Parks is concerned about strict limitations on appropriate materials for trail surfacing especially in the light of the Americans with Disabilities Act (ADA), which should be included in this amendment. More latitude and flexibility to meet ADA standards would be helpful.	a. Change not recommended.  While pervious surface materials such as mulch and organics are required for trails within the vegetation conservation buffer, the last sentence of KCC 22.400.120(D)(1)(a) states: pervious surfaces shall be utilized except where determined infeasible. Other pervious trail surfacing options that meet the intent of the Americans with Disabilities Act include pavers, pervious asphalt, and pervious concrete. The ADA is referenced in KCC 22.600.165(C)(13), which states that public access sites shall be made barrier-free and accessible for physically disable uses where feasible, and in accordance with the Americans with Disabilities Act (ADA).
		b. (KCC 22.400.120(D)(1)(a)) Remove raised boardwalks as pervious surface as an option for trails	b. Change not recommended: Raised boardwalks composed of untreated wood or an equivalent are often desirable in certain shoreline or riparian conditions as a method of protecting native vegetation and managing foot traffic. A boardwalk is also considered a pervious surface because water can flow between the boards and infiltrate. The desire to have vegetation growing under a boardwalk is inconsistent with other trail surfacing materials such

			as mulch and other organic material where there is no such expectation.
		Increase Protection Standards  a. (KCC 22.400.100(B)(1)(d)) Allow only one year for construction after shoreline permit approval instead of two	a. Change Not recommended: Two years is consistent with RCW 90.58.143(2). Reducing the construction completion window to one year is impractical for many reasons including fish construction windows required under state and federal law, which in many cases reduces the construction window to a few weeks. Construction windows are required to protect salmonids, forage fish and groundfish during spawning periods and periods of presence.
23	3, 6, 7, 8, 11	b. (KCC 22.500.110) Under Enforcement and Penalties, add consideration for lost ecological function and cost to replace/mitigate ecological damage	b. Comment Noted: The Department recognizes the authority by the Department of Ecology and WAC 173-27-260 in the findings related to civil penalty in the implementation of the SMA. Additionally, KCC 22.500.110(B)(2) states that the choice of enforcement action and the severity of any penalty should be based on the nature of the violation, the damage or risk to the public or to public resources, and/or the existence or degree of bad faith of the persons subject to the enforcement action. We believe the combination of the WAC and the SMP addresses the comment.
		c. General concerns over water quality and quantity, loss of habitat, proliferation of in-/over-water structures	c. Comment Noted: General goals and policies referenced in KCC Chapter 22.300 address critical areas ecological protection, water quality and quantity, shoreline use and site planning, and cultural resources among

 d. Do not allow expansion of existing structures further waterward within riparian buffers

e. Update riparian buffers to 200-year site potential tree height (SPTH)

others.

# d. Comment Noted:

Proposed language in KCC 22.400.120(C)(2)(c) states that "expansion of development shall not occur further waterward of the existing structure, unless no other feasible option exists due to physical constraints of the property."

# e. Comment Noted:

Kitsap County recognizes the site potential tree height recommendations in the Department of Fish and Wildlife Riparian Ecosystem Management Recommendations (Volume 2). Those management recommendations also state, "under the SMA, the Department of Ecology (Ecology) has a role approving Shoreline Master Program (SMP) updates when they are deemed consistent with all statutory and regulatory requirements. Ecology also has a direct role in implementation of SMPs, including issuing the final decision to approve, deny, or put conditions on locally conditional use permits and variances." As such, the Department relies on Department of Ecology guidance for buffer widths within the shoreline jurisdiction.

Additionally, Kitsap County has opted to adopt numerical buffer standards as part of the administrative application and implementation of Title 19 Critical Areas' Ordinance. In the future update of the CAO due in 2025, the County will consider all best available science at the time of that update.

f. (KCC 19.200.220(A)) WDFW does not oppose the Ecology-supported change in wetland buffers. However, WDFW is concerned about the potential impact on fish habitat.

g. (KCC 22.400.115(C)(1)(b) and
 (2)(b) Do not allow buffer reductions or averaging, nor any construction within habitat buffers.

 h. (KCC 22.400.120) Infill provisions should be removed. Expansions, especially waterward of existing development, should not be allowed.

(KCC 22.500.100 and KCC 22.600.160) Proliferation of docks

#### f. Comment noted.

The County is incorporating latest guidance from Department of Ecology's published in July 2018 (https://apps.ecology.wa.gov/publications/parts/16060 01part1.pdf) regarding Modifications for Habitat Score Ranges for wetlands into KCC Chapter 19.400. KCC Chapter 19.300 outlines that fish and wildlife habitat conservation areas as well as associated development standards. No changes are proposed for KCC Chapter 19.300 in this SMP periodic review update.

# g. and j. Change not recommended.

The SMA in RCW 90.58.020 states that it is the policy of the state to manage the shorelines by planning and fostering all reasonable and appropriate uses. We must be mindful of reasonable use of property area of law and regulations do not result in a taking in violation with Washington State Constitution.

Additionally, WAC 173-27-170 outlines criteria for granting a variance permit. One of those variance criteria notes "is the minimum necessary to afford relief."

# h. Comment Noted:

See response to comment 23.d.

# i. Comment Noted:

Washington State Department of Natural Resources

		j. (KCC 22.500.100(E)(4)(a) and (5)(a) Not being able to build a house on a currently empty lot due to buffer restrictions should not be considered reasons to grant variances.	(RCW 79.105.430) outlines mooring buoy requirements on state aquatic lands. In addition, KCC 22.600.160(C)(7) provides guidelines on use and quantity of mooring buoys and is consistent with RCW 79.105.430.  The proposed draft amendments in Section 22.400.140 bulk and dimension standards, adjust side yard setbacks in order to encourage shared docks and shared uses, with the intent to reduce proliferation of docks and mooring facilities.
24	3, 5, 8	Clarifying Edits a. (KCC 22.400.120(C)(20(c)) state again that this variance is only given if the policies and requirements of the plan are met; the proposed language should also be revised to change the word 'could' to 'should' in the sentence	a. Comment noted.  All variances must meet the requirements of the SMA and SMP when located within the shoreline jurisdiction as outlined in WAC 173-27-170 and restated in KCC 22.500.100(E).
		b. (KCC 22.600.160(C)(3)(b)) revision should say "no less than 20 ft" rather than "spaced 20 ft"	b. Change recommended. Proposed language: "New pilings must be spaced no less than twenty feet apart lengthwise.

	Replacement pilings must be spaced no less than twenty feet apart lengthwise when installed to support a replacement structure. If the new or replaced structure is less than twenty feet in length, pilings may be allowed at the ends of the structure only"
c. (KCC 22.100.125) – use the most up-to-date water typing and mapping from WDFW or the Wild Fish Conservancy and all additional mapping since 2010	Change not recommended.  During application review, the Department currently uses the most up to date Department of Natural Resources watertyping maps as amended with Wild Fish Conservancy data.
d. (KCC 22.400.120(B)(3))  "shorelines of statewide significance" clarification requested to limit this section only to Hood Canal	Change Recommended. Proposed language: KCC 22.400.120(B)(3) "Additional Standards for Applying the Reduced Standard Buffer within the Rural Conservancy and Natural Designations and Shorelines of Statewide Significance. Buffers may be reduced for single-family residences and water-oriented uses in the rural conservancy designation, natural designation, and shorelines of statewide significance for (Hood Canal) only under the following circumstances"
e. (KCC 22.600.160) This section in general is a bit unclear on what portions apply to marine vs freshwaters. Please add clarification	. Change Not Recommended. Unless specified otherwise, this section applies to both marine water and freshwater.
f. (KCC 22.600.160(C)(3) Please clarify whether this is for docks in lakes or just marine shorelines? In	Comment noted. Unless specified otherwise, this section applies to both marine water and freshwater.

lakes, dock pilings are typically smaller and not placed 20 feet apart.  g. (KCC 22.400.120(D)(1)(f)(v)) add "designation" to end of sentence as part of "natural environment."	g. Change Recommended.  Proposed language: "v. Boat houses shall be prohibited in the natural environment designation."
---	---

# Additional Department of Community Development Recommended Corrections to Proposed Code Amendments:

• KCC 22.150.321 Floating homes

From: KCC 22.150.325 Floating homes
To: KCC 22.150.321 Floating homes

KCC 22.150.322 Floodway

From: <u>KCC 22.150.330 Floodway</u>
To: <u>KCC 22.150.322 Floodway</u>

• KCC 22.600.170(A)(3)(d):

From: SDP for <u>subdivisions unless every new lot created by the subdivision is entirely outside the shoreline jurisdiction.</u> Where development of the <u>subdivision</u>, <u>e.g.</u>, <u>grading</u>, <u>road construction</u>, <u>or installation or construction of infrastructure</u>, is within the <u>shoreline jurisdiction and does not meet the SDP exemption criteria</u>, an <u>SDP shall be required</u> for such development.

To: Where a subdivision per KCC Title 16 is within shoreline jurisdiction and does not meet the SDP exemption criteria, an SDP shall be required. If lot creation is entirely outside of shoreline jurisdiction per KCC Chapter 22.200, then no shoreline permit shall be required.

# KCC 22.400.135 View Blockage

From:

All diagrams under the view blockage section including Figure 22.400.135(A)(1), Figure 22.400.135(A)(2)(a), Figure 22.400.135(A)(2)(b), Figure 22.400.135(A)(3), and Figure 22.400.135(A)(4) will be updated to portray clearer lines and descriptions and include a legend. A correction to shoreline structure setback line in Figure 22.400.135(A)(3) is also proposed.

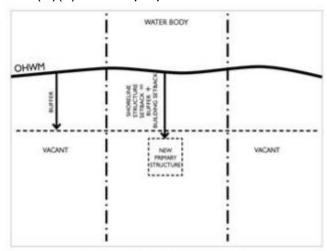


Figure 22.400.135(A)(1)
Buffer and shoreline structure setback with
no adjacent primary structure.

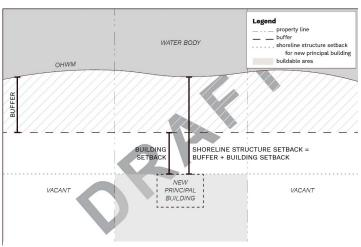


Figure 22.400.135(A)(1)
Buffer and shoreline structure setback with no adjacent primary structure.

To:

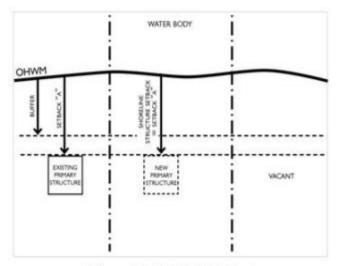


Figure 22.400.135(A)(2)(a)
Buffer and shoreline structure setback with adjacent primary structure landward of buffer on one side.

From:

\_\_\_ property line \_\_ buffer WATER BODY . . . . shoreline structure setback for new principal building buildable area OHWM SHORELINE STRUCTURE SETBACK = SETBACK "A" SETBACK "A" EXISTING NEW PRINCIPAL PRINCIPAL VACANT BUILDING BUILDING

Figure 22.400.135(A)(2)(a)
Buffer and shoreline structure setback with adjacent primary structure landward of buffer on one side.

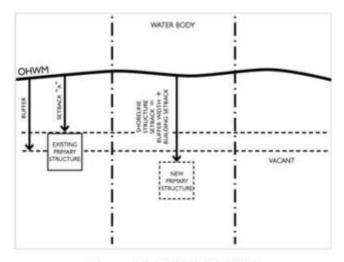


Figure 22.400.135(A)(2)(b)
Buffer and shoreline structure setback with adjacent primary structure within buffer on one side.

From:

WATER BODY

Legend

—— property line
—— buffer
—— shoreline structure setback
for new principal building
buildable area

EXISTING
PRINCIPAL
BUILDING
SETBACK

SETBACK

NEW
PRINCIPAL
BUILDING SETBACK

NEW
PRINCIPAL
BUILDING

Figure 22.400.135(A)(2)(b)
Buffer and shoreline structure setback with adjacent primary structure within buffer on one side.

To:

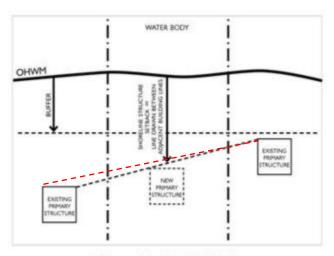


Figure 22.400.135(A)(3)
Buffer and shoreline structure setback on a regular shoreline with adjacent primary structures on both sides.

Figure 22.400.135(A)(3)
Buffer and shoreline structure setback on a regular shoreline with adjacent primary structures on both sides.

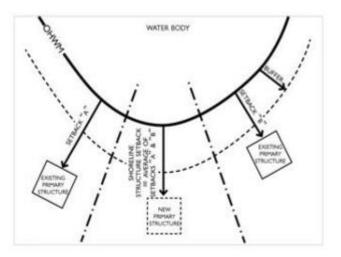


Figure 22.400.135(A)(4)
Buffer and shoreline structure setback on an irregular shoreline with adjacent primary structures on both sides.

SETBACK "4"

SHORELINE STRUCTURE SETBACK = AVERAGE OF SETBACKS "A" AND "B"

SETSING BUILDING

SETSING BUILDING

Legend

— property line
buffer

SHORELINE STRUCTURE SETBACK = SE

Figure 22.400.135(A)(4)
Buffer and shoreline structure setback on an irregular shoreline with adjacent primary structures on both sides.

primary structures on both sides.

From:



# TECHNICAL MEMORANDUM

Date: March 24, 2021

To: Kirvie Mesebeluu-Yobech, SMP Project Manager, Kitsap County, DCD

From: Dan Nickel, The Watershed Company

Devin Melville, The Watershed Company

Leila Willoughby-Oakes, The Watershed Company

Project Name: Kitsap County SMP Periodic Review 2020-2021

Subject: Kitsap County SMP Periodic Review - No Net Loss Addendum

# Introduction

Kitsap County (County) is conducting a periodic review of the County's Shoreline Master Program (SMP). Most of the SMP amendments are to comply with current State law and to address recent legislative updates, clarify prior department interpretations, and improve development regulation usability. However, several amendments are substantive in nature and merit additional documentation to ensure that implementation of the updated SMP and future development will not result in a net loss of shoreline ecological functions. The following memorandum analyzes *how* specific SMP amendments and future development guided by the new regulations will not result in a net loss of shoreline ecological function.

The Shoreline Management Act (SMA) and SMA guidelines (Guidelines) require local shoreline master programs to regulate new development to "achieve no net loss [NNL] of ecological function." The shoreline jurisdiction in Kitsap County includes all marine waters, certain rivers and lakes, the shorelands of these water 200 feet upland from the ordinary high-water mark, floodways, floodplains located within 200 feet of floodways, associated wetlands, and all critical areas within the shoreline jurisdiction along with their associated buffers. The shoreline jurisdiction covers 3,760 acres of marine shorelines, 1,554 acres of lake shorelines, and 1,628 acres of stream and river shorelines.

The County's 2014 Comprehensive SMP update was approved by the Washington Department of Ecology per RCW 90.58.090 under the benchmark of 'no net loss' and based on the analysis performed at the time of the Comprehensive SMP Update. This memorandum builds on that

analysis, addressing specific amendments listed below that are more substantive in nature and require further evaluation:

- Trams new regulations specific to allowing trams in geologically hazardous areas
- Hybrid Shoreline Stabilization
- Expansion of Development Below the Reduced Standard Buffer
- Other Uses and Modifications in Vegetation Conservation Buffers
  - Standards for Stair Platforms and Deck Landings
  - o Standards for Viewing Decks and Platforms

# No Net Loss Evaluation

#### Trams

<u>Proposed Amendment Description:</u> Kitsap County Code (KCC) 22.400.120(D)(1)(d) proposes to allow trams within the vegetation conservation buffer, subject to the shoreline exemption provisions in KCC 22.500.100(C)(3). Trams are considered accessory to the upland use. Trams utilizing towers will require a Substantial Development Permit where exemption provisions are not met and will be prohibited in the Aquatic and Natural Shoreline Environment Designations.

NNL Evaluation: Vegetation conservation buffers pursuant to KCC 22.400.120 provide a means to conserve, protect, and restore shoreline vegetation essential for ecological functions, as well as human health and safety. Under the County's SMP, a vegetation conservation buffer may be modified or reduced to allow uses such as trams, providing shoreline access where there otherwise would not be one, if consistent with the Act and this program. The County has not received many applications for trams in the past and does not expect many future trams to be built. Historically, the County's policy direction has been to permit trams within the shoreline jurisdiction, however the County through this update now wishes to establish specific bulk and dimensional standards for trams in lieu of an ad hoc approach. A jurisdictional scan of approved Shoreline Master Programs containing tram regulations evaluated, compared, and contrasted different approaches. Consistent with this review, the proposed development regulations will limit trams to geologically hazardous areas (KCC 19.400) and will require 'Special Studies' such as geotechnical reports outlined in KCC22.700.120. KCC 22.400.120(D)(1)(d)(ii) specifies tram clearing widths to be a maximum of five feet on either side of the tram car to reasonably accommodate equipment and a pathway clear of encumbering vegetation with a maximum tram corridor of fifteen feet. Understory vegetation would still be allowed to grow in such cases. Per KCC 22.400.120(D)(1)(d)(iv), mitigation sequencing must be used to avoid, minimize, and compensate for any impacts, including vegetation removal.

Enhancements of shoreline buffer vegetation will also be required to offset the impacts of cleared vegetation.

# Hybrid Shoreline Stabilization (New/Repair and Maintenance)

**Proposed Amendment Description:** The County has received proposals for soft shoreline stabilization that include hard stabilization components to connect with hard stabilization on adjoining properties and shoreline stabilization designs that include buried hard structures covered with sediment. These structures have been called hybrids. The County has proposed revised language for hybrid stabilization to further promote soft shoreline stabilization techniques and differentiate soft, hard, and hybrid shoreline stabilization structures. Hybrid shoreline stabilization structures will be defined under the definition of Shoreline Stabilization (KCC 22.150.570) as a "composite of both soft and hard elements and techniques along the length of the armoring." KCC 22.600.175 allows hybrid shoreline stabilization options to address erosion impacts to property and dwellings, businesses, or structures caused by natural processes, such as currents, flooding, tides, wind, or wave run-up action. A hybrid shoreline stabilization project will require an Administrative Conditional Use Permit unless the applicant can demonstrate the project meets soft shore criteria in Ecology's 'Soft Shoreline Stabilization SMP Planning and Implementation Guidance' (Ecology Publication No. 14-06-009), in which case an exemption from the Shoreline Substantial Development Permit may be permitted if exemption criteria in KCC 22.500.100(C)(3)(c) are met.

NNL Evaluation: The Shoreline Stabilization provisions of the existing SMP (KCC 22.600.175) only define permit requirements for two shoreline stabilization options: an exemption from SDP for soft shoreline stabilization projects may be permitted if exemption criteria in KCC 22.500.100(C)(3)(c) are met, and an Administrative Conditional Use Permit for hard shoreline stabilization projects in all environment designations. Adding a hybrid shoreline stabilization option offers a composite of both soft and hard elements and techniques and is expected to potentially reduce the number of hard stabilization project proposals. Hybrid proposals must predominantly include areas of restored natural shoreline, including but not limited to the removal of shoreline modifications and enhancement of natural features with minimal use of structural materials (limited to 15% of the length using hard structures). Ecology Guidelines state that master program shoreline stabilization provisions shall be consistent with WAC 173-26-221(5), regarding shoreline vegetation conservation, and where applicable, WAC 173-26-221(2), regarding critical areas. Both the exemption from SDP and Administrative Conditional

Use Permit approval requirements ensure that no net loss of ecological functions is achieved and align with assumptions made within Section 7 of the Cumulative Impact Analysis (2014).

Notably, the Kitsap County Department of Community Development requires all shoreline stabilization projects undergo a formal staff consultation before submitting a formal permit application. Mitigation sequencing must be used to avoid, minimize, and compensate for any impacts of new and repair/maintenance of shoreline stabilization structures. KCC 22.600.175(D)(1)(c) states, alternatives for shoreline stabilization shall be based on the following order of preference: i. no action, increase building setbacks, or relocate structures; ii. Soft shoreline stabilization constructed of natural materials including bioengineering, beach nourishment, protective berms, or vegetative stabilization; iii. Hybrid shoreline stabilization, usually constructed of a mix of rock, logs and vegetation; iv. Hard shoreline stabilization constructed of materials such as rock, riprap or concrete.

Expansion of Development Below the Reduced Standard Buffer

<u>Proposed Amendment Description:</u> KCC 22.400.120(C)(2)(c)(iv) will clarify that an existing allowance for single-family residence expansion below the reduced standard buffer will require an administrative variance. Under the proposed amendment, such expansions shall be limited to 25% of the existing gross floor area or 625 square feet, whichever is less. The proposed expansion shall also be limited to an existing legally cleared area and cannot be located further waterward than the existing structure.

NNL Evaluation: The expansion of a single-family residence below the reduced standard buffer will not further impact existing hydrologic or vegetative conditions at the shoreline because the amendment does not allow the new expansion to be located further waterward than the existing structure and must be located in an existing cleared area and the expansion is subject to current stormwater code. The development standard limitation of 25% of existing gross floor area or 625 square feet, whichever is less, will help ensure mitigation measures are attainable. Furthermore, KCC 22.400.120(C)(2)(c)(ii) already states that any expansion below the reduced standard buffer shall require a shoreline mitigation plan. Per KCC 22.700.140, the shoreline mitigation plan shall include a description of existing conditions, functions, and processes, a plan for mitigating any development impacts so that the proposed development does not result in a net loss of those identified conditions, functions, and processes, and annual progress updates until the department determines the mitigation is successful.

# Other Uses and Modifications in Vegetation Conservation Buffers

<u>Proposed Amendment Description:</u> KCC 22.400.120(D)(1)(b) and KCC 22.400.120(D)(1)(c)(i) and (ii) allow decks and viewing platforms, stair landings, and viewing platforms associated with beach stairs in the vegetation conservation buffer under specified requirements. Proposed amendments to these sections will provide consistent size limitations (100 square feet for viewing platforms) and composition requirements (grated decking for stair landings).

NNL Evaluation: The amendments made in KCC 22.400.120(D)(1)(b) and (c) are clarifications to ensure the provisions align with no net loss requirements. Specifically, viewing platforms associated with beach stairs shall comply with provisions outlined in Section 22.400.120(D)(1)(b), including size limitations and demonstration of no net loss as part of a shoreline mitigation plan prepared by a qualified professional. Stair landings in the vegetation conservation buffer or below the OHWM must be composed of grating or other materials that allows light transmission consistent with the provisions of WAC 220-660-380 in saltwater areas or WAC 220-660-140 in freshwater areas (with a minimum of 40% light transmission) to reduce shading impacts on upland vegetation. These allowances provide opportunities for small viewing decks or platforms that will not result in a net loss of shoreline ecological function. Development associated with the proposed code amendments must demonstrate no net loss. Proposals are subject to a shoreline mitigation plan when triggered by development regulations. In some situations, the proposed language proposes to reduce the size and scale of appurtenant structures (i.e., viewing platforms) within the County's shorelines.

# Restoration Plan Implementation

During the County's 2014 Comprehensive SMP update, the *Shoreline Restoration Plan* (Plan), SMP Appendix C, was adopted as an element of the Kitsap County Shoreline Master Program (SMP), as required by the SMA and Guidelines (Washington Administrative Code 173-26). The Plan provides a restoration framework for all unincorporated County shorelines and serves as a valuable resource for the County and agency partners to improve impaired ecological functions. The Plan, in conjunction with required permit-level mitigation, continues to outline Kitsap County's strategy for achieving 'no net loss' of shoreline ecosystem-wide processes and functions.

The Restoration Plan encourages shoreline restoration in a non-regulatory and voluntary way and identifies a list of projects that are likely to occur (through sponsorship, funding, or feasibility studies). These restoration opportunities were identified based on recommendations

in existing restoration planning documents, as well as input from County staff and restoration partners. The Plan also lists restoration and protection strategies, including opportunities for specific projects, for each of the County's watersheds.

Finally, the Plan provides an implementation framework by identifying existing and ongoing plans and programs, as well as potential restoration partners at the federal, state, regional, and local levels. The framework builds on local and regional planning coordination among these programs and partners, identifying mechanisms for implementation including development incentives for restoration; landowner outreach and engagement; maximizing mitigation outcomes; and monitoring the effectiveness of restoration actions.

# Cumulative Impacts

The SMA and Guidelines require SMPs to contain goals, policies, and regulations that prevent degradation of ecological functions relative to the existing conditions as documented in an inventory and characterization report. While SMPs rely on the fundamental concept of mitigation sequencing to avoid, minimize, and mitigate for any unavoidable losses of function, restoration and the County's *Restoration Plan*, is another key component that can help ensure overall sustainability of environmental conditions.

Kitsap County documented existing shoreline conditions in the *Shoreline Inventory and Characterization Report* (Kitsap County 2010) and during the 2014 Comprehensive SMP Update, a *Cumulative Impacts Analysis* (The Watershed Company and BERK 2013) evaluated the proposed policies and regulations to assess if future development approved under the proposed SMP could achieve no net loss of ecological function. The Cumulative Impacts Analysis indicated that future growth was likely to be targeted in specific environment designations, waterbodies, and marine shoreline reaches. The Analysis also determined that Kitsap County's marine shorelines are likely to see the most population growth and additional single-family home development in the County. Similarly, development on lake shorelines will likely be driven by new residential development. In every lake where new residential development is anticipated, this development would occur as infill of existing residential development. Nevertheless, the 2014 SMP was expected to maintain existing shoreline functions within the County while accommodating the foreseeable future shoreline development.

Through establishment of Environment Designations and implementation of SMP policies and regulations that protect the shoreline, Kitsap County is required to maintain shoreline ecological functions while allowing appropriate development. However, regulation and mitigation alone may not be able to prevent all cumulative impacts to the shoreline

environment. This is primarily due to on-going degradation from existing development or past actions. Potential impacts from development would be minimized by shoreline buffer standards and stormwater management standards. Impacts from overwater structures and shoreline stabilization measures would follow mitigation sequencing to avoid, minimize, and mitigate impacts. Other local, state, and federal regulations, acting in concert with this SMP, will provide further assurances of maintaining shoreline ecological functions over time.

Emphasis is placed on achieving no net loss of ecological function throughout the SMP, with all uses and modifications subject to general and/or specific standards addressing the preservation of water quality, water quantity, and habitat function in the shoreline, as well as region-wide ecological processes. The following are some of the key features that protect and enhance shoreline ecological functions to ensure that the no net loss standard is met.

- Shoreline environment designations are assigned to shorelines to minimize use conflicts and designate appropriate areas for specific uses and modifications.
- The SMP contains a number of goals and policies pertaining to the protection and
  restoration of ecological functions. These regulations include provisions that provide the
  basis for achieving no net loss of shoreline ecological functions, such as mitigation
  sequencing, vegetation conservation standards, and critical areas regulations.
- The SMP contains shoreline modification regulations that emphasize minimum size of structures and use of designs that do not degrade and may even enhance shoreline functions. Use regulations prohibit uses that are incompatible with existing land use and ecological conditions and emphasize appropriate location and design of the various uses. The most uses and modifications are allowed in areas with the highest level of existing disturbance.
- The critical area protection standards ensure that vegetated buffers are retained on wetlands, fish and wildlife habitat conservation areas, and geologically hazardous areas.
- The County's Shoreline Restoration Plan identifies several project-specific opportunities for restoration inside and outside of shoreline jurisdiction, and also identifies ongoing county programs and activities, restoration partners, and recommended strategies and actions consistent with a variety of watershed-level planning efforts.

# Conclusion

The proposed amendments to the SMP described above are not anticipated to have adverse effects on shoreline ecological functions at the planning level. Further, the updated SMP includes a variety of other amendments which are insignificant in relation to evaluating impacts to ecological function or anticipated to strengthen the shoreline ecological protections already provided by the SMP. Given the above provisions of the SMP, including key amendments listed above, this Kitsap County Periodic Review is anticipated to achieve no net loss of ecological functions. Future voluntary actions identified in the *Shoreline Restoration Plan* will provide opportunities on public and private properties for the enhancement and restoration of shoreline functions over time.

Finally, monitoring key indicators through best practices is an effective way to measure and quantify that no net loss of ecological shoreline function is achieved. This can best be implemented by requiring the submission of short-term and long-term monitoring reports as part of permit approvals for development applications and maintaining consistency throughout the permitting process in evaluating mitigation sequencing. Ongoing efforts by state agencies to monitor land cover change detection, specifically work generated by the Washington Department of Fish and Wildlife, will continue to offer a valuable resource to ensure compliance with no net loss standards.