

		Kitsap County Board	of Commis	sioners
Staff Conta Agenda Iter use table.	ct & Phone m Title: An		nty develop	oment code regarding the zoning
		1: 1) Conduct a public he n and decision to March 9		ose the public comment period;
Summary:	The Department of Community Development proposes an amendment to Kitsap County Code Title 17 'Zoning'. The primary goal of the Zoning Use Table Update is to reduce barriers to investment in Urban Growth Areas (UGA), Limited Areas of More Intense Rural Development (LAMIRD), and the rural commercial and rural industrial zones. The Kitsap County Planning Commission recommended adoption of the proposal to the Department on December 21, 2021. The Board of Commissioners held work study sessions on January 19, 2022 and January 26, 2022 to review the Department ordinance. The Department invited interested parties to submit written comments beginning January 24, 2022 and attend this hearing through legal notice and a broadly distributed announcement. More details are available on the project website at:			
	https://tiny	url.com/ZoningUseTable	Update	
Attachment		nuary 19, 2022 Board of (	County Com	
_		Fiscal Impact for this		Action
-	•	for this specific action:	*	
		his specific action:	N/A	
		specific action:	N/A	
Net Fiscal I	-		N/A	
Source of F	unas:	E's set have set for	N/A	1
Decise 1 O	1	Fiscal Impact for	Y.	ect
Project Cos			\$0	
Project Costs Savings:			\$ 0	
Project Related Revenue:			\$0	
Project Net	l otal:		\$0	
		Fiscal Impact (D	AS) Revie	w
		Departmental/Office Re	/iew & Coc	ordination
Department/Office Elected Official/I		Elected Official/De Director		
		Contract Info	ormation	

Contract Number	Date Original Contract or	Amount of Original	Total Amount of
	Amendment Approved	Contract Amendment	Amended Contract
N/A			

# ISAP COUNTR

### **Executive Summary**

Zoning Use Table Update
January 19, 2022
60 minutes
Department of Community Development (DCD)
Liz Williams, Melissa Shumake, Darren Gurnee

Action Requested At This Meeting:

1) No action requested – Review the Zoning Use Table Update Ordinance.

### Background

The Kitsap County Department of Community Development (Department) is updating its zoning allowed use tables found in Kitsap County Code Title 17 'Zoning', Chapter 17.410. The primary goal of the Zoning Use Table Update is to reduce barriers to investment in Urban Growth Areas (UGA), Limited Areas of More Intense Rural Development (LAMIRD), and the rural commercial and rural industrial zones. The project will address:

- Housing Equity and Diversity. The project will encourage a wide array of housing product types within the various urban and LAMIRD zones, including addressing gaps in the land use categories and definitions.
- **Economic Development.** The project will encourage economic development by: • Scaling land uses to streamline the level of permit review required.
  - Adding new land uses based on projects submitted to the Department and a comparison of other jurisdictions.
- **Making the Code Easier to Use.** Finally, the project will improve predictability and ease of use for applicants and permit reviewers.

### Status Update

Proposed amendments to Kitsap County Code Title 17 'Zoning' are available for the Board's formal consideration per Kitsap County Code (KCC) 21.08.110 (review and decisions by board).

The Planning Commission held their public hearing on September 21, 2021 and deliberated on the amendments and public comments on October 5, October 26, and November 9. The Planning Commission approved Findings of Fact which included a Change Matrix on November 16, 2021 which were transmitted to the Board on November 22, 2021. The Planning Commission approved corrections to the Change

Matrix to correct scrivener's errors on December 21, 2021, and this was transmitted to the Board on January 3, 2022.

The Ordinance with changes recommended by the Planning Commission and the Department was made available online on the project website (<u>https://tinyurl.com/ZoningUseTableUpdate</u>) on January 12, 2022. Materials produced for earlier parts of the process, including the Staff Report and Attachments, are available on the project website under "Past Documents".

This release begins the Board of County Commissioners public review process. Over the coming months, the Board is scheduled to discuss the draft proposal during work study sessions on 1/19/2022 and 1/26/2022. The Department is also planning two public virtual meetings with question and answer sessions on 1/20/2022 and 2/7/2022.

Additionally, upcoming Board of County Commissioner public comment opportunities include:

- 30-day written public comment period from 1/24/2022 to 2/14/2022.
- Board of County Commissioners Public Hearing on 2/14/2022.

### Recent and Upcoming Outreach

Public outreach and coordination efforts since the Board of County Commissioner's last briefing on December 13, 2021, the following are completed and anticipated coordination and outreach efforts for this project:

- January 4, 2022 MCAC briefing
- January 6, 2022 SCAC briefing
- January 11, 2022 Tribal Coordination briefing
- January 12, 2022 KCAC briefing
- January 20, 2022 Virtual Q&A session
- January 24, 2022 Public Comment Period opens
- February 2, 2022 CKCC briefing
- February 7, 2022 Virtual Q&A session
- February 14, 2022 Public Hearing
- March 9, 2022 Board Deliberations
- March 14, 2022 Board Deliberations
- March 28, 2022 Board Deliberations/Adoption

### Next Steps

• Effective Date three months after adoption

2 3 4 5	0	RDINANCE AMENDING KITSAP COUNTY CODE TITLE 17 (ZONING) RELATED TO USE TABLES AND ASSOCIATED AMENDMENTS
6	BF	E IT ORDAINED:
7 8		ction 1: General Findings. The Kitsap County Board of Commissioners (Board) makes e following findings:
9 10	1.	Kitsap County is subject to the requirements of the Washington State Growth Management Act (GMA), Chapter 36.70A RCW.
11 12	2.	The GMA, in RCW 36.70A.130(1), mandates that Kitsap County's Comprehensive Plan and development regulations be subject to continuing review and evaluation.
13 14 15	3.	RCW 36.32.120(7) provides that the county legislative authorities shall make and enforce, by appropriate resolutions or ordinances, all such police and sanitary regulations as are not in conflict with state law.
16 17 18	4.	After review of Kitsap County Code, the Department of Community Development (DCD) developed proposed amendments to Title 17 (Zoning) that align with Kitsap County Comprehensive Plan.
19 20 21 22 23 24 25 26 27 28 29	5.	<ul> <li>Kitsap County Code (KCC) Chapter 21.08 sets forth a process and criteria for making amendments to development regulations. Specifically, KCC 21.08.100 outlines review by the Kitsap County Planning Commission and KCC 21.08.110 outlines review by the Board of County Commissioners. For any amendment the following shall be considered: <ul> <li>a. whether the proposal is supported by the capital facility plan;</li> <li>b. whether the proposal is consistent with the requirements of the GMA, Kitsap Countywide Planning Policies or other applicable laws or provisions of the Comprehensive Plan;</li> <li>c. whether the proposal reflects current local circumstances; and</li> <li>d. whether the proposal bears a substantial relationship to the public's general health, safety, morals or welfare.</li> </ul> </li> </ul>
30 31		ction 2: General Procedural Findings. The Kitsap County Board of Commissioners oard) makes the following procedural findings:
32 33 34 35 36 37	1.	On May 13, 2019, during a regularly scheduled and properly noticed meeting, DCD presented the Board of County Commissioners (Board) with a work plan to develop proposed amendments to Kitsap County Code Title 17 (Zoning) to reduce barriers to investment in urban areas, rural commercial and industrial zones, and Limited Areas of More Intensive Rural Development (LAMIRD). The Board approved the work plan and funding for this project.
38 39	2.	During the scoping phase in June and July 2019, DCD distributed two surveys to guide the development of proposed amendments. The first survey focused on recent DCD customers to
		RAFT: 1/19/2021ning Use Tables Ordinance1

Ordinance No. \_\_\_\_- 2022

- 1 understand their experience navigating the County's development regulations. The second
- 2 survey was disseminated county-wide to understand what stakeholders would like to see built 3 across Kitsap County. DCD also met with stakeholders to introduce the process and obtain
- 4 initial feedback.
- 5 3. During the development phase in July, August, and September 2019, during a regularly 6 scheduled and properly noticed meeting, the Planning Commission held four work study 7 sessions to assist DCD in preparing an initial discussion draft that included:
- 8 a. definitions and development standards for new and existing land uses; and 9
  - b. the reorganization and clarification of existing footnotes and development standards.
- 10 4. In August and September 2019, during regularly scheduled and properly noticed meetings, 11 DCD updated the Board on activities taken and status of the project.
- 12 5. On October 14, 2019, during a regularly scheduled and properly noticed meeting, DCD 13 reviewed the public participation and outreach plan for the proposed amendments with the 14 Board.
- 15 6. In December 2019, DCD engaged the community in publicly noticed open houses to develop proposed amendments. Notices for these open houses were sent on 10/18/2019, 10/31/2019, 16 17 and 11/14/2019.
- 18 7. Also, in December 2019, DCD engaged in two workshops with community organizations to 19 develop proposed amendments.
- 20 8. On December 18, 2019, during a regularly scheduled and properly noticed meeting, DCD 21 briefed the Board of County Commissioners on the general feedback received during the 22 stakeholder workshops. Feedback of these workshops indicated appreciation for early and 23 meaningful involvement in the code update process.
- 24 9. On January 22, 2020, during a regularly scheduled and properly noticed meeting, DCD updated the Board on activities taken and status of the project. 25
- 26 10. From January through April 2020, DCD developed preliminary draft amendments based on public feedback throughout the process. 27
- 11. On March 3, 2020, during a regularly scheduled and properly noticed meeting, the Planning 28 29 Commission reviewed preliminary feedback from the public outreach efforts and developed a 30 strategy for reviewing and discussing the preliminary draft amendments.
- 31 12. On April 21, 2020, during a regularly scheduled and properly noticed meeting, the Planning 32 Commission discussed modifications to the project schedule due to COVID-19 and allowed 33 additional time for public review.
- 34 13. On June 2, 2020, during a regularly scheduled and properly noticed meeting, DCD briefed the Planning Commission about the project status and future work studies. 35
- 36 14. On June 16, 2020 and August 18, 2020, during regularly scheduled and properly noticed meetings, DCD briefed the Planning Commission about the project status and preliminary 37 draft amendments. 38
- 39 15. The project was postponed in October 2020 to allow DCD to focus on two state-mandated projects due June 30, 2021 and to "carve" out recent Port Gamble development code 40
- 41 amendments adopted in April 2020 as directed by the Board and based on public comments.

1 2 3	16. From mid-2020 to October 2021, DCD conducted presentations and discussions with community groups, organizations, and Tribes to provide project status updates and refine the initial draft amendments.
4 5 6 7 8	<ul><li>17. On May 4, 2021, during a regularly scheduled and properly noticed meeting, the Planning Commission reviewed and provided feedback on an updated draft Public Participation Plan to encourage early and continuous public participation, as required by the GMA. Public outreach regarding the proposed amendments was conducted through:</li><li>a. Outreach surveys;</li></ul>
9	b. A dedicated and up-to-date project web page with project materials and public
10 11	comment opportunities;
11	<ul> <li>c. Legal notices published in the official newspaper of record for Kitsap County;</li> <li>d. Electronic announcements and notifications to:</li> </ul>
13	i. Subscribers of relevant lists in the Kitsap County Electronic Notification System;
14 15	<ul><li>ii. Relevant Kitsap County advisory groups;</li><li>iii. Relevant local, state, and federal agencies;</li></ul>
15 16 17 18	<ul> <li>iii. Relevant local, state, and federal agencies;</li> <li>1. Notification letters to federally recognized tribes with usual and accustomed areas in Kitsap County and relevant tribal organizations;</li> <li>2. Stakeholder workshops; and</li> </ul>
19	3. Meetings with various interested parties.
20 21	18. On May 10, 2021, during a regularly scheduled and properly noticed meeting, the Board reviewed and provided feedback regarding an updated draft Public Participation Plan.
22 23 24	19. On June 15, 2021, during a regularly scheduled and properly noticed meeting, DCD briefed the Planning Commission about changes to the Public Participation Plan approved by the Board of County Commissioners on May 10, 2021.
25 26 27	20. On June 21, 2021, during a regularly scheduled and properly noticed meeting, the Board reviewed and provided feedback regarding splitting the public facilities categorical use by size and reduce the level of permit review for smaller facilities in all zones.
28 29 30 31 32 33	21. During July 2021, DCD sent official notification letters and met with community organizations, including the Central Kitsap Community Council (CKCC), the Manchester Citizens Advisory Committee (MCAC), and the Suquamish Community Advisory Committee (SCAC), to provide information regarding how to access project documents when released, opportunities to learn about the project, and how to provide feedback during the public process.
34 35	22. During July, August, and September 2021, DCD met with interested parties who requested individual consultations to discuss the project in more detail.
36 37 38 39	23. On July 6, 2021, during a regularly scheduled and properly noticed meeting, DCD briefed the Planning Commission about splitting the public facilities categorical use by size to allow less permit review for smaller facilities in all zones as requested by the Board of County Commissioners at a briefing on June 21, 2021.
40 41 42 43	24. On July 20, 2021, during a regularly scheduled and properly noticed meeting, DCD briefed the Planning Commission about the release of a public draft with a staff report, reviewed the scope of amendments matrix, and discussed how preliminary public feedback was incorporated into the proposed draft amendments.

- 25. On July 26, 2021, during a regularly scheduled and properly noticed meeting, the DCD
   briefed the Board of County Commissioners regarding the release of a public draft with a
   staff report, reviewed the scope of amendments matrix, and discussed how preliminary public
   feedback was incorporated into the public draft.
- 5 26. On July 30, 2021, DCD released a draft Ordinance, staff report, and supporting documents
   6 for public review.
- 7 27. On August 3, 2021, during a regularly scheduled and properly noticed meeting, DCD briefed
  8 the Planning Commission about the release of the proposed draft amendments and staff
  9 report to provide an overview of the documents available for public review, how to use the
  10 documents to better understand the proposed code changes, and where to find them on the
  11 project website.
- 28. On August 11, 2021, DCD met with the Kingston Citizens Advisory Council (KCAC) to
   provide information regarding how to access project documents, opportunities to learn about
   the project, and how to provide feedback during the public process.
- 29. On August 16, 2021, during a regularly scheduled and properly noticed meeting, the DCD
   briefed the Board regarding project status and the opening of a public comment period on
   August 20, 2021.
- 30. On August 17, 2021, during a regularly scheduled and properly noticed meeting, the
   Planning Commission held a work study session to review the proposed amendments.
- 31. On August 19, 2021, DCD held the first of two public virtual meetings to provide
   information regarding how to access project documents, opportunities to learn about the
   project, how to provide feedback during the public process, the scope of amendments, and
   answered questions.
- 32. On August 20, 2021, a public comment period on proposed amendments began and remained
  open until September 21, 2021, at which time the Planning Commission unanimously
  approved extending the written comment period to 5:00 pm on September 24, 2021.
- 33. On August 31, 2021, Kitsap County issued a Notice of Public Hearing for the Planning
   Commission in the legal publication of record regarding the content of the proposed
   amendments.
- 30 34. On September 1, 2021, a 60-day Notice of Intent to Adopt was sent to the Washington State
   31 Department of Commerce as required by RCW 36.70A.106.
- 32 35. On September 7, 2021, a State Environmental Policy Act (SEPA) Determination of Non 33 significance was issued for proposed amendments. A fourteen-day comment period
   34 concluded on September 21, 2021. No comments were received.
- 36. On September 7, 2021, during a regularly scheduled and properly noticed meeting, the
   Planning Commission held a work study session to continue reviewing the proposed
   amendments.
- 37. On September 16, 2021, DCD held the second of two virtual meetings to provide project
- 39 information regarding how to access project documents, opportunities to learn about the
- 40 project, how to provide feedback during the public process, and the scope of amendments.

- 38. On September 21, 2021, following timely and effective public notification, the Planning
   Commission held a public hearing to accept comments from interested parties.
- 3 39. On September 24, 2021, the written comment period, as extended by the Planning
   Commission on September 21, 2021, closed with DCD receiving a total of 77 public
   comments.
- 40. On October 5, 2021, during a regularly scheduled and properly noticed meeting, the Planning
  Commission considered the proposed amendments, the testimony presented, and the record,
  made recommendations via approved motions during deliberations, and continued
  deliberations to the next Planning Commission meeting.
- 41. On October 6, 2021, during a regularly scheduled and properly noticed meeting, the DCD
   briefed the Board of County Commissioners regarding project status, public comments
   received, and the Planning Commission deliberations.
- 42. On October 19, 2021, during a regularly scheduled and properly noticed meeting, the
   Planning Commission due to technical difficulties preventing public access to the virtual
   meeting, continued the meeting and deliberations to October 26, 2021.
- 43. On October 26, 2021, during a properly noticed meeting continued from October 19, 2021,
  the Planning Commission considered the proposed amendments, the testimony presented,
  and the record, made recommendations via approved motions during deliberations, and
  continued deliberations to a Planning Commission special meeting on November 9, 2021.
- 44. On November 9, 2021, during properly noticed special meeting, the Planning Commission
   continued deliberations on the proposed amendments, the testimony presented, and the
   record, made recommendations via approved motions during deliberations, and continued
   deliberations to the next regularly scheduled Planning Commission meeting.
- 45. On November 16, 2021, during a regularly scheduled and properly noticed meeting, the
  Planning Commission approved findings of fact, conclusions, and recommendations
  regarding the proposed amendments and forwarded them to DCD and the Kitsap County
  Board of County Commissioners for consideration.
- 46. On December 13, 2021, during a regularly scheduled and properly noticed meeting, the DCD
   briefed the Board regarding project status, the Planning Commission recommended changes,
   and Department recommended changes to the draft ordinance.
- 47. On December 21, 2021, during a regularly scheduled and properly noticed meeting, the
  Planning Commission approved replacement of Exhibit 2 dated 12/21/2021 of the findings of
  fact, conclusions, and recommendations regarding the proposed amendments to correct a
  scrivener's error and forwarded them to DCD and the Kitsap County Board of County
  Commissioners for consideration.
- 48. During January 2022, DCD met with community organizations, including the Kingston
  Citizens Advisory Council (KCAC), Central Kitsap Community Council (CKCC), the
  Manchester Citizens Advisory Committee (MCAC), and the Suquamish Community
  Advisory Committee (SCAC) and other interested parties, to provide information regarding
  how to access project documents when released, opportunities to learn about the project, and
  how to provide feedback during the public process.

- 49. On January 19, 2022, during a regularly scheduled and properly noticed meeting, the Board of County Commissioners held a work study session to review the proposed amendments.
- 50. On January 20, 2022, DCD held the first of two public virtual meetings to provide
  information regarding how to access project documents, opportunities to learn about the
  project, how to provide feedback during the public process, the scope of amendments, and
  answered questions.
- 51. On January 24, 2022, a public comment period on proposed amendments began and remained open until February 14, 2022.
- 52. On January 26, 2022, during a regularly scheduled and properly noticed meeting, the Board
  of County Commissioners held a work study session to continue reviewing the proposed
  amendments.
- 53. On February 7, 2022, DCD held the second of two public virtual meetings to provide
   information regarding how to access project documents, opportunities to learn about the
   project, how to provide feedback during the public process, the scope of amendments and
   answered questions.
- 54. On February 14, 2022, following timely and effective public notification, the Board of
   County Commissioners held a public hearing to accept comments from interested parties.
- 18 55. On February 14, 2022, the written comment period closed with DCD receiving a total of \_\_\_\_\_
   public comments.
- 56. On March 9, 2022, during a regularly scheduled and properly noticed meeting, the Board of
   County Commissioners considered the proposed amendments, the testimony presented, and
   the record. The Board also made changes via approved motions during deliberations and
   continued deliberations to the March 14, 2022 Board of County Commissioners meeting.
- 57. On March 14, 2022, during a regularly scheduled and properly noticed meeting, the Board of
  County Commissioners continued to consider the proposed amendments, the testimony
  presented, and the record. The Board also continued to make changes via approved motions
  during deliberations, and continued deliberations to the March 28, 2022 Board of County
  Commissioners meeting.
- 58. On March 28, 2022, during a regularly scheduled and properly noticed meeting, the Kitsap
   County Board of Commissioners continued deliberations and adopted the Ordinance.

## 31 Section 3: General Substantive Findings. The Kitsap County Board of Commissioners 32 (Board) makes the following substantive findings:

The proposed code amendments were developed with multiple opportunities for public
 participation and comment as required by **the** GMA and the State Environmental Policy Act
 (SEPA), chapter 43.21C RCW.

- The proposed code amendments were developed according to, and are compliant with, the
   requirements of GMA, chapter 36.70A RCW, the County-wide Planning Policies, the Kitsap
   County Comprehensive Plan, Kitsap County Code, and other applicable laws and policies.
- 3. The proposed code amendments are consistent with the Kitsap County Comprehensive Plan
   by:
- a. Better aligning allowed uses with the adopted purpose for each zone;
  b. Removing barriers to development in Urban Growth Areas and Limited Areas of More
  Intense Rural development; and
- 9 c. Regulating new categorical uses in rural areas consistent with the Kitsap County
   10 Comprehensive Plan goals and policies.
- The proposed code amendments promote the public interest and welfare of the citizens of
   Kitsap County.
- Section 4: Kitsap County Code Chapter 6.16, "Mobile home parks," last amended by
   Ordinance 23-A (1971) § 7, 1971 is repealed.
- NEW SECTION. Section 5: A new section is added to Chapter 17.110 Kitsap County Code,
   "Definitions," as follows:
- 17

- 18 **17.110.017** Accessory dwelling unit, attached.
- 19 "Accessory dwelling unit, attached" means separate dwelling unit contained within, or
- 20 directly connected by a minimum of four feet to the habitable space of, the primary
- residence. Alternate configurations shall not be allowed as an accessory dwelling unit,attached.
- 23 Section 6: Kitsap County Code Section 17.110.020, "Accessory dwelling unit," last
   24 amended by Ordinance 534-2016 is amended as follows:
- 26 **17.110.020** Accessory dwelling unit, detached.
- 27 "Accessory dwelling unit, detached" means a separate dwelling unit living quarters that
- 28 doesn't meet the definition of Section 17.110.017 Accessory dwelling unit, attached.
- 29 detached from the primary residence. No mobile home or recreational vehicle shall be
- 30 considered an accessory dwelling unit. This definition excludes guest houses.
- 31 Section 7: Kitsap County Code Section 17.110.025, "Accessory living quarters," last
   32 amended by Ordinance 534-2016 is repealed.
- NEW SECTION. Section 8: A new section is added to Chapter 17.110 Kitsap County Code,
   "Definitions," as follows:
- 35
- 36 **17.110.043** Adult entertainment.
- 37 "Adult entertainment" means any enterprise whose primary emphasis is any activity defined38 in chapter 10.52 KCC.

## Section 9: Kitsap County Code Section 17.110.045, "Adult family home," last amended by Ordinance 534-2016 is amended as follows:

2 3 4

### 17.110.045 Adult family home.

"Adult family home" means a dwelling licensed pursuant to Chapter 70.128 RCW in which a
 person or persons provide personal care, special care, and room and board to a number of

7 persons consistent with the state definition.

### 8 Section 10: Kitsap County Code Section 17.110.050, "Reserved," last amended by

- 9 Ordinance 534-2016 is amended as follows:
- 10 11

### 17.110.050 Reserved Aggregate extractions sites.

- 12 "Aggregate extraction sites" means a use involving on-site extraction of surface or
- 13 subsurface mineral resources. Typical uses are quarries, borrow pits, sand and gravel
- 14 operation, mining, and soil mining. Extraction may require drilling or blasting prior to the
- 15 processing or rock crushing.

### 16 NEW SECTION. <u>Section 11:</u> A new section is added to Chapter 17.110 Kitsap County

- 17 **Code**, "**Definitions**," as follows:
- 18

### 19 **17.110.053** Airport.

- "Airport" means any area of land designated, set aside, used, or intended for the takeoff and
  landing of aircrafts. Airports may include support services and accessory uses such as
  runways, taxiways, aircraft fuel storage and pumping facilities, aircraft hangars and tie-down
  areas, air traffic control facilities, informational facilities and devices, terminal buildings, and
- 24 aviation instruction facilities.

### 25 NEW SECTION. <u>Section 12:</u> A new section is added to Chapter 17.110 Kitsap County

- 26 **Code**, "**Definitions**," as follows:
- 27

### 28 17.110.086 Aquarium, arboretum, botanical garden, zoo.

29 "Aquarium, arboreta, botanical garden, zoo" means an establishment that preserves and
30 exhibits live plant and animal displays for viewing by the public.

### 31 NEW SECTION. Section 13: A new section is added to Chapter 17.110 Kitsap County

- 32 Code, "Definitions," as follows:33
- 34 **17.110.089** Assisted or independent living facility.
- 35 "Assisted or independent living facility" means a facility, other than a clinic, that provides
  36 room, board, and/or care to dependent children, the elderly, and the physically or mentally
- 37 handicapped. Services in these establishments include, but are not limited to, assistance with
- dressing, grooming, and bathing. Assisted and independent facilities may have a central or
- private kitchen, dining, recreational, and other facilities, with separate bedrooms or livingquarters.

### 41 Section 14: Kitsap County Code Section 17.110.090, "Automobile repair," last amended by

42 Ordinance 534-2016 is repealed.

- 1 NEW SECTION. Section 15: A new section is added to Chapter 17.110 Kitsap County
- Code, "Definitions," as follows: 2
- 3 4

#### 17.110.091 Auction house.

"Auction house" means a structure or enclosure where goods or livestock are sold by auction.

#### 6 NEW SECTION. Section 16: A new section is added to Chapter 17.110 Kitsap County

- 7 Code, "Definitions," as follows:
- 8 9

#### 17.110.092 Automobile, recreational vehicle or boat rentals.

10 "Automobile, recreational vehicle or boat rentals" means a facility that rents or leases 11 automobiles, light trucks, vans, recreational vehicles, or boats, including incidental parking and servicing of vehicles for rent or lease. This definition includes ride-share facilities such 12

13 as Zipcar.

#### 14 NEW SECTION. Section 17: A new section is added to Chapter 17.110 Kitsap County

Code, "Definitions," as follows: 15 16

#### 17 17.110.094 Automobile or recreational vehicle repair.

- 18 "Automobile or recreational vehicle repair" means a facility used for the replacement of
- parts, motor service, rebuilding or reconditioning of engines, painting, upholstering, 19
- detailing, or cleaning motor vehicles, recreational vehicles or trailers. 20

#### 21 NEW SECTION. Section 18: A new section is added to Chapter 17.110 Kitsap County

#### Code, "Definitions," as follows: 22

23 24

#### 17.110.096 Automobile, recreational vehicle, or boat sales.

- 25 "Automobile, recreational vehicle or boat sales" means a facility that sells or leases automobiles, light trucks, vans, recreational vehicles, or boats, including incidental parking 26
- and servicing of vehicles for sale or lease. 27

#### Section 19: Kitsap County Code Section 17.110.095, "Automobile service station," last 28 29 amended by Ordinance 534-2016 is repealed.

#### 30 Section 20: Kitsap County Code Section 17.110.112, "Boarding house" last amended by

- Ordinance 541-2017 is amended as follows: 31
- 32

#### 17.110.112 **Boarding house.**

- 33 34 "Boarding house" means a building arranged or used for lodging for compensation, with or
- without meals, with any number of guest rooms and not occupied as a single-family unit. The 35 36 owner of the property is typically not on site in a boarding house.

#### NEW SECTION. Section 21: A new section is added to Chapter 17.110 Kitsap County 37

- Code, "Definitions," as follows: 38
- 39
- 40 17.110.147 Campground.

- 1 "Campground" means a tract of land under single ownership or unified control developed
- 2 with individual sites for rent and containing roads and utilities to accommodate recreational
- 3 vehicles or tents for vacation or other similar transient, short-stay purposes.

## 4 NEW SECTION. Section 22: A new section is added to Chapter 17.110 Kitsap County 5 Code, "Definitions," as follows:

5 6

### 7 **17.110.149** Car washes.

8 "Car washes" means the use of a site for washing and cleaning of passenger vehicles,
9 recreational vehicles, or other light duty equipment.

## Section 23: Kitsap County Code Section 17.110.150, "Caretaker's dwelling," last amended by Ordinance 534-2016 is amended as follows.

12

### 13 17.110.150 Caretaker's dwelling

- 14 "Caretaker's dwelling" means a single-family residence accessory to a commercial<u>, or</u>
- 15 industrial, or park use intended for the purposes of providing supervision, maintenance, or
- 16 security of the property.
- Section 24: Kitsap County Code Section 17.110.160, "Clinic," last amended by Ordinance
   534-2016 is repealed.

### 19 NEW SECTION. <u>Section 25:</u> A new section is added to Chapter 17.110 Kitsap County

- 20 Code, "Definitions," as follows:
- 21
- 22 **17.110.161** Case management.
- 23 See Section 17.505.020 A, Case management.

### 24 NEW SECTION. Section 26: A new section is added to Chapter 17.110 Kitsap County

- 25 **Code**, "**Definitions**," as follows:
- 26

### 27 **17.110.163** Cemeteries.

28 "Cemeteries" means land and associated buildings and structures used for burial or funerary
29 uses. This includes columbaria and mausoleums.

## NEW SECTION. Section 27: A new section is added to Chapter 17.110 Kitsap County Code, "Definitions," as follows:

32

### 32 **17.110.164 Clinic.**

- 34 "Clinic" means a building or portion of a building containing offices for providing
- nonemergency chiropractic, medical, dental, vision, or psychiatric services not involving
   overnight housing of patients.

## 37 Section 28: Kitsap County Code Section 17.110.165, "Club" last amended by Ordinance 38 534-2016 is amended as follows:

39 **17.110.165** Club.

1 "Club" means a place where an association of persons <u>or 501 C3 non-profits</u> organized for 2 some common purpose meet. This definition may include a clubhouse.

### 3 NEW SECTION. Section 29: A new section is added to Chapter 17.110 Kitsap County

4 Code, "Definitions," as follows:

### 5 **17.110.166** Clubhouse.

- 6 "Clubhouse" means the structure or premises occupied by a club and its staff. This definition
- excludes places of worship and groups organized primarily for commercial businesspurposes.

### 9 NEW SECTION. <u>Section 30:</u> A new section is added to Chapter 17.110 Kitsap County

- 10 **Code**, **"Definitions," as follows:**
- 11

### 12 **17.110.167** College.

"College" means a higher education college or university primarily engaged in teaching and
 research, and usually comprised of multiple educational buildings within a campus setting.

## Section 31: Kitsap County Code Section 17.110.171 "Comprehensive plan," last amended by Ordinance 534-2016 is repealed.

## NEW SECTION. Section 32: A new section is added to Chapter 17.110 Kitsap County Code, "Definitions," as follows:

18 19

### 20 **17.110.172** Composting.

- "Composting" means any commercial operation involving the processing of waste in a
   controlled environment to produce a stable product by microbiologically degrading organic
- matter under aerobic conditions and is for use on property other than that on which the
- composting is performed.

## NEW SECTION. <u>Section 33:</u> A new section is added to Chapter 17.110 Kitsap County Code, "Definitions," as follows:

27

### 28 17.110. 173 Comprehensive plan.

"Comprehensive plan" means the principles, objectives, and policies to guide growth and
 development, as required under Chapter 36.70A RCW. The Kitsap County Comprehensive

31 Plan coordinates and provides policy direction for county programs and services, and

32 establishes urban/rural boundaries.

## 33 Section 34: Kitsap County Code Section 17.110.177, "Conference Center," last amended 34 by Ordinance 534-2016 is amended as follows: 35

### 36 **17.110.177 Conference center.**

37 "Conference center" means a building or group of buildings with overnight accommodations
 38 and meeting space, primarily intended for conferences, meetings, and retreats that may

- 39 provide overnight accommodations. Conference centers may include facilities such as dining
- 40 and banquet rooms, recreation rooms and other amenities.

## Section 35: Kitsap County Code Section 17.110.195, "Contractor's storage yard," last amended by Ordinance 534-2016 is amended as follows:

2 3 4

### 17.110.195 Contractor's storage yard.

- 5 "Contractor's storage yard" means a place where heavy equipment, vehicles, construction
- 6 equipment or any material commonly-used in for the erection of any structuredevelopment,
- 7 grading, grubbing, construction, landscaping or related activities is storedor accumulated.
- 8 Sites that involve current construction of projects with active permits involving the materials
- 9 on site shall not be considered a contractor's storage yard.

## Section 36: Kitsap County Code Section 17.110.200, "Day-care center," last amended by Ordinance 550-2018 is amended as follows:

### 12 **17.110.200** Day-care center.

- 13 "Day-care center" means a primary dwelling in which seven or more individuals, or a
- 14 building other than a primary dwelling in which any number of individuals, are cared for
- 15 during some portion of a twenty-four-hour period facility other than a private residence in
- 16 which any number of children are cared for during some portion of a twenty-four-hour
- 17 period.

## 18 Section 37: Kitsap County Code Section 17.110.205, "Day-care center family," last 19 amended by Ordinance 534-2016 is amended as follows:

19 20

### 21 **17.110.205** Day-care center, familyhome based.

- 22 "Day-care center familyhome-based" means an owner- or manager-occupied primary
- 23 dwelling and premises in and on which not more than six individuals are cared for during
- 24 some portion of a twenty-four-hour period a private residence in which not more than six
- 25 children are cared for during some portion of a twenty-four-hour period.

### 26 NEW SECTION. <u>Section 38:</u> A new section is added to Chapter 17.110 Kitsap County

27 Code, "Definitions," as follows:28

### 29 **17.110.226 Dispatch facility.**

- "Dispatch facility" means a privately-owned facility for the storage, dispatch, and
   maintenance of vehicles such as ambulances, taxis, or shuttles. A dispatch facility does not
- 32 include storage for ride-share or rental vehicles.

## 33 Section 39: Kitsap County Code Section 17.110.228, "Drinking establishments," last 34 amended by Ordinance 570-2019 is amended as follows:

35 36

### 17.110.228 Drinking establishments Dormitory.

- 37 "Drinking establishments" means a business primarily engaged in the retail sale of alcoholic
- beverages for consumption on the premises, including night clubs, bars, and taverns. It shall
- 39 not mean premises primarily engaged in the retail sale of food for consumption on the
- 40 premises, where the sale of alcoholic beverages is clearly accessory and incidental (e.g.,
- 41 comprises less than twenty percent of the gross receipts). This definition excludes brew
   42 pubs.

- 1 "Dormitory" means a college or university building that provides boarding school, college, or
- 2 university students with sleeping quarters, common bathrooms, common rooms, and may
   3 include a dining area and cafeteria.

### 4 NEW SECTION. Section 40: A new section is added to Chapter 17.110 Kitsap County

5 Code, "Definitions," as follows:

### 7 **17.110.229** Drinking establishments.

8 "Drinking establishments" means a business primarily engaged in the retail sale of alcoholic 9 beverages for consumption on the premises, including night clubs, bars, and taverns. It shall 10 not mean premises primarily engaged in the retail sale of food for consumption on the

- 11 premises, where the sale of alcoholic beverages is clearly accessory and incidental (e.g.,
- 12 comprises less than twenty percent of the gross receipts).
- 13 Section 41: Kitsap County Code Section 17.110.240, "Dwelling, single-family attached,"
   14 last amended by Ordinance 534-2016 is repealed.
- Section 42: Kitsap County Code Section 17.110.242, "Dwelling, single-family detached,"
   last amended by Ordinance 534-2016 is repealed.
- 16 last amended by Ordinance 534-2016 is repeated.
- Section 43: Kitsap County Code Section 17.110.245, "Dwelling, duplex," last amended by
   Ordinance 534-2016 is amended as follows:

### 20 17.110.245 Dwelling, dDuplex.

- "Dwelling, dDuplex," means a building on a single lot containing two dwelling units and
   designed for occupancy by not more than two families. A duplex may not be considered a
   primary residence for the purposes of constructing an accessory dwelling unit or accessory
- 24 living quarters.
- 25 <u>Section 44:</u> Kitsap County Code Section 17.110.250, "Dwelling, multiple-family," last
   26 amended by Ordinance 534-2016 is repealed.

## 27 Section 45: Kitsap County Code Section 17.110.255, "Dwelling unit," last amended by 28 Ordinance 534-2016 is amended as follows:

29

19

### 30 **17.110.255 Dwelling unit.**

- 31 "Dwelling unit" means a single unit providing complete, independent living facilities for one
  32 or more persons, including permanent provisions for living, sleeping, eating, cooking and
  33 sanitation. A recreational vehicle is not considered a dwelling unit outside of an approved
- 34 RV park.

### 35 NEW SECTION. <u>Section 46:</u> A new section is added to Chapter 17.110 Kitsap County

- 36 Code, "Definitions," as follows:37
- 38 **17.110.256** Electric vehicle charging station.

- 1 "Electric vehicle charging station" means a battery charging station with equipment that
- 2 transfers electric energy (by conductive or inductive means) to a battery or other energy
- 3 storage device in an electric vehicle.

## NEW SECTION. <u>Section 47:</u> A new section is added to Chapter 17.110 Kitsap County Code, "Definitions," as follows:

6 7

### 17.110.261 Entertainment facility, indoor.

- 8 "Entertainment facility, indoor" means an indoor facility designed and equipped for the 9 conduct of leisure-time activities and which is entirely enclosed within a building or 10 structure. Examples include, but are not limited to, movie/performance theaters, museums,
- 11 art galleries, and cultural exhibits. This definition excludes adult entertainment uses.

## NEW SECTION. Section 48: A new section is added to Chapter 17.110 Kitsap County Code, "Definitions," as follows:

14

### 15 **17.110.262** Entertainment facility, outdoor.

- "Equipment facility, outdoor" means an open or partially enclosed facility designed and
   equipped for the conduct of leisure-time activities, such as an outdoor movie/performance
- 18 theater. This definition excludes adult entertainment uses.

### 19 NEW SECTION. Section 49: A new section is added to Chapter 17.110 Kitsap County

20 **Code, "Definitions," as follows:** 21

### 22 **17.110.263** Equipment sales, rentals and repair, heavy.

"Equipment sales, rentals and repair, heavy" means an establishment providing the sales,
rentals, and repair of construction and heavy equipment and similar goods and equipment.
The use includes storage and incidental maintenance but does not include an automobile
rental facility.

## NEW SECTION. Section 50: A new section is added to Chapter 17.110 Kitsap County Code, "Definitions," as follows:

29

### 30 **17.110.264** Equipment sales, rentals and repair, light.

- 31 "Equipment sales, rentals and repair, light" means an establishment providing the sales,
- 32 rentals, and repair of tools, lawn and garden equipment, household equipment, party supplies,
- 33 and similar goods and equipment. The use includes storage and incidental maintenance but
- 34 does not include an automobile rental facility.

## NEW SECTION. Section 51: A new section is added to Chapter 17.110 Kitsap County Code, "Definitions," as follows:

36 37

38

### 17.110.266 Equipment sales, rentals and repair, recreational.

- 39 "Equipment sales, rentals and repair, recreational" means an establishment providing the
- 40 sales, rental, or repair of recreational equipment. The use includes associated storage and
- 41 incidental maintenance. Examples include, but are not limited to, kayaks, rafts, paddleboards,
- 42 bikes, electric bikes and scooters, and ATV's.

## NEW SECTION. Section 52: A new section is added to Chapter 17.110 Kitsap County Code, "Definitions," as follows:

2 3

4

### 17.110.267 Espresso stands.

5 "Espresso stands" means a retail food business in a freestanding building that sells coffee or 6 other beverages and premade baked goods from a drive-through or walk-up window for 7 consumption off the premises and that provides no indoor or outdoor seating.

## 8 Section 53: Kitsap County Code Section 17.110.265, "Exotic animal," last amended by 9 Ordinance 534-2016 is repealed.

## NEW SECTION. Section 54: A new section is added to Chapter 17.110 Kitsap County Code, "Definitions," as follows:

12

15

### 13 **17.110.268 Exotic animal.**

- 14 "Exotic animal" means:
- 16 A. Any species of animal whose venom is commonly known to be capable of inflicting 17 serious physical harm or death to human beings, livestock, dogs or cats.
- 18 B. Nonhuman primates including prosimians.
- 19 C. All members of the Ursidae family (e.g., bears).
- 20 D. Nondomesticated members of the Felidae family (e.g., cats).
- E. Nondomesticated members of the Canidae family (e.g., dogs) and their hybrids,
- 22 including wolves, coyotes and foxes.
- 23 F. All members of the crocodilian order (e.g., alligators, crocodiles, caiman and gavials).
- G. All members of the Melinae, Mellivorinae and Taxideinae subfamilies (e.g., badgers).

### 25 NEW SECTION. <u>Section 55:</u> A new section is added to Chapter 17.110 Kitsap County

26 Code, "Definitions," as follows:27

### 28 **17.110.269** Event facility

"Event facility" means a facility or site where private or public events, such as weddings,
musical performances, parties, reunions, fairs, markets, bazaars, retreats, or conferences, are
conducted in exchange for compensation and that are not part of a larger venue, such as a
hotel, resort, or conference center.

## Section 56: Kitsap County Code Section 17.110.270, "Family," last amended by Ordinance 534-2016 is amended as follows:

35

### 36 **17.110.270 Family.**

- 37 "Family" means two or more persons customarily living together as a single housekeeping
- 38 unit and using common cooking facilities, as distinguished from a group occupying a hotel,
- 39 club, boarding or lodging house, or other group <u>livingof unrelated individuals</u>.

### 40 NEW SECTION. Section 57: A new section is added to Chapter 17.110 Kitsap County

- 41 **Code, "Definitions," as follows:**
- 42

### 1 **17.110.271** Family living.

2 "Family living" means the residential occupancy of a structure by a family. Each dwelling
3 unit includes kitchen and bathroom facilities. Family living includes the following dwelling
4 types:

### A. Manufactured home, mobile home, tiny home;

- B. Single family detached (includes manufactured homes);
- C. Single family attached, condominium or townhome;
- 8 D. Multiple family; or
- 9 E. Group home.

## Section 58: Kitsap County Code Section 17.110.272, "Fitness center," last amended by Ordinance 541-2017 is repealed.

## NEW SECTION. Section 59: A new section is added to Chapter 17.110 Kitsap County Code, "Definitions," as follows:

14

5

6

7

### 15 **17.110.278** Fitness center.

16 "Fitness center" means a place of business with equipment and facilities for exercising and 17 improving physical fitness. Examples include health clubs, boxing gyms and micro-gyms.

## NEW SECTION. Section 60: A new section is added to Chapter 17.110 Kitsap County Code, "Definitions," as follows:

- 2021 **17.110.279** Food and beverage production.
- "Food and beverage production" means an establishment that transforms animal and plant
   products for intermediate or final consumption; or they manufacture beverages. These
   products are typically sold to wholesalers or retailers. Beverage manufacturing includes the
   manufacture of nonalcoholic beverages and alcoholic beverages.

### 26 NEW SECTION. <u>Section 61:</u> A new section is added to Chapter 17.110 Kitsap County

27

### Code, "Definitions," as follows:

28

### 29 **17.110.291** Fuel distributors.

"Fuel distributors" means a facility for the storage of fuels or other volatile products and for
 their distribution to retail sales facilities or other bulk purchasers, regardless of ownership.

### 32 NEW SECTION. Section 62: A new section is added to Chapter 17.110 Kitsap County

- 33 **Code, "Definitions," as follows:**
- 34

### 35 **17.110.292** Fuel or charging station, with convenience store.

- 36 "Fuel or charging station, with convenience store" means a facility that provides gasoline
- 37 and/or diesel fuel, electric vehicle charging stations to retail consumers with a facility that
- 38 sells convenience goods as a secondary activity and may have an accessory car wash limited
- 39 to a single passenger vehicle capacity.

### 40 NEW SECTION. Section 63: A new section is added to Chapter 17.110 Kitsap County

### 2 **17.110.293** Fuel or charging station, without convenience store.

3 "Fuel or charging station, without convenience store" means a facility that provides gasoline
and/or electric charging stations to retail consumers.

#### 5 NEW SECTION. <u>Section 64:</u> A new section is added to Chapter 17.110 Kitsap County 6 Code, "Definitions," as follows:

7 8

### 17.110.294 Funeral home.

9 "Funeral home" means a building or part thereof used for human funeral services. Such
10 building may contain space and facilities for (a) embalming and the performance of other
11 services used in the preparation of the dead for burial; (b) the performance of autopsies and
12 related surgical procedures; (c) the storage of caskets, funeral urns, and other related funeral
13 supplies; (d) storage of funeral vehicles; and (e) facilities for cremation.

## Section 65: Kitsap County Code Section 17.110.301, "General merchandise stores," last amended by Ordinance 534-2016 is amended as follows:

16

### 17 **17.110.301** Ge

### 01 General <u>retail</u> merchandise stores

- 18 "General <u>retail</u> merchandise stores" means stores that sell a wide variety of grocery and
- nongrocery items, including, but not limited to: fresh foods; packaged foods for preparation
   and consumption in the home; household supplies; consumer electronics; hardware; auto
- 21 parts and accessories; pet supplies; apparel; arts and crafts; and sporting goods.

## Section 66: Kitsap County Code Section 17.110.302, "General office and management services," last amended by Ordinance 534-2016 is amended as follows:

24 25

### 17.110.302 General office and management services.

- 26 "General office and management services" means the offices of real estate agencies,
- 27 advertising agencies<sub>7</sub>; mailing services and postal substations<sub>7</sub>; employment agencies<sub>7</sub>;
- insurance agencies, management and consulting firms, accountants, attorneys, security
- 29 brokers,; architects,; surveyors,; tax preparation services,; computer software development,;
- 30 engineering and construction firms with no outdoor storage; financial, banking, mortgage and
- 31 <u>title institutions; and other similar business services. This term also includes the</u>
- 32 administrative offices for businesses whose primary activity may be a nonoffice use
- 33 conducted elsewhere. This definition excludes engineering and construction firms and
- 34 financial, banking, mortgage and title institutions.

### 35 NEW SECTION. Section 67: A new section is added to Chapter 17.110 Kitsap County

### 36 **Code**, "**Definitions**," as follows:

## 3738 17.110.304 Government/public structures.

39 "Government/public structures" means a building or structure owned, operated, or occupied
40 by governmental agency to provide one or more governmental services to the public.

### 41 NEW SECTION. Section 68: A new section is added to Chapter 17.110 Kitsap County

### 2 **17.110.316** Group home.

- 3 "Group home" means a dwelling unit containing up to eight unrelated persons who are
  4 mentally or physically impaired who are protected under the Fair Housing Act, along with
  5 support or supervisory personnel or family members who may reside at the facility.
- A. The term mental or physical impairment includes conditions such as blindness, hearing
   impairment, mobility impairment, HIV infection, alcoholism, drug addiction, chronic fatigue,
   learning disability, head injury, cognitive impairment, memory loss, and mental illness.
- B. Current users of illegal controlled substances, persons convicted for illegal manufacture
- 10 or distribution of a controlled substance, sex offenders, and juvenile offenders are not
- 11 considered mentally or physically impaired under the Fair Housing Act.

## NEW SECTION. Section 69: A new section is added to Chapter 17.110 Kitsap County Code, "Definitions," as follows:

14

### 15 **17.110.318** Group living.

- "Group living" means the residential occupancy of a structure that does not meet the
  definition of family living. Generally, group living facilities have a common eating area for
  residents, and residents may receive care or training. Group living includes the following:
- 19 A. Assisted living facility.
- 20 B. Boarding house, rooming house, or lodging house.
- 21 C. Congregate care facility.
- D. Dormitory.
- E. Hospice.
- 24 F. Monastery or convent.
- 25 G. Independent living facility.
- 26 H. Shelter, non-transitory accommodation.
- I. Skilled nursing care facility, memory care, convalescent, or rest home.

### 28 NEW SECTION. <u>Section 70:</u> A new section is added to Chapter 17.110 Kitsap County

- 29 Code, "Definitions," as follows:
- 3031 17.110.333 Helicopter pads.
- 31 "Helicopter pads"
   32 "Helicopter pads" means an area on a roof or on the ground used for the takeoff and landing
   33 of helicopters for the purpose of loading or unloading passengers or cargo but not including
   34 fueling service, hangers, maintenance or overhaul facilities.

## Section 71: Kitsap County Code Section 17.110.345, "Home business," last amended by Ordinance 534-2016 is amended as follows:

36 **O** 37

### 38 **17.110.345** Home business.

- 39 "Home business" means a commercial or industrial use (excluding retail) conducted entirely
- 40 within a dwelling or an accessory structure, which use that is clearly secondary to the use of
- 41 the dwelling for residential <u>use</u>.

### 42 NEW SECTION. <u>Section 72</u>: A new section is added to Chapter 17.110 Kitsap County

### 2 17.110.361 Hotel/motel.

3 "Hotel/motel" means a building in which lodging is provided and offered to the public for
4 compensation and which is open to transient guests. This definition excludes bed and
5 breakfast houses and vacation rentals.

## 6 Section 73: Kitsap County Code Section 17.110.365, "Hotel/motel," last amended by 7 Ordinance 534-2016 is repealed.

### 8 NEW SECTION. <u>Section 74:</u> A new section is added to Chapter 17.110 Kitsap County 9 Code, "Definitions," as follows:

10

18

### 11 **17.110.362** Immediate vicinity.

"Immediate vicinity" means an area to include all lots, parcels, tracts, roadways or other
 property(s) within a four-hundred-foot radius of a subject property.

## Section 75: Kitsap County Code Section 17.110.366, "Immediate vicinity," last amended by Ordinance 534-2016 is repealed.

### 16 NEW SECTION. Section 76: A new section is added to Chapter 17.110 Kitsap County

17 **Code**, "**Definitions**," as follows:

### 19 **17.110.363** Impervious surface.

20 "Impervious surface" means a nonvegetated surface area that either prevents or retards the 21 entry of water into the soil mantle as under natural conditions prior to development or causes 22 water to run off the surface in greater quantities or at an increased rate of flow from the flow 23 present under natural conditions prior to development. Common impervious surfaces include, 24 but are not limited to, rooftops, walkways, patios, driveways, parking lots or storage areas, 25 concrete or asphalt paving, gravel roads, packed earthen materials, and oiled, macadam or other surfaces that similarly impede the natural infiltration of storm water. Open, uncovered 26 27 retention/detention facilities shall not be considered as impervious surfaces for the purposes 28 of determining whether the thresholds for application of minimum requirements are 29 exceeded. Open, uncovered retention/detention facilities shall be considered impervious 30 surfaces for purposes of runoff modeling.

## 31 Section 77: Kitsap County Code Section 17.110.367, "Impervious surface," last amended 32 by Ordinance 540-2016 is repealed.

### 33 NEW SECTION. Section 78: A new section is added to Chapter 17.110 Kitsap County

- 34 Code, "Definitions," as follows:
- 35
- 36 **17.110.364** Indoor transitory accommodations.
- 37 See Section 17.505.040(E), Indoor transitory accommodations.

### 38 NEW SECTION. Section 79: A new section is added to Chapter 17.110 Kitsap County

- 39 **Code**, **"Definitions," as follows:**
- 40

### 1 **17.110.385** Landscaping.

- Landscaping" means the placement, preservation, or replacement of trees, grass, shrubs,
  plants, flowers, and other vegetative materials in accordance with an approved landscaping
- plants, nowers, and other vegetative materials in accordance with an approved fandscaping
   plan meeting adopted landscaping plan, design, and installation standards. Artificial plants,
- 5 shrubs, bushes, flowers, and materials in movable containers shall not be considered
- 6 "landscaping" for purposes of this title. Vegetation planted as part of LID BMPs shall be
- 7 considered "landscaping" for purposes of this title where all landscape requirements in Title
- 8 17 are met.

## 9 Section 80: Kitsap County Code Section 17.110.390, "Landscaping," last amended by 10 Ordinance 540-2016 is repealed.

### 11 NEW SECTION. <u>Section 81:</u> A new section is added to Chapter 17.110 Kitsap County

12 Code, "Definitions," as follows:13

14

### 17.110.388 Large on-site sewage system (LOSS).

- 15 "Large on-site sewage system (LOSS)" means an on-site sewage system (OSS) that consists
- 16 of an integrated system of components, located on or nearby the property it serves, that
- 17 conveys, stores, treats, and provides subsurface soil treatment and disposal of domestic
- 18 sewage with design flows of at least three thousand five hundred gallons of sewage volume
- 19 per day up to and including one hundred thousand gallons of sewage volume per day.

### 20 Section 82: Kitsap County Code Section 17.110.392, "Large on-site sewage system

21 (LOSS)," last amended by Ordinance 534-2016 is repealed.

### 22 NEW SECTION. Section 83: A new section is added to Chapter 17.110 Kitsap County

- 23 Code, "Definitions," as follows:
- 2425 17.110.391 Large transitory accommodations.
- 26 See Section 17.505.040(C), Large transitory accommodations.

### 27 NEW SECTION. Section 84: A new section is added to Chapter 17.110 Kitsap County

28 Code, "Definitions," as follows:29

### 30 **17.110.464** Lumber and bulky building material sales.

- 31 "Lumber and bulky building material sales" means an establishment providing the sale of
- building supplies, construction equipment, or home decorating fixtures and accessories. This
- includes lumber yards.

### 34 NEW SECTION. <u>Section 85:</u> A new section is added to Chapter 17.110 Kitsap County

- 35 Code, "Definitions," as follows:
- 36 37

### 17.110.467 Manufactured/mobile/RV/park-model/tiny home parks.

- 38 "Manufactured/mobile/RV/park-model/tiny home parks" means a parcel of land which has
- been planned and improved for the placement of manufactured homes, recreational vehicles,
- 40 tiny homes, and/or park models, including hook-up facilities, for permanent residential use.
- 41 Accessory uses often include bathing and laundry uses.

1 NEW SECTION. Section 86: A new section is added to Chapter 17.110 Kitsap County Code, "Definitions," as follows: 2

- 3
- 4 17.110.472

#### Manufactured home, mobile home, park-model and tiny home sales. "Manufactured home, mobile home, park-model and tiny home sales" means an

5 6 establishment where manufactured homes, park models, and tiny homes are sold and/or 7 stored for the purpose of sale directly to the public.

#### 8 Section 87: Kitsap County Code Section 17.110.473, "Manufacturing and fabrication," last 9 amended by Ordinance 534-2016 is amended as follows:

10 11

#### 17.110.473 Manufacturing and fabrication.

12 "Manufacturing and fabrication" means the transformation of materials or substances into new products, including construction and assembling of component parts, and the blending of 13 14 materials such as lubricating oils, plastics, resins or liquors. This includes assembly and 15 packing operations as defined in Section 17.110.087.

A. Light: Light manufacturing and fabrication is characterized by the use being contained 16 within buildings, and materials or equipment used in production not being stored outside. 17 18 Light manufacturing and fabrication activities do not generate external emissions such as 19 smoke, odor, noise, vibrations or other nuisances outside the building. This definition may 20 include, but is not limited to, manufacture and fabrication of electronic components,

- 21 software, office products, furniture, glass products, and other manufacturing and fabrication uses as determined by the reviewing official. 22
- 23 B. Medium: Medium manufacturing and fabrication is characterized by need for only very 24 limited areas of outdoor storage and may create minor external environmental impacts during the conduct of operations, but most impacts are contained on site. This definition may 25 include, but is not limited to, manufacture and fabrication of paints, printing ink, leather 26
- 27 goods, and other manufacturing and fabrication uses as determined by the reviewing official.
- 28 C. Heavy: Heavy manufacturing and fabrication uses are often characterized by the need for 29 large outdoor areas in which to conduct operations, and typically results in environmental
- impacts beyond their own sites. This definition may include, but is not limited to, 30
- 31 manufacture and fabrication of automotive vehicles and their parts, cement, brick, lime,
- gypsum, asphalt, and other manufacturing and fabrication uses as determined by the 32 33 reviewing official. This definition excludes manufacture and fabrication of hazardous 34 materials.
- 35 D. Hazardous: Hazardous manufacturing and fabrication uses are those engaged in the 36 manufacture or fabrication of materials that are flammable, explosive, or present hazards to 37 the public health, safety, and welfare, including all substances and materials defined as
- 38 hazardous materials, hazardous substances, or hazardous waste.

#### 39 NEW SECTION. Section 88: A new section is added to Chapter 17.110 Kitsap County Code, "Definitions," as follows: 40

41

#### 42 17.110.474 Marijuana.

43 "Marijuana" means all parts of the plant *Cannabis*, whether growing or not, with a THC concentration greater than 0.3 percent on a dry weight basis; the seeds thereof; the resin 44 extracted from any part of the plant; and every compound, manufacture, salt, derivative, 45

- 1 mixture, or preparation of the plant, its seeds or resin. The term does not include (1) the 2 mature stalks of the plant, fiber produced from the stalks, oil or cake made from the seeds of
- 3 the plant, any other compound, manufacture, salt, derivative, mixture, or preparation of the
- 4 mature stalks (except the resin extracted therefrom), fiber, oil, or cake, or the sterilized seed
- 5 of the plant which is incapable of germination; or (2) hemp or industrial hemp as defined in
- 6 RCW 15.140.020, seeds used for licensed hemp production under chapter 15.140 RCW.
- 7 Where this definition conflicts with RCW 69.50.101, as now or hereafter amended, that in
- 8 state law shall govern.

### 9 Section 89: Kitsap County Code Section 17.110.477, "Master plan," last amended by

10 Ordinance 534-2016 is amended as follows:

### 111217.110.475Marina-Marijuana processor.

- "Marina" means a public or private facility which for compensation provides moorage or wet
   or dry storage for watercraft and may offer marine-related sales and services.
- 15 "Marijuana processor" means a person licensed by the state liquor and cannabis board to
- 16 process marijuana into marijuana concentrates, useable marijuana, and marijuana-infused
- 17 products, package and label marijuana concentrates, useable marijuana, and marijuana-
- 18 infused products for sale in retail outlets, and sell marijuana concentrates, useable marijuana,
- 19 and marijuana-infused products at wholesale to marijuana retailers. Where this definition
- 20 conflicts with RCW 69.50.101, as now or hereafter amended, that in state law shall govern.

## NEW SECTION. <u>Section 90:</u> A new section is added to Chapter 17.110 Kitsap County Code, "Definitions," as follows:

22 23

### 24 **17.110.476 Marijuana producer**

"Marijuana producer" means a person licensed by the state liquor and cannabis board to
produce and sell marijuana at wholesale to marijuana processors and other marijuana
producers. Where this definition conflicts with RCW 69.50.101, as now or hereafter
amended, that in state law shall govern.

## Section 91: Kitsap County Code Section 17.110.477, "Master plan," last amended by Ordinance 534-2016 is amended as follows:

31

### 32 17.110.477 Master plan Marijuana-infused products

- 33 "Master plan" means a large-scale development plan to guide the long-term physical
   34 development of a particular area. Such a plan shall be prepared and approved pursuant to
- 35 Chapter 17.440.
- 36 "Marijuana-infused products" means products that contain marijuana or marijuana extracts 37 and are intended for human use, are derived from marijuana and have a THC concentration
- no greater than ten percent. The term "marijuana-infused products" does not include useable
- 39 marijuana or marijuana concentrates. Where this definition conflicts with RCW 69.50.101, as
- 40 now or hereafter amended, that in state law shall govern.

### 41 NEW SECTION. <u>Section 92:</u> A new section is added to Chapter 17.110 Kitsap County

- 42 **Code**, "**Definitions**," as follows:
- 43

### 1 17.110.478 Marijuana retailer.

"Marijuana retailer" means a person licensed by the state liquor and cannabis board to sell
marijuana concentrates, useable marijuana, and marijuana-infused products in a retail outlet.
Where this definition conflicts with RCW 69.50.101, as now or hereafter amended, that in
state law shall govern.

- 6 Section 93: Kitsap County Code Section 17.110.480, "Repealed," last amended by
   7 Ordinance 534-2016 is amended as follows:
- 8 9

### 17.110.480 Repealed Marina.

"Marina" means a public or private facility which for compensation provides water dependent wet moorage for ten or more motorized vessels, whether personal or commercial,

12 and generally including goods or services related to boating. Marinas also include wet

- 13 moorage facilities where boat moorage slips may be leased or rented to individuals who are
- 14 not a member owner of an associated residential development. Launching facilities and/or
- 15 dry dock storage may also be provided. Marinas may be open to the general public or
- 16 restricted on the basis of property ownership or membership.

### 17 NEW SECTION. Section 94: A new section is added to Chapter 17.110 Kitsap County

- 18 **Code, "Definitions," as follows:**
- 19

### 20 17.110.482 Marina support services.

"Marina support services" means a use of land involved in the operation of a marina
including structures and activities normally integral to the operation of a marina, such as
servicing, fueling, pumping-out, chartering, launching, and dry-storage of boats and boating
equipment, and restaurants or other services serving the patrons of the marina.

### 25 <u>Section 95:</u> Kitsap County Code Section 17.110.483, "Repealed," last amended by 26 Ordinance 570-2019 is amended as follows:

26 27

### 28 17.110.483 (Repealed)\* Master plan.

29 "Master plan" means a large-scale development plan to guide the long-term physical
 30 development of a particular area. Such a plan shall be prepared and approved pursuant to
 31 Chapter 17.440.

## 32 Section 96: Kitsap County Code Section 17.110.493, "Mobile home park," last amended by 33 Ordinance 534-2016 is repealed.

- 34 Section 97: Kitsap County Code Section 17.110.504, "Movie/performance theater," last
   35 amended by Ordinance 534-2016 is amended as follows:
- 36
- 37 **17.110.504 Movie/performance theater**-<u>Multiple family</u>.
- 38 "Movie/performance theater" means a facility for showing films and performance art,
- 39 including accessory retail sales of food and beverages. This definition excludes adult 40 entertainment uses
- 40 entertainment uses.
- 41 <u>"Multiple-family" means a building or portion thereof containing three or more dwelling</u>
- 42 units and designed for occupancy by three or more families.

#### Section 98: Kitsap County Code Section 17.110.530, "Nursing or rest home," last amended 1 2 by Ordinance 534-2016 is repealed.

#### 3 NEW SECTION. Section 99: A new section is added to Chapter 17.110 Kitsap County

Code, "Definitions," as follows: 4 5

- 6 17.110.531 **Off-street parking facilities.**
- 7 "Off-street parking facilities" means a site or portion of a site, devoted to the off-street
- parking of vehicles, including parking spaces, aisles, access drives, and landscaped areas. 8

#### 9 NEW SECTION. Section 100: A new section is added to Chapter 17.110 Kitsap County Code, "Definitions," as follows:

10 11

### 17.110.532

12 Off-street parking facilities, structured. 13 "Structured parking facilities" means a structure or portion thereof composed of one or more 14 levels or floors used exclusively for the parking or storage of motor vehicles. A parking 15 structure may be below grade, at grade, or above grade with those levels being either open or

enclosed. 16

#### 17 NEW SECTION. Section 101: A new section is added to Chapter 17.110 Kitsap County 18 Code, "Definitions," as follows:

19

#### 17.110.583 20 **Personal services.**

21 "Personal services" means an establishment providing frequent or recurrent needed services 22 of a personal nature. Typical uses include, but are not limited to, barber shops, beauty salons 23 and spas, personal laundry and dry cleaning, massage services and pet grooming.

#### 24 Section 102: Kitsap County Code Section 17.110.590, "Pet, nontraditional," last amended 25 by Ordinance 534-2016 is amended as follows:

#### 27 17.110.590 Pet, nontraditional.

28 "Pet, nontraditional" or "nontraditional pet" means any pet other than a dog, cat, fish, 29 agricultural livestock, or nonraptor bird.

#### 30 Section 103: Kitsap County Code Section 17.110.640, "Public facilities," last amended by Ordinance 534-2016 is amended as follows: 31

32

26

#### 17.110.640 **Public facilities.**

33 34 "Public facilities" means streets, roads, highways, sidewalks, street and road lighting 35 systems, traffic signals, domestic water systems, stormwater infrastructure, and sanitary sewer systems, pump houses, waste handling facilities designated as public facilities in the 36 comprehensive solid waste management plan, parks and recreational facilities, schools, 37

- 38 public works storage facilities and road sheds, and utilities such as power, fiberoptic, gas,
- 39 phone and cable television. This does not include wireless communication facilities as
- 40 defined in Title 17.

- Section 104: Kitsap County Code Section 17.110.643, "Race track, major," last amended 1 by Ordinance 540-2016 is repealed. 2
- 3 Section 105: Kitsap County Code Section 17.110.644, "Race track, minor," last amended by Ordinance 540-2016 is amended as follows: 4
- 5 17.110.644 6 Race track, minor.
- 7 "Race track, minor" means a public or privately owned course designed for the operating
- and/or racing of automobiles, motorcycles, all-terrain vehicles or similar vehicles along a 8 defined route that may include straightaways, curves, jumps and/or other features. 9
- Section 106: Kitsap County Code Section 17.110.647, "Recreational facility," last amended 10 by Ordinance 534-2016 is amended as follows: 11
- 12 13

#### 17.110.647 **Recreational facility, indoor.**

- 14 "Recreational facility, indoor" means a place designed and equipped for the conduct of sports
- and leisure-time activities. Examples include athletic fields, batting cages, amusement parks, 15
- picnic areas, campgrounds, swimming pools, driving ranges, skating rinks and similar uses. 16
- Public recreational facilities are those owned by a government entity. means a commercial 17
- recreational land use conducted entirely within a building. Examples include, but are not 18
- limited to amusement centers, arcades, arenas, bowling alleys, gymnasiums, pool or billiard 19 20 halls, skating rinks, and tennis courts.

#### 21 NEW SECTION. Section 107: A new section is added to Chapter 17.110 Kitsap County

- Code, "Definitions," as follows: 22
- 23 24

#### 17.110.648 **Recreational facility, outdoor.**

- 25 "Recreational facility, outdoor" means a commercial recreational land use conducted in open or partially enclosed facilities. Examples include, but are not limited to amusement centers, 26 miniature golf, swimming pools, tennis courts, basketball courts, outdoor racquetball courts, 27 28 skateboard parks, and batting cages.
- 29 NEW SECTION. Section 108; A new section is added to Chapter 17.110 Kitsap County Code, "Definitions," as follows:
- 30

#### 31 32 17.110.653 **Recycling Center**

33 "Recycling center" means a facility that processes and converts waste into reusable material.

#### Section 109: Kitsap County Code Section 17.110.655, "Recreational vehicle camping 34

#### park," last amended by Ordinance 534-2016 is repealed. 35

#### 36 NEW SECTION. Section 110: A new section is added to Chapter 17.110 Kitsap County

- Code, "Definitions," as follows: 37
- 38
  - 17.110.657 **Religious organization.**
- 39 See Section 17.505.020(F), Religious organization. 40

## NEW SECTION. Section 111: A new section is added to Chapter 17.110 Kitsap County Code, "Definitions," as follows:

2 3

### 4 17.110.658 Research laboratory.

5 "Research laboratory" means a building or group of buildings used for scientific research,
6 investigation, testing, or experimentation, but not facilities for the manufacture or sale of
7 products, except as incidental to the main purpose of the laboratory.

## 8 NEW SECTION. Section 112: A new section is added to Chapter 17.110 Kitsap County 9 Code, "Definitions," as follows:

10

### 11 **17.110.661 Resort.**

- 12 "Resort" means a group of buildings under unified ownership or control that provide
- 13 overnight accommodations, activities, and amenities. Examples include, but are not limited
- 14 to, golf, horseback riding, swimming, shuffleboard, tennis, hiking trails, restaurants, spas, 15 and meeting halls
- 15 and meeting halls.

## Section 113: Kitsap County Code Section 17.110.662, "Restaurant," last amended by Ordinance 534-2016 is amended as follows:

- 18
- 19 **17.110.662** Restaurant, with drive-thru service.
- 20 "Restaurant" means an establishment where food and/or beverages are served to customers
   21 for compensation.
- 22 "Restaurant, with drive-thru service" means retail establishments providing food and/or
- 23 beverages for sale, and which are distinguished by one or more of the following:
- 24 A. Use of disposable food containers and utensils;
- 25 <u>B. Self-service is available;</u>
- 26 C. The principal business is take-out foods and beverages;
- 27 D. Drive-in or drive-thru service is available.

## 28 Section 114: Kitsap County Code Section 17.110.663, "Restaurant, high-turnover" last 29 amended by Ordinance 534-2016 is amended as follows:

30

### 31 **17.110.663** Restaurant, high-turnoverwithout drive-thru service.

- 32 "Restaurant, High-turnover" means retail establishments providing food and/or beverages for
   33 sale, and which are distinguished by one or more of the following:
- 34 A. Use of disposable food containers and utensils;
- 35 B. Self-service is available;
- 36 C. The principal business is take-out foods and beverages;
- 37 D. Drive-in or drive-thru service is available.
- 38 "Restaurant, without drive-thru service" means an establishment where food and/or
- 39 beverages are served to customers for compensation.

### 40 NEW SECTION. Section 115: A new section is added to Chapter 17.110 Kitsap County

- 41 **Code**, "**Definitions**," as follows:
- 42
- 43 **17.110.664 Rezone.**

- 1 "Rezone" means a change in the zoning classification on the Kitsap County zoning map that
- 2 affects one parcel or a small group of contiguous parcels, a section, or sections of Kitsap 3
- County consistent with Chapter 17.450.

#### 4 Section 116: Kitsap County Code Section 17.110.665, "Rezone" last amended by **Ordinance 534-2016 is amended as follows:**

5 6

7

#### 17.110.665 **Rezone**-Rock crushing.

- 8 "Rezone" means a change in the zoning classification on the Kitsap County zoning map that
- affects one parcel or a small group of contiguous parcels, a section, or sections of Kitsap 9
- County consistent with Chapter 17.450. 10
- 11 "Rock crushing" means the use of explosives or machinery to fracture the rock into smaller
- pieces suitable to be used for pavement, construction, and other uses. This processing occurs 12 13 after aggregate extraction.
- Section 117: Kitsap County Code Section 17.110.669, "Sending areas and parcels," last 14 15 amended by Ordinance 534-2016 is amended as follows:
- 16
- 17 17.110.669 Sending areas and parcels Safe park transitory accommodations.
- "Sending areas and parcels" means undeveloped or partially developed lot(s) or parcel(s) 18
- located within a sending area, designated on the Kitsap County zoning map or by further 19
- action of the board of county commissioners, that are appropriate to transfer development 20
- 21 rights. See Section 17.505.040(D), Safe park transitory accommodations.

#### 22 NEW SECTION. Section 118: A new section is added to Chapter 17.110 Kitsap County Code, "Definitions," as follows: 23

24

#### 17.110.670 School.

25 26 "School" means an institution primarily engaged in teaching and learning, operated by a public school district, nonprofit organization, or a private organization. Business and trade 27 28 schools and Montessori schools are included, as are satellite buildings of higher education 29 colleges.

#### Section 119: Kitsap County Code Section 17.110.671, "Setback," last amended by 30

- 31 Ordinance 534-2016 is amended as follows:
- 32

#### 33 Setback-Secure community transition facility. 17.110.671

- "Setback" means the horizontal distance from a property line to the nearest vertical wall or 34 other element of a building or structure. 35
- 36 "Secure community transition facility" means a secure facility that provides supervision,
- security, ensures the provision of sex offender treatment services, and are established 37
- 38 pursuant to Chapter 71.09 RCW.

#### 39 NEW SECTION. Section 120: A new section is added to Chapter 17.110 Kitsap County

- 41
- 42 17.110.672 Sending areas and parcels.

- 1 "Sending areas and parcels" means undeveloped or partially developed lot(s) or parcel(s)
- 2 located within a sending area, designated on the Kitsap County zoning map or by further 3 action of the board of county commissioners, that are appropriate to transfer development
- 4 rights.

#### 5 NEW SECTION. Section 121: A new section is added to Chapter 17.110 Kitsap County Code, "Definitions," as follows: 6

7

#### 17.110.674 Shared work/maker space.

8 9 "Shared work/maker space" means a facility offering work related amenities to be used by individuals or groups in exchange for compensation. Amenities include, but are not limited 10 11 to, meeting rooms, private offices, high speed internet, artist studios, craft spaces, woodworking shops and commercial kitchens. Such facilities may also hold classes or 12 workshops available to the public. This definition also includes facilities that provide 13 14 organizational, mentoring or capital support intended to accelerate the successful 15 development of start-up companies, or imparts job and business skills to employees or trainees. Incubated businesses make progress toward independence and relocation into 16 permanent facilities. 17

#### 18 NEW SECTION. Section 122: A new section is added to Chapter 17.110 Kitsap County Code, "Definitions," as follows:

19 20

27

#### 21 17.110.676 Shelter.

22 "Shelter" means a residential facility serving as a center to receive, provide and house 23 persons who need shelter. The shelter may allow partners, dependents, pets, and/or

24 possessions. The facility may provide on-site services.

#### 25 Section 123: Kitsap County Code Section 17.110.673, "Shipping container," last amended by Ordinance 534-2016 is amended as follows: 26

- 28 17.110.677 Shipping container Setback.
- "Shipping container" means any repository greater than twenty-five feet in length 29
- traditionally commonly used for the interstate or international transport of goods. 30
- 31 "Setback" means the horizontal distance from a property line to the nearest vertical wall or 32 other element of a building or structure.

#### 33 NEW SECTION. Section 124: A new section is added to Chapter 17.110 Kitsap County

- Code, "Definitions," as follows: 34
- 35

#### 36 17.110.677 Shipping container.

"Shipping container" means any repository greater than twenty-five feet in length 37 38 traditionally commonly used for the interstate or international transport of goods.

#### 39 NEW SECTION. Section 125: A new section is added to Chapter 17.110 Kitsap County

- Code, "Definitions," as follows: 40
- 41
- 42 17.110.678 Shooting/gun facility, indoor.

- 1 "Shooting/gun facility, indoor" means an indoor facility designated for the discharge of
- 2 firearms for individuals wishing to practice, improve upon or compete as to their shooting
- 3 skills. The facility may have a site with one or more shooting ranges but does not include
- 4 residential property.

### 5 NEW SECTION. <u>Section 126:</u> A new section is added to Chapter 17.110 Kitsap County 6 Code, "Definitions," as follows:

- 7 8
- 17.110.679 Shooting/gun facility, outdoor.
- 9 "Shooting/gun facility, outdoor" means an outdoor facility designated for the discharge of
  10 firearms for individuals wishing to practice, improve upon or compete as to their shooting
  11 skills. The facility may have a site with one or more shooting ranges but does not include
  12 residential property.

## Section 127: Kitsap County Code Section 17.110.675, "Sign," last amended by Ordinance 534-2016 is amended as follows:

15 16

### 17.110.675 Sign Shellfish/fish hatcheries and processing facilities.

- 17 "Sign" means a collection of letters, numbers or symbols which calls attention to a business,
- 18 product, activity, person or service. Balloons or balloon type devices in excess of five cubic
- 19 feet, or flown more than twenty feet in elevation measured from grade, or taller than twenty
- 20 feet in height measured from mean grade are considered signs for the purposes of this title.
- 21 "Shellfish/fish hatcheries and processing facilities" means uses which involve the production,
- 22 processing or sales of finfish, shellfish, or other aquatic or marine products within a confined 23 space and under controlled feeding senitation horizeting or proceeding proceedures
- 23 space and under controlled feeding, sanitation, harvesting, or processing procedures.

## Section 128: Kitsap County Code Section 17.110.680, "Sign permit," last amended by Ordinance 534-2016 is amended as follows:

26

### 27 17.110.680 Sign permit Sign.

- 28 "Sign permit" means a permit which authorizes the placement or alteration of a sign on a
   29 particular parcel of property or building.
- 30 "Sign" means a collection of letters, numbers or symbols which calls attention to a business,
- 31 product, activity, person or service. Balloons or balloon type devices in excess of five cubic
- 32 feet, or flown more than twenty feet in elevation measured from grade, or taller than twenty
- 33 feet in height measured from mean grade are considered signs for the purposes of this title.

### 34 NEW SECTION. <u>Section 129:</u> A new section is added to Chapter 17.110 Kitsap County

- 35 **Code**, "**Definitions**," as follows:
- 36
- 37 **17.110.681** Sign permit.
- 38 "Sign permit" means a permit which authorizes the placement or alteration of a sign on a
  39 particular parcel of property or building.

### 40 NEW SECTION. <u>Section 130:</u> A new section is added to Chapter 17.110 Kitsap County

- 41 **Code**, "**Definitions**," as follows:
- 42

### 1 **17.110.682** Single-family attached dwelling.

- 2 "Single-family attached dwelling" means a building containing two or more dwelling units,
- 3 each designed for occupancy by not more than one family. No unit is located over another.
- 4 Each unit is separated from adjacent units by one or more common vertical walls. Each unit 5 includes an adjacent dwelling-specific yard area within its ownership.

## 6 Section 131: Kitsap County Code Section 17.110.683, "Site," last amended by Ordinance 7 534-2016 is amended as follows:

8 9

### 17.110.683 Site\_Single-family detached dwelling.

- "Site" means the spatial location of an actual or planned development. A site may contain
   multiple lots or parcels, excluding public right-of-way.
- 12 "Single-family detached dwelling" or "detached single-family dwelling" means a single
- 13 dwelling unit designed for occupancy by not more than one family that is physically
- 14 separated from any other dwelling unit. This excludes recreational vehicles and mobile
- 15 homes.

### 16 NEW SECTION. Section 132: A new section is added to Chapter 17.110 Kitsap County

- 17 **Code, "Definitions," as follows:**
- 18

### 19 **17.110.684** Single-family transitory accommodations.

20 See Section 17.505.040(A), Single-family transitory accommodations.

### 21 Section 133: Kitsap County Code Section 17.110.685, "Site plan," last amended by

### 22 Ordinance 534-2016 is amended as follows:

23 24

### 17.110.685 Site plan Site.

- 25 "Site plan" means a plan prepared to scale, showing accurately and with complete
- 26 dimensions, all proposed and existing buildings, landscaping, open space, structures and
- 27 features on abutting properties, and parking proposed for a specific parcel of land; including
- 28 the specific requirements listed in the preapplication meeting summary and/or application.
- 29 <u>"Site" means the spatial location of an actual or planned development.</u> A site may contain
- 30 multiple lots or parcels, excluding public right-of-way.

## 31Section 134:Kitsap County Code Section 17.110.686, "Site-specific amendment," last32amended by Ordinance 534-2016 is amended as follows:

33 34

### 17.110.686 Site-specific amendment Site plan.

- 35 "Site-specific amendment" means an amendment to the Comprehensive Plan and/or zoning
- 36 map that affects one or a small group of contiguous parcels. A site-specific amendment most
- 37 frequently affects only the land use designation and/or zoning classification and not the text
- 38 of the Comprehensive Plan or a development regulation.
- 39 "Site plan" means a plan prepared to scale, showing accurately and with complete
- 40 dimensions, all proposed and existing buildings, landscaping, open space, structures and
- 41 features on abutting properties, and parking proposed for a specific parcel of land; including
- 42 the specific requirements listed in the preapplication meeting summary and/or application.

1 2	Section 135: Kitsap County Code Section 17.110.687, "Stealth technology," last amended by Ordinance 570-2019 is amended as follows:
3	
4	17.110.687 Stealth technology Site-specific amendment.
5	"Stealth technology" means the camouflaging methods applied to wireless communication
6	facilities (facilities) to render them more visually appealing and to blend the proposed facility
7	into the existing structure or visual backdrop in such a manner to render it minimally visible
8	to the casual observer. Such methods include, but are not limited to, architecturally screened
9	roof-mounted antennas, building-mounted antennas painted to match the existing structure
10	and facilities constructed to resemble trees, shrubs, light poles, flag poles, chimneys, church
11	crosses, clock towers, gas station signs, statues, or rocks as appropriate to the surrounding
12	environment.
13	"Site-specific amendment" means an amendment to the Comprehensive Plan and/or zoning
14	map that affects one or a small group of contiguous parcels. A site-specific amendment most
15 16	frequently affects only the land use designation and/or zoning classification and not the text of the Comprehensive Plan or a development regulation.
17	Section 136: Kitsap County Code Section 17.110.688, "Storage, hazardous materials," last
18	amended by Ordinance 534-2016 is amended as follows:
19	-
20	17.110.688 Storage, hazardous materials Small transitory accommodations.
21	"Storage, hazardous materials" means the storage of materials produced on site or brought
22	from another site that are flammable, explosive, or present hazards to the public health,
23	safety, and welfare, including all substances and materials defined as hazardous materials,
24	hazardous substances, or hazardous waste.
25	See Section 17.505.040(B), Small transitory accommodations.
26	Section 137: Kitsap County Code Section 17.110.689, "Storage, self-service," last amended
27 28	by Ordinance 534-2016 is amended as follows:
28 29	17.110.689 Storage, self-service Slaughterhouse or animal processing.
30	"Storage, self-service" means a building or group of buildings consisting of individual, self-
31	contained units leased to individuals, organizations, or businesses for self-service storage of
32	personal property. This definition excludes indoor storage, outdoor storage, vehicle and
33	equipment storage, and hazardous materials storage.
34	"Slaughterhouse or animal processing" means a building or facility used for the slaughtering
35	of animals and the processing and storage of animal products and waste that results from a
36	slaughtering process.
37	Section 140: Kitsap County Code Section 17.110.690, "Storage, vehicle and equipment,"
38	last amended by Ordinance 534-2016 is amended as follows:
39	
40	17.110.690 Storage, vehicles and equipment. Special care residence.
41	"Storage, vehicles and equipment" means an indoor or outdoor area for parking or holding of
42	motor vehicles and boats or wheeled equipment for more than seventy-two hours. This
43	definition excludes automotive sales and rentals, automobile or recreational vehicle repair,
44	equipment sales, rentals and repair, and wrecking yards.

- "Special care residence" means a manufactured or mobile home used by a family member in
   need of special, frequent and routine care and assistance by reason of advanced age or ill
   health.
- <u>Section 141:</u> Kitsap County Code Section 17.110.691, "Storage, indoor," last amended by
   Ordinance 534-2016 is amended as follows:
- 5 6 7

### 17.110.691 Storage, indoor Stealth technology.

- 8 "Storage, indoor" means storage of goods and/or materials located within a building. The 9 definition excludes hazardous materials storage, self-service storage, outdoor storage, and
- 9 definition excludes hazardous materials storage, self-service storage, outdoor storage, ar
   10 vehicle storage.
- 11 "Stealth technology" means the camouflaging methods applied to wireless communication
- 12 facilities (facilities) to render them more visually appealing and to blend the proposed facility
- 13 into the existing structure or visual backdrop in such a manner to render it minimally visible
- 14 to the casual observer. Such methods include, but are not limited to, architecturally screened
- 15 roof-mounted antennas, building-mounted antennas painted to match the existing structure
- and facilities constructed to resemble trees, shrubs, light poles, flag poles, chimneys, church
- crosses, clock towers, gas station signs, statues, or rocks as appropriate to the surrounding
   environment.

### 19 Section 142: Kitsap County Code Section 17.110.692, "Storage, outdoor," last amended by

- 20 Ordinance 534-2016 is amended as follows:
- 21

### 22 **17.110.692** Storage, outdoor Storage, hazardous materials.

- 23 "Storage, outdoor" means outdoor storage of products, supplies, and equipment. This
- definition excludes hazardous materials storage, self-service storage, indoor storage, and
   vehicle storage.
- 26 "Storage, hazardous materials" means the storage of materials produced on site or brought
- 27 from another site that are flammable, explosive, or present hazards to the public health,
- 28 safety, and welfare, including all substances and materials defined as hazardous materials,
   29 hazardous substances, or hazardous waste.

## 30 Section 143: Kitsap County Code Section 17.110.693, "Storage container," last amended 31 by Ordinance 534-2016 is repealed:

### 32 NEW SECTION. Section 144: A new section is added to Chapter 17.110 Kitsap County

- 33 **Code**, "**Definitions**," as follows:
- 34 35

### 17.110.694 Storage, vehicles and equipment.

- 36 "Storage, vehicles and equipment" means an indoor or outdoor area for parking or holding of
- 37 motor vehicles and boats or wheeled equipment for more than seventy-two hours. This
- 38 definition excludes automotive sales and rentals, automobile or recreational vehicle repair,
- 39 equipment sales, rentals and repair, and wrecking yards.

### 40 <u>Section 145:</u> Kitsap County Code Section 17.110.695, "Street," last amended by Ordinance

### 41 **540-2016 is amended as follows:**

42

#### 1 17.110.695 Street Storage, indoor.

- 2 "Street" means all roads, streets, highways, roadways, freeways, easements, and public
- 3 rights-of-way used for or designed for vehicular access or use including private roads serving
- 4 or intended to serve five or more lots. Streets may also include provisions for public utilities,
- 5 pedestrian walkways, cut and fill slopes, vegetation, and storm drainage facilities.
- 6 "Storage, indoor" means a building or group of buildings consisting of self-contained units
- 7 leased to individuals, organizations, or businesses for self storage of personal property of
- 8 goods and/or materials. The definition excludes hazardous materials storage, outdoor storage,
- 9 and vehicle storage.

#### 10 NEW SECTION. Section 146: A new section is added to Chapter 17.110 Kitsap County

11 Code, "Definitions," as follows: 12

#### 17.110.696 13 Storage, outdoor.

- 14 "Storage, outdoor" means outdoor storage of products, supplies, and equipment. This 15 definition excludes hazardous materials storage, self-service storage, wrecking yards, and
- vehicle storage. 16

#### 17 Section 147: Kitsap County Code Section 17.110.697, "Streetscape," last amended by

- Ordinance 587-2020 is amended as follows: 18
- 19

#### 20 Streetscape Storage container. 17.110.697

- 21 "Streetscape" means the visual and functional supporting elements of a roadway design that
- provide aesthetic interest and comfort to the pedestrian. Street amenities serve to define the 22
- public space of a sidewalk as well as the adjacent roadway corridor. Pedestrian amenities 23 24 include pedestrian-oriented plazas, furniture, lighting, and art.
- 25 "Storage container" means any repository twenty-five feet or less in length commonly used for the transit and short-term storage of residential belongings. 26

#### 27 NEW SECTION. Section 148: A new section is added to Chapter 17.110 Kitsap County Code, "Definitions," as follows:

28 29

#### 17.110.698 Street.

- 30 31 "Street" means all roads, streets, highways, roadways, freeways, easements, and public 32 rights-of-way used for or designed for vehicular access or use including private roads serving or intended to serve five or more lots. Streets may also include provisions for public utilities, 33
- 34 pedestrian walkways, cut and fill slopes, vegetation, and storm drainage facilities.

#### 35 NEW SECTION. Section 149: A new section is added to Chapter 17.110 Kitsap County

36 Code, "Definitions," as follows: 37

#### 38 17.110.699 Streetscape.

- 39 "Streetscape" means the visual and functional supporting elements of a roadway design that 40 provide aesthetic interest and comfort to the pedestrian. Street amenities serve to define the 41 public space of a sidewalk as well as the adjacent roadway corridor. Pedestrian amenities
- 42 include pedestrian-oriented plazas, furniture, lighting, and art.

Section 150: Kitsap County Code Section 17.110.706, "Subarea plan," last amended by
 Ordinance 534-2016 is amended as follows:

-3 4

17.110.706 Subarea plan Stump grinding and firewood cutting.

- 5 "Subarea plan" means a detailed, local land use plan which is a subcomponent of the Kitsap
- 6 County Comprehensive Plan. A subarea plan contains specific policies, guidelines, and
- 7 criteria for a specific geographic area of Kitsap County. "Stump grinding and firewood
- 8 <u>cutting</u>" means any commercial operation that cuts, saws, chops, or grinds wood.

## 9 Section 151: Kitsap County Code Section 17.110.707, "(Repealed)\*," last amended by

10 Ordinance 570-2019 is amended as follows:

### 12 17.110.707 (Repealed)\* Subarea plan

- 13 "Subarea plan" means a detailed, local land use plan which is a subcomponent of the Kitsap
- 14 County Comprehensive Plan. A subarea plan contains specific policies, guidelines, and 15 criteria for a specific geographic area of Kitsen County
- 15 criteria for a specific geographic area of Kitsap County.

### 16 NEW SECTION. <u>Section 152;</u> A new section is added to Chapter 17.110 Kitsap County

- 17 **Code**, **"Definitions," as follows:**
- 18

11

- 19 **17.110.709** Temporary offices and model homes.
- "Temporary offices and model homes" means a structure designed to serve as a temporary
   office for supervision on a construction site, a temporary on-site real estate office, temporary
- business office in advance of a permanent facility construction, or a dwelling unit
- 23 temporarily used for display purposes as an example for dwelling units available for sale or
- 24 rental in a particular subdivision or residential development.

# 25 <u>Section 153</u>: Kitsap County Code Section 17.110.720, "Temporary use," last amended by 26 Ordinance 534-2016 is repealed.

- NEW SECTION. Section 154: A new section is added to Chapter 17.110 Kitsap County
   Code, "Definitions," as follows:
- 29

### 30 **17.110.717 Temporary use.**

- 31 "Temporary use" means a use which may occur on a lot on a seasonal basis or for a
- 32 prescribed period of time which usually would not exceed one year's duration.

### 33 NEW SECTION. <u>Section 155:</u> A new section is added to Chapter 17.110 Kitsap County

- 34 Code, "Definitions," as follows:35
- 36 **17.110.718 Top soil production.**
- 37 "Top soil production" means any commercial operation involving the production and sale of
  38 top soil in any form for use on property other than that on which the operation is located.

### 39 NEW SECTION. <u>Section 156:</u> A new section is added to Chapter 17.110 Kitsap County

#### 40 **Code**, **"Definitions," as follows:**

41

#### 1 **17.110.726** Transitory accommodations.

"Transitory accommodations" means shelters, as defined in Chapter 17.505, that are not
permanently attached to the ground, may easily be erected and dismantled or moved, and are
intended for temporary occupancy. Transitory accommodations also include all other
facilities specifically identified in chapter 17.505 'Transitory Accommodations'.

#### 6 NEW SECTION. <u>Section 157:</u> A new section is added to Chapter 17.110 Kitsap County 7 Code, "Definitions," as follows:

/ 8

9

#### **17.110.727** Transportation terminals, marine.

"Transportation terminals, marine" means a building, structure, or area that primarily
supports ancillary facilities for water-borne transportation (e.g. commuter ferries, water
taxies, hovercraft) or short-term excursions (e.g. charter boats, mini-cruises, sight-seeing,
gambling, dining, and entertainment on the water) including but not limited to: passenger
terminals and berthing areas, storage, employee or passenger parking, administrative
functions, ship servicing area, layover berths, fueling stations, and other boat or passenger

16 services.

#### 17 Section 158: Kitsap County Code Section 17.110.728, "Urban level of sanitary sewer

- 18 service" last amended by Ordinance 534-2016 is amended as follows:
- 19

## 2017.110.728Urban level of sanitary sewer serviceTransportation terminals, non-21marine.

## 22 "Urban level of sanitary sewer service" means those forms of wastewater service provision 23 within urban growth areas that serve urban levels of development, including, but not limited

- 24 to, connections to public sewer systems, membrane biofiltration reactor systems, large on-site
- 25 septic systems (LOSS), community sewage disposal systems, and existing properly
- 26 functioning on-site septic systems.
- 27 <u>"Transportation terminals, non-marine" means a building, structure, or area designed for</u>
- 28 persons changing transportation modes. This definition excludes marine transportation
   29 terminals.

### 30 NEW SECTION. Section 159: A new section is added to Chapter 17.110 Kitsap County

31 **Code, "Definitions," as follows:** 

## 3233 17.110.729 Transshipment facilities.

- 34 "Transshipment facilities" means a facility designed to transfer cargo from one ship or other
- 35 form of transport to another. Examples include, but are not limited to: docks, wharves,
- 36 marine rails, cranes, and barge facilities.

# Section 160: Kitsap County Code Section 17.110.730, "Use," last amended by Ordinance 534-2016 is repealed.

### 39 NEW SECTION. <u>Section 161:</u> A new section is added to Chapter 17.110 Kitsap County

- 40 **Code, "Definitions," as follows:**
- 41
- 42 **17.110.734** Urban level of sanitary sewer service.

- 1 "Urban level of sanitary sewer service" means those forms of wastewater service provision
- 2 within urban growth areas that serve urban levels of development, including, but not limited
- 3 to, connections to public sewer systems, membrane biofiltration reactor systems, large on-site
- 4 septic systems (LOSS), community sewage disposal systems, and existing properly
- 5 functioning on-site septic systems.

## NEW SECTION. Section 162: A new section is added to Chapter 17.110 Kitsap County Code, "Definitions," as follows:

- 7 8
- 9 **17.110.735** Urban port

"Urban Port" means a Port District with public taxing authority established under RCW
53.04.010 that is located within a designated unincorporated Urban Growth Area that

- 12 operates an existing marina and that owns, manages, and maintains properties that are
- 13 contiguous to or near the waterfront for the purposes of economic development.

## NEW SECTION. Section 163: A new section is added to Chapter 17.110 Kitsap County Code, "Definitions," as follows:

- 16 17 **17.110.736 Use.**
- "Use" means the nature of occupancy, type of activity or character and form ofimprovements to which land is devoted.

## NEW SECTION. Section 164: A new section is added to Chapter 17.110 Kitsap County Code, "Definitions," as follows:

21 22

#### 23 **17.110.737** Useable marijuana

"Useable marijuana" means dried marijuana flowers; it does not include marijuana-infused
products or marijuana concentrates. Where this definition conflicts with RCW 69.50.101, as
now or hereafter amended, that in state law shall govern.

## NEW SECTION. Section 165: A new section is added to Chapter 17.110 Kitsap County Code, "Definitions," as follows:

29

### 30 **17.110.742** Vocational school.

- 31 "Vocational school" means an institution providing instruction and training in a specific
   32 service, such as art, dance, driving, and music, or a specific trade, such as business, real
- 33 estate, travel, auto machinery repair, welding, and skill center.

## 34 NEW SECTION. <u>Section 166:</u> A new section is added to Chapter 17.110 Kitsap County

- 35 Code, "Definitions," as follows:
- 36

### 37 **17.110.743** Warehousing and distribution.

38 "Warehousing and distribution" means a facility where goods are received and/or stored for
 39 delivery to other firms or the final customer.

### 40 NEW SECTION. <u>Section 167:</u> A new section is added to Chapter 17.110 Kitsap County

41 **Code**, "**Definitions**," as follows:

### 2 17.110.762 Wetland mitigation bank.

3 "Wetland mitigation bank" means a site where wetlands are restored, created, enhanced or
4 preserved exclusively for the purpose of compensatory mitigation in advance of authorized
5 impacts to similar resources.

### 6 Section 168: Kitsap County Code Section 17.130.020, "Uses permitted and design

## 7 standards" for the Rural Residential zone, last amended by Ordinance 534-2016 is

#### 8 **amended as follows:**

#### 9 17.130.020 Uses permitted and design standards.

- 10 A. Uses Permitted. Section 17.410.042, Rural, resource, and urban residential zones use table<sub>7</sub>.
- 11 shall determine the allowed uses and permits required for parcels in the Rural Residential zone
- 12 except for parcels located within the boundary of the Port Gamble Redevelopment Plan approved
- 13 pursuant to Section 17.360C.030. These parcels shall refer to Appendix F to determine allowed

14 uses, permits required, and definitions; all other chapters of Kitsap County Code or an approved

- 15 development agreement not included in Appendix F shall still apply.
- 16 B. Design Standards: Section 17.420.052, Rural, resource, and urban residential zones density
- 17 and dimensions table.
- 18 1. Density;
- 19 2. Lot dimensions;
- 20 3. Lot coverage standards;
- 21 4. Height regulations;
- 5. Setbacks.
- 23 C. Chapter 17.105, Interpretations and Exceptions.
- 24 D. Chapter 17.440, Master Planning.
- E. Chapter 17.450, Performance Based Development.
- 26 F. Chapter 17.490, Off-Street Parking and Loading.
- 27 G. Chapter 17.500, Landscaping.
- 28 H. Chapter 17.510, Sign Code.
- 29 I. Chapter 17.580, Transfer of Development Rights.

### 30 Section 169: Kitsap County Code Section 17.150.020, "Uses permitted and design

standards" for the Rural Wooded zone, last amended by Ordinance 534-2016 is amended
 as follows:

### 33 17.150.020 Uses permitted and design standards.

- A. Uses Permitted. Section 17.410.042, Rural, resource, and urban residential zones use table-,
- 35 shall determine the allowed uses and permits required for parcels in the Rural Wooded zone
- 36 except for parcels located within the boundary of the Port Gamble Redevelopment Plan approved
- 37 pursuant to Section 17.360C.030. These parcels shall refer to Appendix F to determine allowed
- 38 uses, permits required, and definitions; all other chapters of Kitsap County Code or an approved
- 39 development agreement not included in Appendix F shall still apply.
- 40 B. Design Standards: Section 17.420.052, Rural, resource, and urban residential zones density
- 41 and dimensions table.
- 42 1. Density;
- 43 2. Lot dimensions;
- 44 3. Lot coverage standards;

#### 1 4. Height regulations;

- 2 5. Setbacks.
- 3 C. Chapter 17.105, Interpretations and Exceptions.
- 4 D. Chapter 17.440, Master Planning.
- 5 E. Chapter 17.450, Performance Based Development.
- 6 F. Chapter 17.490, Off-Street Parking and Loading.
- 7 G. Chapter 17.500, Landscaping.
- 8 H. Chapter 17.510, Sign Code.
- 9 I. Chapter 17.580, Transfer of Development Rights.

#### Section 170: Kitsap County Code Section 17.180.030, "Special provisions" for the Urban 10 11 **Restricted zone, last amended by Ordinance 534-2016 is amended as follows:**

- 12 **Special provisions.** 17.180.030
- 13 See Chapter 17.470, Multifamily Development - Design Criteria.
- 14 Reserved.

#### Section 171: Kitsap County Code Section 17.200.030, "Special provisions" for the Urban 15

- Low Residential zone, last amended by Ordinance 534-2016 is amended as follows: 16
- 17 **Special provisions.** 17.200.030
- For multifamily development, see Chapter 17.470, Multifamily Development Design Criteria. 18
- 19 All commercial or industrial development shall be located at an intersection that contains right-
- 20 of-way with a road classification of arterial to arterial or arterial to collector.

#### 21 Section 172: Kitsap County Code Section 17.210.030, "Special provisions" for the Urban

#### 22 Cluster Residential zone, last amended by Ordinance 534-2016 is amended as follows:

#### 23 **Special provisions.** 17.210.030

- 24 A. All development shall comply with the standards in the Kitsap County storm water
- 25 management ordinance, Title 12, and the Kitsap County critical areas ordinance, Title 19, as they now exist or are later amended, as well as all SEPA mitigation requirements. 26
- 27 B. For multifamily development, see Chapter 17.470, Multifamily Development - Design
- 28 Criteria. All commercial or industrial development shall be located at an intersection that contains
- 29 right-of-way with a roadway classification of arterial to arterial or arterial to collector.

#### 30 Section 173: Kitsap County Code Section 17.220.030, "Special provisions" for the Urban 31 Medium Residential zone, last amended by Ordinance 534-2016 is amended as follows:

- 32 17.220.030 **Special provisions.**
- 33 For multifamily development, see Chapter 17.470, Multifamily Development - Design Criteria.
- 34 Reserved.

#### 35 Section 174: Kitsap County Code Section 17.230.030, "Special provisions" for the Urban High Residential zone, last amended by Ordinance 534-2016 is amended as follows:

- 36
- 37 17.230.030 **Special provisions.**
- 38 A. For multifamily development, see Chapter 17.470, Multifamily Development – Design
- 39 Criteria.
- 40 For recreational open space provisions, see Section 17.450.040(C).

#### Section 175: Kitsap County Code Section 17.300.030, "Special provisions" for the Business 1 2 Center zone, last amended by Ordinance 534-2016, is amended as follows:

#### 3 17.300.030 Special provisions.

18

19

4 A. Site Landscaping and Design Plan. As a component of permit and/or land use review,

- 5 development within this zone shall be subject to review and approval by the director of a site
- 6 landscape and design plan based on conformance with Chapter 17.420, any design standards
- 7 associated with this zone and/or design standards associated with a particular subarea, whichever
- 8 is most restrictive. In addition to these requirements, the following shall apply: 9
  - 1. All required landscaping shall be installed prior to occupancy.
- 10 2. Required rear and side yard setback areas abutting a residential zone shall provide and maintain a dense evergreen screening buffer which attains a mature height of at least 11 12 eleven feet, or other screening measure as approved by the director.
- 13 3. Required setback areas adjacent to streets and those abutting a residential zone shall be 14 continuously maintained in plantings, with such live ground cover and trees or shrubs established and maintained in a manner providing a park-like character to the property. 15
- 4. Areas which are to be maintained in their natural setting shall be so designated on a 16 17 landscape plan, and subject to the review and approval of the director.
  - 5. All mechanical, heating, and ventilating equipment shall be visually screened whether on grade or building mounted.
- 20 6. Fences, walls and hedges will be allowed inside of a boundary planting screen where it is necessary to protect property of the industry or business concerned; or to protect the 21 public from a dangerous condition. Fences may not be located in or adjacent to a required 22 23 yard adjacent to a public right-of-way.

24 B. Performance Standards. No land or structure shall be used or occupied within this zone unless 25 there is compliance with the following minimum performance standards:

- 26 1. Maximum permissible noise levels shall be in compliance with the Kitsap County noise 27 ordinance.
- 28 2. Vibration, other than that caused by highway vehicles, trains, and aircraft, which is discernible without instruments at the property line of the use concerned is prohibited. 29
- 30 3. Smoke and Particulate Matter. Air emissions must meet standards approved by the Puget 31 Sound Air Pollution Control Authority.
- 32 4. Odors. The emission of noxious gases or matter in such quantities as to be readily 33 detectable at any point beyond the property line of the use causing such odors is 34 prohibited.
- 35 5. Heat and Glare. Except for exterior lighting, operations producing heat and glare shall be conducted within an enclosed building. Exterior lighting shall be designed to shield 36 surrounding streets and land uses from nuisance and glare. 37
- 38 C. Administration. As a condition for the granting of a building permit and/or site plan approval,
- 39 at the request of the director, information sufficient to determine the degree of compliance with
- 40 the standards in this title shall be furnished by the applicant. Such request may include
- 41 continuous records of operation, for periodic checks to assure maintenance of standards or for
- 42 special surveys. Maximum permissible noise levels shall be in compliance with the Kitsap
- County noise ordinance. 43

#### 44 D. Uses marked as permitted in Section 17.410.044 are permitted only if consistent with an

approved master plan pursuant to Chapter 17.440. Where a master plan is optional and the 45

applicant chooses not to develop one, all uses shown as permitted require an administrative 1 2 conditional use permit (ACUP). 3 E. All business, service repair, processing, storage, or merchandise display on property abutting 4 or across the street from a lot in any residential zone shall be conducted wholly within an 5 enclosed building unless screened from the residential zone by a sight-obscuring fence or wall. Section 176: Kitsap County Code Section 17.320.030, "Special provisions" for the 6 7 Industrial zone, last amended by Ordinance 534-2016 is amended as follows: 8 17.320.030 Special provisions. 9 A. For properties with an approved master plan, all uses requiring a conditional use permit (CUP) or administrative conditional use permit (ACUP) will be considered permitted uses. 10 B. All business, service repair, processing, storage, or merchandise display on property abutting 11 12 or across the street from a lot in any residential zone shall be conducted wholly within an 13 enclosed building unless screened from the residential zone by a sight-obscuring fence or wall. C. In any industrial zone, an industrial park, as further described, may be permitted. An 14 industrial park is intended to provide centers or clusters of not less than twenty acres for most 15 16 manufacturing and industrial uses under controls which will minimize the effect of such industries on nearby uses. Industrial parks are intended to encourage industrial activities to occur 17 18 within a park-like environment. Any use permitted outright in industrial zones or by conditional 19 use review when located in an industrial park is subject to the following provisions: 20 A1. Lot Requirements. 21 1a. Lot area: none. 22 2b. Lot width: none. 23 3c. Lot Depth. Minimum lot depth shall be two hundred feet. B2. Lot Setback. Minimum lot setback shall be one hundred feet for any yard abutting a 24 25 residential zone, unless berming and landscaping approved by the director is provided which will effectively screen and buffer the industrial activities from the residential zone 26 27 which it abuts; in which case, the minimum setback shall be fifty feet. 28 1a. Front Yard. Minimum front yard setback shall be forty feet. 29 2b. Side Yard. Minimum side yard setback shall be twenty-five feet. 30 3c. Rear Yard. Minimum rear yard setback shall be twenty feet. 31 C3. Lot Coverage. Maximum lot coverage by buildings shall be consistent with provisions 32 set forth in Section 17.420.054, Commercial, industrial, and parks zones density and 33 dimensions table. 34 La. No service roads, spur tracks, hard stands, or outside storage areas shall be permitted 35 within required yard areas adjacent to residential zones. 2b. No yards are required at points where side or rear yards abut a railroad right-of-way or 36 spur track. 37 38 D4. Fences, walls and hedges will be allowed inside of a boundary planting screen where it 39 is necessary to protect property of the industry concerned, or to protect the public from a 40 dangerous condition with no fence being constructed in a required yard adjacent to public 41 right-of-way. E5. Off-street parking and loading shall be provided as required by Chapter 17.490. No off-42 street parking or loading shall be allowed within fifty feet of an adjacent residential zone, 43 44 unless the director finds that a buffer will exist that effectively screens the parking and loading from the adjacent residential zone, in which case, no off-street parking or loading 45

1/19/2022 Ordinance - Zoning Use Table Update

1	shall be allowed within thirty feet of an adjacent residential zone. Off-street parking or
2	loading may be permitted within the side yard but not within a required front yard area.
3	F6. Site Landscaping and Design Plan. As a component of land use review, development
4	within this zone shall be subject to review and approval by the director of a site landscape
5	and design plan. In addition to the requirements of Chapter 17.500 and any required
6	design standards for the area, the following requirements shall apply:
7	1a. All required landscaping shall be installed prior to occupancy.
8	2b. Required rear and side yard setback areas abutting a residential zone shall provide and
9	maintain a dense evergreen buffer which attains a mature height of at least eleven feet,
10	or other screening measure as may be prescribed by the director.
11	3c. Areas which are to be maintained shall be so designated on a landscape plan and
12	subject to the review and approval of the director.
13	4d. All mechanical, heating and ventilating equipment shall be visually screened.
14	G7. Performance Standards. No land or structure shall be used or occupied within this zone
15	unless there is compliance with the following minimum performance standards:
16	1a. Maximum permissible noise levels shall be in compliance with the Kitsap County
17	noise ordinance.
18	2b. Vibration other than that caused by highway vehicles, trains, and aircraft which is
19	discernible without instruments at the property line of the use concerned is prohibited.
20	3c. Air emissions (smoke and particulate matter) must be approved by the Puget Sound
21	Air Pollution Control Authority.
22	4 <u>d.</u> The emission of noxious gases (odors) or matter in such quantities as to be readily
23	detectable at any point beyond the property line of the use causing such odors is
24	prohibited.
25	5e. Heat and Glare. Except for exterior lighting, operations producing heat and glare shall
26	be conducted within an enclosed building. Exterior lighting shall be designed to shield
27	surrounding streets and land uses from nuisance and glare.
28	H8. Administration. As a condition for the granting of a building permit and/or site plan
29	approval, at the request of the director, information sufficient to determine the degree of
30	compliance with the standards in this title shall be furnished by the applicant. Such
31	request may include continuous records of operation, for periodic checks to assure
32	maintenance of standards or for special surveys.
33	Section 177: Kitsap County Code Section 17.330.030, "Special provisions" for the Rural
33 34	Industrial zone, last amended by Ordinance 534-2016, is amended as follows:
35	17.330.030 Special provisions.
36	A. All business, service repair, processing, storage, or merchandise display on property abutting
37	or across the street from a lot in any residential zone shall be conducted wholly within an
38	enclosed building unless screened from the residential zone by a sight-obscuring fence or wall.
39 40	<u>B</u> . In any industrial zone, an industrial park, as further described, may be permitted. An $\frac{1}{100}$
40 41	industrial park is intended to provide centers or clusters of not less than twenty acres for most manufacturing and industrial uses under controls which will minimize the affect of such
41 42	manufacturing and industrial uses under controls which will minimize the effect of such industrial activities to occur
42 43	industries on nearby uses. Industrial parks are intended to encourage industrial activities to occur within a park-like environment. Any use permitted outright in industrial zones or by conditional
43	use review when located in an industrial park is subject to the following requirements provisions:
44	A Let Requirements

| 44 45 A. Lot Requirements.

1	
1	1. Lot Setback. Minimum lot setback shall be one hundred feet for any yard abutting a
2	residential zone, unless berming and landscaping approved by the director is provided
3	which will effectively screen and buffer the industrial activities from the residential zone
4	which it abuts; in which case, the minimum setback shall be fifty feet.
5	a. Front Yard. Minimum front yard setback shall be forty feet.
6	b. Side Yard. Minimum side yard setback shall be twenty-five feet.
7	c. Rear Yard. Minimum rear yard setback shall be twenty feet.
8	2. Lot Coverage. Maximum lot coverage by buildings shall be consistent with provisions set
9	forth in Section 17.420.054, Commercial, industrial, and parks zones density and
10	dimensions table.
11	a. No service roads, spur tracks, hard stands, or outside storage areas shall be permitted
12	within required yard areas adjacent to residential zones.
13	b. No yards are required at points where side or rear yards abut a railroad right-of-way or
14	spur track.
15	3. Fences, walls and hedges will be allowed inside of a boundary planting screen where it is
16	necessary to protect property of the industry concerned, or to protect the public from a
10	dangerous condition with no fence being constructed in a required yard adjacent to public
18	right-of-way.
18	
	4. Signs shall be permitted according to the provisions of Chapter 17.510.
20	5. Off-street parking and loading shall be provided as required by Chapter 17.490. In
21	addition, no off-street parking or loading shall be allowed within fifty feet of an adjacent
22	residential zone, unless the director finds that a buffer will exist that effectively screens
23	the parking and loading from the adjacent residential zone, in which case, no off-street
24	parking or loading shall be allowed within thirty feet of an adjacent residential zone. Off-
25	street parking or loading may be permitted within the side yard but not within a required
26	front yard area. Off-street loading shall not be permitted in a required side or rear yard
27	setback abutting a residential zone. No off-street loading may be permitted within fifty
28	feet of a public right-of-way or access easement.
29	6. Site Landscaping and Design Plan. As a component of land use review, development
30	within this zone shall be subject to review and approval by the director of a site landscape
31	and design plan. In addition to the requirements of Chapter 17.500 and any required
32	design standards for the area, the following requirements shall apply:
33	a. All required landscaping shall be installed prior to occupancy.
34	b. Required rear and side yard setback areas abutting a residential zone shall provide and
35	maintain a dense evergreen buffer which attains a mature height of at least eleven feet,
36	or other screening measure as may be prescribed by the director.
37	c. Areas which are to be maintained shall be so designated on a landscape plan, and
38	subject to the review and approval of the director.
39	d. All mechanical, heating and ventilating equipment shall be visually screened.
40	7. Performance Standards. No land or structure shall be used or occupied within this zone
41	unless there is compliance with the following minimum performance standards:
42	a. Maximum permissible noise levels shall be in compliance with the Kitsap County
43	noise ordinance.
44	b. Vibration other than that caused by highway vehicles, trains, and aircraft which is
45	discernible without instruments at the property line of the use concerned is prohibited.
15	ascernible whilout instruments at the property line of the use concerned is promoted.

- c. Air emissions (smoke and particulate matter) must be approved by the Puget Sound Air Pollution Control Authority.
- d. The emission of noxious gases (odors) or matter in such quantities as to be readily detectable at any point beyond the property line of the use causing such odors is prohibited.
- e. Heat and Glare. Except for exterior lighting, operations producing heat and glare shall be conducted within an enclosed building. Exterior lighting shall be designed to shield surrounding streets and land uses from nuisance and glare.
- 8. Administration. As a condition for the granting of a building permit and/or site plan
  approval, at the request of the director, information sufficient to determine the degree of
  compliance with the standards in this title shall be furnished by the applicant. Such
  request may include continuous records of operation, for periodic checks to assure
  maintenance of standards or for special surveys.

### 14 <u>Section 178:</u> Kitsap County Code Section 17.360C.025, "Uses permitted and design

standards" for the Port Gamble Rural Historic Town, last amended by Ordinance 586 2020, is amended as follows:

## 17 **17.360C.025** Uses permitted and design standards.

- 18 A. Uses Permitted. Section 17.410.046, Limited areas of more intensive rural development
- 19 (LAMIRD) zones use table, except for parcels located within the boundary of the Port Gamble
- 20 Redevelopment Plan approved pursuant to Section 17.360C.030 shall refer to Appendix F to
- 21 determine allowed uses, permits required, and definitions. All development of these uses must
- 22 be consistent with town development standards pursuant to Section 17.360C.020. All other
- 23 chapters of Kitsap County Code or an approved development agreement not included in
- 24 Appendix F shall still apply.
- 25 B. Design Standards: Section 17.420.052, Rural, resource, and urban residential zones density
- and dimensions table.
- 27 1. Density;

1

2

3

4

5

6

7

8

- 28 2. Lot dimensions;
- 29 3. Lot coverage standards;
- 30 4. Height regulations;
  - 5. Setbacks.
- 32 C. Chapter 17.105, Interpretations and Exceptions.
- 33 D. Chapter 17.440, Master Planning.
- E. Chapter 17.450, Performance Based Development.
- 35 F. Chapter 17.490, Off-Street Parking and Loading.
- 36 G. Chapter 17.500, Landscaping.
- 37 H. Chapter 17.510, Sign Code.
- 38 I. Chapter 17.580, Transfer of Development Rights.

### 39 Section 179: Kitsap County Code Section 17.410.030 "Interpretation of tables", last

#### 40 **amended by Ordinance 534-2016 is amended as follows:**

41

31

#### 42 **17.410.030** Interpretation of tables.

- 43 A. Legend. The following letters <u>and symbols</u> have the following meanings when they appear in
- 44 the box at the intersection of the column and the row:

Р	Permitted Use
ACUP	Administrative Conditional Use Permit
С	Hearing Examiner Conditional Use Permit
PBD	Performance Based Development
	Prohibited Use
R	Reserved

1

3 B. Permit review requirements. Multiple letters or symbols in a cell, or a small number

4 (subscript) in a cell, indicate a different level of permit review may be required for uses in

5 specific zones. Those additional requirements can be found in Chapter 17.415 or in the special

6 provisions of a zone chapter. All applicable requirements shall govern a use whether specifically

7 identified in this chapter or not.

8 B.C. Additional Use-Related Conditions. The small numbers (subscript) in a cell indicate

9 additional requirements or detailed information for uses in specific zones. Those additional

10 requirements can be found in the table footnotes in Section 17.410.050. Additional requirements

11 for each use can also be found in Chapter 17.415 or in the special provisions section of the zone

12 <u>chapter for which the use is proposed.</u> All applicable requirements shall govern a use whether

13 specifically identified in this chapter or not.

14 C.D. Unclassified Uses. Except as provided in Section 17.100.040, Allowed uses, if a use is

15 not listed in the use column, the use is prohibited in that designation.

Sectio	on 180: Kitsap County Co	de Sectio	n 17.410.04	42, "Rura	al, resourc	ce, urban	residentia	al zones u	se table,	'last ame	nded by Or	dinance 58	6-2020 is repealed and rep
Comj	prehensive Plan Land Use Designation	Rural Residential	Rural Protection	Rural Wooded	Forest Resource Lands	Mineral Resource Overlay		Urban Low	Density Residential		Urban Medium Density Residential	Urban High Density Residential	
	Zoning Classification (1)(3)(4)→		RP	<b>RW</b> (2)	FRL	MRO	UR (5)	GB (5)	UL (5)	UCR (5)	UM (5)	UH (5)	
C	ategorical Use (1)(3)(4) $\checkmark$		<u>17.140</u>	<u>17.150</u>	<u>17.160</u>	<u>17.170</u>	17.180	<u>17.190</u>	<u>17.200</u>	<u>17.210</u>	17.220	<u>17.230</u>	Definition $igvee$
	RESIDENTIAL USES				r					-			
100	Accessory dwelling unit, attached	Р	Р	Р			Р	Р	Р	Р	Р		17.110.017 Accessory dwaattached.
102	Accessory dwelling unit, detached	C	С	С			Р	Р	Р	Р	Р		17.110.020 Accessory dw detached.
104	Caretaker dwelling					Р							17.110.150 Caretaker dwe
106	Guest house	Р	Р	Р			Р	Р	Р	Р	Р		17.110.317 Guest house.
7	Dwelling, family living												
108	Cottage housing development						ACUP	ACUP	Р	Р	Р	Р	17.110.196 Cottage housin development.
110	Duplex	Р	Р	Р	Р		Р	Р	Р	Р	Р	Р	17.110.245 Duplex.
112	Manufactured/mobile/RV /park- model/tiny home park	C	С	C			ACUP	ACUP	ACUP	ACUP	ACUP	ACUP	17.110.467 Manufactured/mobile/RV/ model/tiny home park.
114	Mobile home	P	Р	Р	Р	Р	Р	Р	Р	Р	Р		17.110.490 Mobile home.
116	Multiple family						 ACUP	ACUP	Р	Р	Р	Р	17.110.250 Multiple-fami
118	Single-family attached	C	С		C		Р	Р	Р	Р	Р	Р	17.110.682 Single-family
120	Single-family detached (includes manufactured homes)	P	Р	Р	C		Р	Р	Р	Р	Р	Р	17.110.683 Dwelling, sing detached. 17.110.470 Manufactured

1 Section 180: Kitsap County Code Section 17.410.042, "Rural, resource, urban residential zones use table," last amended by Ordinance 586-2020 is repealed and replaced as follows:

### Categorical Use Standards ♥ L 17.415.010 Accessory Dwelling Unit welling unit, (ADU) located in an Urban Growth Area. 17.415.015 Accessory Dwelling Unit (ADU) located outside an Urban Growth Area. lwelling unit, 17.415.010 Accessory Dwelling Unit (ADU) located in an Urban Growth Area. 17.415.015 Accessory Dwelling Unit (ADU) located outside an Urban Growth Area. welling. 17.415.100 Caretaker. 17.415.260 Guest house. 17.415.135 Cottage housing sing development. 17.415.160 Duplex. 17.415.305 Manufactured/mobile/RV/park-V/parkmodel/tiny home park. 17.415.360 Mobile home. le. 17.415.365 Multiple family. mily. 17.415.495 Single-family attached ly attached. dwelling. 17.415.500 Single-family detached ingle-family dwelling (includes manufactured ed home. homes).

Comj	Comprehensive Plan Land Use Designation Zoning Classification		Residential Rural Protection		Forest Resource Lands	Mineral Resource Overlay		Urban Low	Density Residential		Urban Medium Density Residential	Urban High Density Residential		
	Zoning Classification (1)(3)(4)→	RR (2)	RP	<b>RW</b> (2)	FRL	MRO	UR (5)	GB (5)	UL (5)	UCR (5)	UM (5)	UH (5)		
С	ategorical Use (1)(3)(4) <b>V</b>		<u>17.140</u>	<u>17.150</u>	<u>17.160</u>	<u>17.170</u>	<u>17.180</u>	<u>17.190</u>	17.200	<u>17.210</u>	17.220	17.230	Definition $ ellebox$	Categorical Use Standards 🗸
	Dwelling, group living													
122	Adult family home	Р	Р	Р			Р	Р	Р	Р	Р	Р	17.110.045 Adult family home.	17.415.030 Adult family home.
124	Group Living (1 to 6 rooms)						Р	Р	Р	Р	Р	Р	17.110.318 Group living	17.415.250 Group Living (1 to 6 rooms)
126	Group Living (7 or more rooms)						ACUP	ACUP	ACUP	ACUP	Р	Р	17.110.318 Group living.	17.415.255 Group Living (7 or more rooms)
128	Permanent transitory accommodations, small, large, safe parks, and indoor	ACUP	ACUP	ACUP	ACUP	ACUP	ACUP	ACUP	ACUP	ACUP	ACUP	ACUP	17.110.726 Transitory accommodations.	17.415.550 Transitory accommodations
	Other Residential Uses													
130	Bed and breakfast house, 1-4 rooms	ACUP	ACUP	ACUP			ACUP	ACUP	ACUP	Р	ACUP		17.110.105 Bed and breakfast house.	17.415.080 Bed and breakfast house.
132	Bed and breakfast house, 5 or more rooms or serves meals to non-overnight guests	C	С	С			С	С	С	С	С		17.110.105 Bed and breakfast house.	17.415.080 Bed and breakfast house.
134	Home business, incidental	Р	Р	Р	Р		Р	Р	Р	Р	Р	Р	17.110.345 Home business.	17.415.275 Home business.
136	Home business, minor	Р	Р	Р	Р		Р	Р	Р	Р	Р	Р	17.110.345 Home business.	17.415.275 Home business.
138	Home business, moderate	ACUP	ACUP	ACUP	ACUP		Р	Р	Р	Р	Р	Р	17.110.345 Home business.	17.415.275 Home business.
140	Vacation rentals, 1-4 rooms	ACUP	ACUP	ACUP			ACUP	ACUP	ACUP	Р	ACUP		17.110.738 Vacation rental.	17.415.570 Vacation rentals.
142	Vacation rentals, 5 or more rooms	C	С	С			С	С	С	С	С		17.110.738 Vacation rental.	17.415.570 Vacation rentals.
-	COMMERCIAL USES													
	Hotels or Hospitality													
200	Adult entertainment												17.110.043 Adult entertainment.	17.415.025 Adult Entertainment.
202	Conference center												17.110.177 Conference center.	17.415.125 Conference center.

Com	prehensive Plan Land Use Designation	Rural Residential	Rural Protection	Rural Wooded	Forest Resource Lands	Mineral Resource Overlay		Urban Low	Density Residential		Urban Medium Density Residential	Urban High Density Residential		
C	Zoning Classification (1)(3)(4)→ ategorical Use (1)(3)(4) ↓	RR (2) 17.130	RP 17.140	RW (2) 17.150	FRL 17.160	MRO 17.170	UR (5) 17.180	GB (5) 17.190	UL (5) 17.200	UCR (5) 17.210	UM (5) 17.220	UH (5) 17.230	Definition <b>V</b>	Categorical Use Standards <b>V</b>
204	Drinking establishments		-								ACUP	ACUP	17.110.229 Drinking establishments.	17.415.155 Drinking establishments.
206	Espresso stands											Р	17.110.267 Espresso stands.	17.415.190 Espresso stands.
208	Event facility	С	С										17.110.269 Event facility	17.415.185 Event facility.
210	Hotel/motel												17.110.361 Hotel/motel.	17.415.285 Hotel/motel.
212	Resort												17.110.661 Resort.	17.415.440 Resort.
214	Restaurants, with drive- thru service										С	С	17.110.662 Restaurant, with drive- thru service.	17.415.445 Restaurant, with drive- through service.
216	Restaurants, without drive-thru service								С	С	ACUP	ACUP	17.110.663 Restaurant, without drive- thru service.	17.415.450 Restaurants, without drive-through service.
1	Retail									_				
218	Auction house												17.110.091 Auction house.	17.415.055 Auction house.
220	Automobile, mobile home, recreational vehicle, or boat sales												17.110.096 Automobile, recreational vehicle or boat sales.	17.415.060 Automobile, mobile home, recreational vehicle, or boat sales.
222	Automobile, recreational vehicle or boat rentals												17.110.650 Recreational vehicle.	17.415.065 Automobile, recreational vehicle or boat rentals.
224	Equipment sales, rentals and repair, heavy												17.110.263 Equipment sales, rentals and repair, heavy.	17.415.175 Equipment sales, rentals and repair, heavy.
226	Equipment sales, rentals and repair, light												17.110.264 Equipment sales, rentals and repair, light.	17.415.180 Equipment sales, rentals and repair, light.
228	Equipment sales, rentals and repair, recreational									ACUP	ACUP	ACUP	17.110.266 Equipment sales, rentals and repair, recreational	17.415.185 Equipment sales, rentals and repair, recreational.
230	Fuel or charging station, with convenience store												17.110.292 Fuel or charging station, with convenience store.	17.415.220 Fuel or charging stations.
232	Fuel or charging station, without convenience store												17.110.293 Fuel or charging station, without convenience store.	17.415.220 Fuel or charging stations.
234	General retail merchandise stores – less than 4,000 s.f.								С	С	ACUP	Р	17.110.301 General retail merchandise stores.	17.415.235 General retail merchandise stores.

Comj	Comprehensive Plan Land Use Designation Zoning Classification		Ru Resida Prote Ru Woo For For Reso Min					Urban Low	Density Residential		Urban Medium Density Residential	Urban High Density Residential		
	Zoning Classification (1)(3)(4)→	RR (2)	RP	<b>RW</b> (2)	FRL	MRO	UR         GB         UL         UCR           (5)         (5)         (5)         (5)           17         190         17         200         17         210		UM (5)	UH (5)				
	ategorical Use (1)(3)(4)	<u>17.130</u>	<u>17.140</u>	<u>17.150</u>	<u>17.160</u>	<u>17.170</u>	<u>17.180</u>	<u>17.190</u>	<u>17.200</u>	<u>17.210</u>	<u>17.220</u>	<u>17.230</u>	Definition <b>V</b>	Categorical Use Standards V
236	General retail merchandise stores – 4,000 to 9,999 s.f.										С	ACUP	17.110.301 General retail merchandise stores.	17.415.235 General retail merchandise stores.
238	General retail merchandise stores – 10,000 to 15,000 s.f.	-		-							-		17.110.301 General retail merchandise stores.	17.415.235 General retail merchandise stores.
240	General retail merchandise stores – 15,001 to 24,999 s.f.	-											17.110.301 General retail merchandise stores.	17.415.235 General retail merchandise stores.
242	General retail merchandise stores – 25,000 s.f. or greater										-		17.110.301 General retail merchandise stores.	17.415.235 General retail merchandise stores.
244	Lumber and bulky building material sales												17.110.464 Lumber and bulky building material sales.	17.415.300 Lumber and bulky building material sales.
246	Marijuana retailer												17.110.478 Marijuana retailer.	17.415.345 Marijuana retailer
248	Nursery, retail	С	С										17.110.520 Nursery, retail.	17.415.370 Nursery, retail.
250	Nursery, wholesale	Р	Р	Р		Р							17.110.525 Nursery, wholesale.	17.415.375 Nursery, wholesale
1	Offices and Services			4										
254	Automobile or recreational vehicle repair												17.110.094 Automobile or recreational vehicle repair.	17.415.070 Automobile or recreational vehicle repair.
256	Car washes												17.110.149 Car washes.	17.415.095 Car washes.
258	Clinic										ACUP	ACUP	17.110.164 Clinic.	17.415.110 Clinic.
260	Day-care center	С	С				ACUP	ACUP	ACUP	ACUP	Р	Р	17.110.200 Day-care center.	17.415.140 Day-care center.
262	Day-care center, home- based	Р	Р				Р	Р	Р	Р	Р	Р	17.110.205 Day-care center, home based.	17.415.145 Day-care center, home based.
264	Dispatch facility												17.110.226 Dispatch facility.	17.415.150 Dispatch facility.
266	Fitness center								ACUP	ACUP	ACUP	ACUP	17.110.278 Fitness center.	17.415.200 Fitness center.
268	General office and management services – less than 4,000 s.f.	-					-		С	С	ACUP	Р	17.110.302 General office and management services.	17.415.230 General office and management services.

Com	prehensive Plan Land Use Designation	Ru Reside Ru Prote Ru Woo Woo Reso Reso Ove					Urban Low	Density Residential		Urban Medium Density Residential	Urban High Density Residential			
	Zoning Classification (1)(3)(4)→ ategorical Use (1)(3)(4) ↓	RR (2) 17.130	RP 17.140	RW (2) 17.150	FRL 17.160	MRO 17.170	UR (5) 17.180	GB (5) 17.190	UL (5) 17.200	UCR (5) 17.210	UM (5) 17.220	UH (5) 17.230	Definition <b>V</b>	Categorical Use Standards <b>V</b>
270	General office and management services – 4,000 to 9,999 s.f.										C	ACUP	17.110.302 General office and management services.	17.415.230 General office and management services.
272	General office and management services – 10,000 s.f. or greater										-	ACUP	17.110.302 General office and management services.	17.415.230 General office and management services.
274	Kennels or pet day-cares	С	С										17.110.375 Kennel.	17.415.290 Kennels or pet day-cares.
276	Kennels, hobby	Р	Р	Р			 P	Р	Р	Р	Р		17.110.380 Kennel, hobby.	17.415.295 Kennels, hobby.
278	Off-street parking facilities												17.110.531 Off-street parking facilities.	17.415.380 Off-street parking facilities.
280	Off-street parking facilities, structured												17.110.532 Off-street parking facilities, structured.	17.415.385 Off-street parking facilities, structured.
282	Personal services								С	С	ACUP	Р	17.110.583 Personal services.	17.415.390 Personal services.
284	Research laboratory, less than 4,000 s.f.												17.110.658 Research laboratory.	17.415.425 Research laboratory, less than 4,000 s.f.
286	Research laboratory, 4,000 to 9,999 s.f.												17.110. 658 Research laboratory.	17.415.430 Research laboratory, 4,000 to 9,999 s.f.
288	Research laboratory, 10,000 s.f. or greater												17.110. 658 Research laboratory.	17.415.435 Research laboratory, 10,000 s.f. or greater.
290	Tourism facilities, including outfitter and guide facilities													17.415.540 Tourism facilities, including outfitter and guide facilities.
292	Tourism facilities, including seaplane and tour boat terminals													17.415.545 Tourism facilities, including seaplane and tour boat terminals.
294	Veterinary clinics/animal hospitals/wildlife shelters	С	С			ł					ACUP	ACUP	17.110.740 Veterinary clinic. 17.110.763 Wildlife shelter.	17.415.575 Veterinary clinics/animal hospitals/wildlife shelter.
	Other Commercial Uses													
296	Shared work/maker space						С	С	С	C	С	С	17.110.674 Shared work/maker space.	17.415.475 Shared work/maker space.

Comŗ	Comprehensive Plan Land Use Designation Zoning Classification		Rural Protection	Rural Wooded	Forest Resource Lands	Mineral Resource Overlay		Urban Low	Density Residential		Urban Medium Density Residential	Urban High Density Residential		
	Zoning Classification (1)(3)(4)→	<b>RR</b> (2)	RP	<b>RW</b> (2)	FRL	MRO	UR (5)	GB (5)	UL (5)	UCR (5)	UM (5)	UH (5)		
C	ategorical Use (1)(3)(4) $\checkmark$	<u>17.130</u>	<u>17.140</u>	<u>17.150</u>	<u>17.160</u>	<u>17.170</u>	<u>17.180</u>	<u>17.190</u>	<u>17.200</u>	<u>17.210</u>	<u>17.220</u>	17.230	Definition $ ellebel{eq:Definition}$	Categorical Use Standards V
	RECREATIONAL/ CULTURAL USES													
300	Arboreta, botanical garden						С	С					17.110.086 Aquarium, arboretum, botanical garden, zoo.	17.415.050 Arboreta, botanical gardens
302	Campground	C	С	С			С	С	C	С			17.110.147 Campground.	17.415.090 Campground
304	Club	ACUP	С				С	С	C	С	ACUP	ACUP	17.110.165 Club.	17.415.115 Club.
306	Entertainment facility, indoor										ACUP	ACUP	17.110.261 Entertainment facility, indoor.	17.415.165 Entertainment facility, indoor.
308	Entertainment facility, outdoor											С	17.110.262 Entertainment facility, outdoor.	17.415.170 Entertainment facility, outdoor.
310	Golf courses	С	С				 C	С	C	С			17.110.303 Golf course.	17.415.240 Golf courses.
312	Marinas						 C	С	C	С	С	С	17.110.480 Marina.	17.415.350 Marinas.
314	Marina support services												17.110.482 Marina support services.	17.415.355 Marina support service
316	Parks and open space	Р	Р	Р	Р		Р	Р	Р	Р	Р	Р	17.110.535 Open space.	
318	Race track			C	С								17.110.644 Race track.	17.415.405 Race track
	Recreational facilities, indoor	С	С	С			С	С	ACUP	ACUP	ACUP	ACUP	17.110.647 Recreational facility, indoor.	17.415.410 Recreational facilities, indoor.
	Recreational facilities, outdoor	ACUP	ACUP	C			С	С	C	С	С	С	17.110.648 Recreational facility, outdoor.	17.415.415 Recreational facilities, outdoor.
	Shooting/gun facility, indoor	С	С	С									17.110.678 Shooting/gun facility, indoor.	17.415.485 Shooting/gun facility, indoor.
	Shooting/gun facility, outdoor	С	С	С									17.110.679 Shooting/gun facility, outdoor.	17.415.490 Shooting/gun facility, outdoor.
328	Zoo, aquarium												17.110.086 Aquarium, arboretum, botanical garden, zoo.	17.415.595 Zoo, aquarium

Comj	prehensive Plan Land Use Designation	Rural Residential	Rural Protection	Rural Wooded	Forest Resource Lands	Mineral Resource Overlay		Urban Low	<b>Density</b> <b>Residential</b>		Urban Medium Density Residential	Urban High Density Residential		
C	Zoning Classification (1)(3)(4)→ ategorical Use (1)(3)(4) ↓	RR (2) 17.130	RP 17.140	RW (2) 17.150	FRL 17.160	MRO	UR (5) 17.180	GB (5)	UL (5)	UCR (5) 17.210	UM (5) 17.220	UH (5) 17.230	Definition <b>V</b>	Categorical Use Standards <b>V</b>
-	Government/public structures	ACUP	ACUP			<u>17.170</u> 	ACUP	<u>17.190</u> ACUP	17.200 ACUP	ACUP	ACUP	ACUP	17.110.304 Government/public structures.	17.415.245 Government/public structures.
402	High-risk secured facility												17.110.335 High-risk secured facility.	17.415.270 High-risk secured facilities.
404	Hospital											С	17.110.360 Hospital.	17.415.280 Hospital.
406	Places of worship	С	С				ACUP	ACUP	ACUP	ACUP	ACUP	ACUP	17.110.600 Places of worship.	17.415.395 Places of worship.
408	Public facilities (greater than 300 square feet).	ACUP	ACUP	ACUP	ACUP	ACUP	ACUP	ACUP	ACUP	ACUP	ACUP	ACUP	17.110.640 Public facilities.	17.415.400 Public facilities.
409	Public facilities (300 square feet or less).	Р	Р	Р	Р	Р	Р	Р	Р	Р	Р	Р	17.110.640 Public facilities.	17.415.400 Public facilities.
410	School, elementary and middle school/junior high	С	С				ACUP	ACUP	ACUP	ACUP	ACUP	ACUP	17.110.670 School, elementary and middle school/junior high.	17.415.460 School, elementary, middle school, or junior high.
412	School, high school	С	С				ACUP	ACUP	ACUP	ACUP	ACUP	ACUP	17.110.670 School, high school.	17.415.465 School, high school.
414	School, college/vocational – less than 8,000 s.f.	С					ACUP	ACUP	ACUP	ACUP	ACUP	ACUP	17.110.670 School, college/ vocational school	17.415.120 College/vocational school.
416	School, college/vocational school – 8,000 s.f. or greater	С								-			17.110.670 School, college/vocational school.	17.415.120 College/vocational school.
418	Secure community transition facility												17.110.671 Secure community transition facility.	17.415.470 Secure community transition facility.
420	Transportation terminals, marine						ACUP	ACUP	ACUP	ACUP	ACUP	ACUP	17.110.727 Transportation terminals, marine.	17.415.555 Transportation terminals, marine
422	Transportation terminals, non-marine								С	С	ACUP	ACUP	17.110.728 Transportation terminals, non-marine.	17.415.560 Transportation terminals, non-marine
424	Wireless communications facilities	Р	Р	Р	Р	Р	Р	Р	Р	Р	Р	Р	17.110.770 Wireless communication facility.	17.415.585 Wireless communications facilities
	INDUSTRIAL USES								•					
500	Airports												17.110.053 Airport.	17.415.045 Airport.
502	Boat yard												17.110.120 Boat yard.	17.455.085 Boat Yard

Comj	prehensive Plan Land Use Designation	Rural Residential	Rural Protection	Rural Wooded	Forest Resource Lands	Mineral Resource Overlay		Urban Low	Density Residential		Urban Medium Density Residential	Urban High Density Residential		
	Zoning Classification (1)(3)(4)→ ategorical Use (1)(3)(4) ↓	RR (2) 17.130	RP 17.140	RW (2) 17.150	FRL 17.160	MRO 17.170	UR (5) 17.180	GB (5) 17.190	UL (5) 17.200	UCR (5) 17.210	UM (5) 17.220	UH (5) <u>17.230</u>	Definition <b>V</b>	Categorical Use Standards ♥
504	Cemeteries	C	C	C			C	C	C	C	C	C	17.110.163 Cemeteries.	17.415.105 Cemeteries.
506	Contractor's storage yard	С	С			ACUP							17.110.195 Contractor's storage yard.	17.415.130 Contractor's storage yard.
508	Food and beverage production, less than 4,000 s.f.												17.110.279 Food and beverage production.	17.415.205 Food and beverage production.
510	Food and beverage production, 4,000 to 9,999 s.f.	-											17.110. 279 Food and beverage production.	17.415.205 Food and beverage production.
512	Food and beverage production, 10,000 s.f. or greater												17.110. 279 Food and beverage production.	17.415.205 Food and beverage production.
514	Fuel distributors												17.110.291 Fuel distributors.	17.415.215 Fuel distributors.
516	Funeral homes	С	C	C			С	С	С	С	С	C	17.110.294 Funeral home.	17.415.225 Funeral homes.
518	Helicopter pads												17.110.333 Helicopter pads.	17.415.265 Helicopter pads.
520	Manufactured home, mobile home, park model, tiny home - sales												17.110.472 Manufactured home, mobile home, park models, tiny homes sales.	17.415.310 Manufactured home, mobile home, park models, tiny homes sales
522	Manufacturing and fabrication, hazardous												17.110.473 Manufacturing and fabrication.	17.415.315 Manufacturing and fabrication, hazardous
524	Manufacturing and fabrication, heavy												17.110.473 Manufacturing and fabrication.	17.415.320 Manufacturing and fabrication, heavy.
526	Manufacturing and fabrication, light												17.110.473 Manufacturing and fabrication.	17.415.325 Manufacturing and fabrication, light.
528	Manufacturing and fabrication, medium												17.110.473 Manufacturing and fabrication.	17.415.330 Manufacturing and fabrication, medium.
530	Marijuana processor												17.110.475 Marijuana processor.	17.415.335 Marijuana processor.
532	Marijuana producer, Tier 1												17.110.476 Marijuana producer.	17.415.340 Marijuana producer.
534	Marijuana producer, Tier 2												17.110.476 Marijuana producer.	17.415.340 Marijuana producer.

Comj	Comprehensive Plan Land Use Designation Zoning Classification		Rural Protection	Rural Wooded	Forest Resource Lands	Mineral Resource Overlay		Urban Low	Density Residential		Urban Medium Density Residential	Urban High Density Residential		
C	Zoning Classification (1)(3)(4)→ ategorical Use (1)(3)(4) ↓	RR (2) 17.130	RP 17.140	RW (2) 17.150	FRL 17.160	MRO 17.170	UR (5) 17.180	GB (5) 17.190	UL (5) 17.200	UCR (5) 17.210	UM (5) 17.220	UH (5) 17.230	Definition <b>V</b>	Categorical Use Standards <b>V</b>
536	Marijuana producer, Tier												17.110.476 Marijuana producer.	17.415.340 Marijuana producer.
538	Recycling centers												17.110.653 Recycling Center	17.415.420 Recycling center.
540	Rock crushing			C	С	С							17.110.665 Rock crushing.	17.415.455 Rock crushing.
542	Slaughterhouse or animal processing												17.110.689 Slaughterhouse or animal processing.	17.415.505 Slaughterhouse or animal processing.
544	Storage, hazardous materials												17.110.692 Storage, hazardous materials.	17.415.515 Storage, hazardous materials.
546	Storage, indoor								С	С	C	С	17.110.695 Storage, indoor.	17.415.520 Storage, indoor.
548	Storage, outdoor								С	С	С	С	17.110.696 Storage, outdoor.	17.415.525 Storage, outdoor.
550	Top soil production, stump grinding, firewood cutting, and composting	С	С			ACUP							17.110.718 Top soil production.	17.415.535 Top soil production, stump grinding, firewood cutting, and composting.
552	Transshipment facilities, including docks, wharves, marine rails, cranes, and barge facilities					Р							17.110.729 Transshipment facilities.	17.415.565 Transshipment facilities, including docks, wharves, marine rails, cranes, and barge facilities.
554	Warehousing and distribution												17.110.743 Warehousing and distribution.	17.415.580 Warehousing and distribution.
556	Wrecking yards and junk yards												17.110.783 Wrecking yard.	17.415.590 Wrecking yards and junk yards.
	RESOURCE													
600	Aggregate extractions sites	С	С	C	Р	С							17.110.050 Aggregate extractions sites.	17.415.035 Aggregate extractions sites.
602	Agricultural use, primary	Р	Р	Р	Р	Р	Р	Р					17.455.030 Definitions	17.415.040 Agricultural use, primary.
604	Aquaculture practices	С	C	C			С	С	С	С	С	С	17.110.085 Aquaculture practices.	17.415.075 Aquaculture practices.
606	Forestry	P	Р	Р	Р	Р	 P	Р	Р		Р	Р	17.110.280 Forestry.	17.415.210 Forestry.

Com	prehensive Plan Land Use Designation	Rural Residential	Rural Protection	Rural Wooded	Forest Resource Lands	Mineral Resource Overlay		Urban Low	Density Residential		Urban Medium Density Residential	Urban High Density Residential		
C	Zoning Classification (1)(3)(4)→ Categorical Use (1)(3)(4) ↓	(2)	RP 17.140	RW (2) 17.150	FRL 17.160	MRO <u>17.170</u>	UR (5) 17.180	GB (5) 17.190	UL (5) 17.200	UCR (5) 17.210	UM (5) <u>17.220</u>	UH (5) <u>17.230</u>	Definition <b>V</b>	Categorical Use Standards 🗸
608	Shellfish/fish hatcheries and processing facilities												17.110.675 Shellfish/fish hatcheries and processing facilities.	17.415.480 Shellfish/fish hatcheries and processing facilities.
	ACCESSORY USES													
700	Accessory use or structure	Р	Р	Р	Р	Р	Р	Р	Р	Р	Р	Р	17.110.030 Accessory use or structure.	17.415.020 Accessory use or structure.
	TEMPORARY USES													
800	Special care units residence	Р	Р	Р	Р		Р	Р	Р	Р	Р	Р	17.110.690 Special care residence.	17.415.510 Special care residence.
802	Temporary offices and model homes	ACUP	ACUP				Р	Р	Р	Р	Р	Р	17.110.709 Temporary offices and model homes.	17.415.530 Temporary offices and model homes.
804	Transitory accommodations, single family residence	Р	Р	Р	Р	Р	Р	Р	Р	Р	Р	Р	17.110.726 Transitory accommodations.	17.415.550 Transitory accommodations
806	Transitory accommodations, small, large, safe parks, and indoor	Р	Р	Р	Р	Р	Р	Р	Р	Р	Р	Р	17.110.726 Transitory accommodations.	17.415.550 Transitory accommodations

1

2

Secti	on 181: Kitsap County Code S	ection 17.4	10.044., "Co	ommercial, in	dustrial, pa	arks, and pu	blic facility z	ones use ta	ble," las	t amend	ed by O	rdinanc	e 587-2020 repealed and replace	ced as follows:
Co	omprehensive Plan Land Use Designation		Urban High Intensity Commercial		Urban Low	Intensity Commercial	Rural Commercial		Urban Industrial		Rural Industrial	Public Facilities		
Zo	ning Classification $(1)(3)(4) \rightarrow$	С	RC	LIC	UVC	NC	RCO	BC	BP	IND	RI	Р		
	Categorical Use (1)(3)(4)(5) ♥	<u>17.240</u>	<u>17.250</u>	<u>17.280</u>	<u>17.260</u>	<u>17.270</u>	<u>17.290</u>	<u>17.300</u>	17.310	17.330	17.330	17.340	Definition $ildsymbol{\Psi}$	Categorical Use Standards 🗸
	RESIDENTIAL USES													
	Accessory dwelling unit, attached	Р	Р	Р	Р	Р							17.110.017 Accessory dwelling unit, attached.	17.415.010 Accessory Dwelling Unit (ADU) located in an Urban Growth Area. 17.415.015 Accessory Dwelling Unit (ADU) located outside an Urban Growth Area.
	Accessory dwelling unit, detached	Р	Р	Р	Р	Р							17.110.020 Accessory dwelling unit, detached.	17.415.010 Accessory Dwelling Unit (ADU) located in an Urban Growth Area. 17.415.015 Accessory Dwelling Unit (ADU) located outside an Urban Growth Area.
104	Caretaker dwelling	Р	Р	Р	ACUP	Р	Р	Р	Р	Р	Р	Р	17.110.150 Caretaker dwelling.	17.415.100 Caretaker.
106	Guest house	Р	Р	Р	Р	Р							17.110.317 Guest house.	17.415.260 Guest house.
	Dwelling, family living													
108	Cottage housing development	ACUP	ACUP	 ACUP	ACUP	ACUP							17.110.196 Cottage housing development.	17.415.135 Cottage housing development.
110	Duplex	Р	Р	 P	Р	Р							17.110.245 Duplex.	17.415.160 Duplex.
	Manufactured/mobile/RV/park- model/tiny home park	С				С						ACUP	17.110.467 Manufactured/mobile/RV/park- model/tiny home park.	17.415.305 Manufactured/mobile/RV/park model/tiny home park.
114	Mobile home												17.110.490 Mobile home.	17.415.360 Mobile home.
116	Multiple family	Р	Р	 P	ACUP	Р							17.110.250 Multiple-family.	17.415.365 Multiple family.
118	Single-family attached	Р	Р	 P	Р	Р							17.110.682 Single-family attached.	17.415.495 Single-family attached dwelling.

Comprehensive Plan Land Use Designation		Urban High Intensity Commercial		Urban Low	Intensity Commercial	Rural Commercial		Urban Industrial		Rural Industrial	Public Facilities		
Zoning Classification $(1)(3)(4) \rightarrow$	С	RC	LIC	UVC	NC	RCO	BC	BP	IND	RI	Р		
Categorical Use (1)(3)(4)(5) ♥	<u>17.240</u>	<u>17.250</u>	<u>17.280</u>	<u>17.260</u>	<u>17.270</u>	<u>17.290</u>	<u>17.300</u>	17.310	<u>17.330</u>	<u>17.330</u>	17.340	Definition $igvee$	Categorical Use Standards ♥
<b>120</b> Single-family detached (includes manufactured homes)	Р	Р	Р	Р	Р					-		17.110.683 Dwelling, single- family detached. 17.110.470 Manufactured home.	17.415.500 Single-family detached dwelling (includes manufactured homes).
Dwelling, group living			-				-						
122   Adult family home	Р	Р	Р	Р	Р	Р	Р	P	Р	Р		17.110.045 Adult family home.	17.415.030 Adult family home.
<b>124</b> Group Living (1 to 6 rooms)	Р	Р	Р	ACUP P	Р	Р					ACUP	17.110.318 Group living	17.415.250 Group Living (1 to 6 rooms)
<b>126</b> Group Living (7 or more rooms)	ACUP	ACUP	ACUP	ACUP P	ACUP	ACUP					ACUP	17.110.318 Group living.	17.415.255 Group Living (7 or more rooms)
<b>128</b> Permanent transitory accommodations, small, large, safe parks, and indoor	ACUP	ACUP	ACUP	ACUP	ACUP	ACUP	ACUP	ACUP	ACUP	ACUP	ACUP	17.110.726 Transitory accommodations.	17.415.550 Transitory accommodations
Other Residential Uses										E			
<b>130</b> Bed and breakfast house, 1-4 rooms			ACUP	ACUP	ACUP	ACUP						17.110.105 Bed and breakfast house.	17.415.080 Bed and breakfast house.
<b>132</b> Bed and breakfast house, 5 or more rooms or serves meals to non-overnight guests			ACUP	С	С	С						17.110.105 Bed and breakfast house.	17.415.080 Bed and breakfast house.
<b>134</b> Home business, incidental	Р	Р	 P	Р	Р	Р						17.110.345 Home business.	17.415.275 Home business.
<b>136</b> Home business, minor	Р	Р	 P	Р	Р	Р						17.110.345 Home business.	17.415.275 Home business.
<b>138</b> Home business, moderate	Р	Р	 P	Р	Р	Р						17.110.345 Home business.	17.415.275 Home business.
<b>140</b> Vacation rentals, 1-4 rooms			ACUP	ACUP	ACUP	ACUP						17.110.738 Vacation rental.	17.415.570 Vacation rentals.
<b>142</b> Vacation rentals, 5 or more			ACUP	С	С	С						17.110.738 Vacation rental.	17.415.570 Vacation rentals.

C	omprehensive Plan Land Use Designation		Urban High Intensity Commercial		Urban Low	Intensity Commercial	Rural Commercial		Urban Industrial		Rural Industrial	Public Facilities		
Zo	oning Classification $(1)(3)(4)$	С	RC	LIC	UVC	NC	RCO	BC	BP	IND	RI	Р		
	Categorical Use (1)(3)(4)(5) ♥	17.240	<u>17.250</u>	<u>17.280</u>	<u>17.260</u>	<u>17.270</u>	<u>17.290</u>	<u>17.300</u>	17.310	17.330	17.330	17.340	Definition <b>\</b>	Categorical Use Standards 🗸
	Hotels or Hospitality		n una anuna						<del>.</del>	a			* m	
200	Adult entertainment	С	С			-	-	С		C			17.110.043 Adult entertainment.	17.415.025 Adult Entertainment.
202	Conference center	Р	Р	Р	Р	-	-					ACUP	17.110.177 Conference center.	17.415.125 Conference center.
204	Drinking establishments	Р	Р	Р	ACUP	Р	ACUP						17.110.229 Drinking establishments.	17.415.155 Drinking establishments.
206	Espresso stands	Р	Р	Р	Р	Р	ACUP	Р	P	Р	ACUP		17.110.267 Espresso stands.	17.415.190 Espresso stands.
208	Event facility	ACUP	ACUP	ACUP	ACUP	ACUP						ACUP	17.110.269 Event facility	17.415.185 Event facility.
210	Hotel/motel	Р	Р	ACUP	ACUP	С							17.110.361 Hotel/motel.	17.415.285 Hotel/motel.
212	Resort	ACUP	ACUP	ACUP	ACUP							ACUP	17.110.661 Resort.	17.415.440 Resort.
214	Restaurants, with drive-thru service	Р	Р	С	ACUP	С		Р	Р	Р			17.110.662 Restaurant, with drive-thru service.	17.415.445 Restaurant, with drive-through service.
216	Restaurants, without drive-thru service	Р	Р	Р	Р	Р	Р	Р	Р	Р			17.110.663 Restaurant, without drive-thru service.	17.415.450 Restaurants, without drive-through service.
	Retail													
218	Auction house	Р	Р	Р	ACUP		С	Р	P	Р	C		17.110.091 Auction house.	17.415.055 Auction house.
220	Automobile, recreational vehicle, or boat sales	Р	Р	Р			-	ACUP		ACUP			17.110.096 Automobile, recreational vehicle or boat sales.	17.415.060 Automobile, mobile home, recreational vehicle, or boat sales.
222	Automobile, recreational vehicle or boat rentals	Р	Р	Р	 P	Р					-		17.110.650 Recreational vehicle.	17.415.065 Automobile, recreational vehicle or boat rentals.
	Equipment sales, rentals and repair, heavy				 ACUP		С	ACUP	ACUP	Р	ACUP		17.110.263 Equipment sales, rentals and repair, heavy.	17.415.175 Equipment sales, rentals and repair, heavy.
	Equipment sales, rentals and repair, light	Р	Р		ACUP		ACUP	Р	Р	Р	ACUP		17.110.264 Equipment sales, rentals and repair, light.	17.415.180 Equipment sales, rentals and repair, light.
	Equipment sales, rentals and repair, recreational	Р	Р	Р	ACUP P	Р	Р					Р	17.110.266 Equipment sales, rentals and repair, recreational	17.415.185 Equipment sales, rentals and repair, recreational.
230	Fuel or charging station, with convenience store	Р	ACUP	Р		ACUP	С	С	С	Р	С		17.110.292 Fuel or charging station, with convenience store.	17.415.220 Fuel or charging stations.

C	omprehensive Plan Land Use Designation		Urban High Intensity Commercial		Urban Low	Intensity Commercial	Rural Commercial		Urban Industrial		Rural Industrial	Public Facilities		
Zo	ning Classification $(1)(3)(4) \rightarrow$	С	RC	LIC	UVC	NC	RCO	BC	BP	IND	RI	P		
	Categorical Use $(1)(3)(4)(5)$ $\checkmark$	<u>17.240</u>	<u>17.250</u>	<u>17.280</u>	<u>17.260</u>	<u>17.270</u>	<u>17.290</u>	<u>17.300</u>	<u>17.310</u>	<u>17.330</u>	<u>17.330</u>	17.340	Definition $igvee$	Categorical Use Standards ♥
232	Fuel or charging station, without convenience store	Р	Р	Р		Р	ACUP	ACUP	ACUP	Р	C		17.110.293 Fuel or charging station, without convenience store.	17.415.220 Fuel or charging stations.
234	General retail merchandise stores – less than 4,000 s.f.	Р	Р	Р	Р	Р	ACUP	Р	Р	ACUP		Р	17.110.301 General retail merchandise stores.	17.415.235 General retail merchandise stores.
236	General retail merchandise stores – 4,000 to 9,999 s.f.	Р	Р	Р	ACUP	ACUP	С					ACUP	17.110.301 General retail merchandise stores.	17.415.235 General retail merchandise stores.
238	General retail merchandise stores – 10,000 to 15,000 s.f.	Р	Р		С							C	17.110.301 General retail merchandise stores.	17.415.235 General retail merchandise stores.
240	General retail merchandise stores – 15,001 to 24,999 s.f.	Р	Р		С								17.110.301 General retail merchandise stores.	17.415.235 General retail merchandise stores.
242	General retail merchandise stores – 25,000 s.f. or greater	ACUP	ACUP										17.110.301 General retail merchandise stores.	17.415.235 General retail merchandise stores.
244	Lumber and bulky building material sales	Р	Р	ACUP			С	Р	Р	Р	ACUP		17.110.464 Lumber and bulky building material sales.	17.415.300 Lumber and bulky building material sales.
246	Marijuana retailer	Р	Р	Р		Р							17.110.478 Marijuana retailer.	17.415.345 Marijuana retailer
248	Nursery, retail	Р	Р	Р	ACUP	ACUP	ACUP						17.110.520 Nursery, retail.	17.415.370 Nursery, retail.
250	Nursery, wholesale	Р	Р	Р		ACUP	Р				Р		17.110.525 Nursery, wholesale.	17.415.375 Nursery, wholesale
	Offices and Services													
254	Automobile or recreational vehicle repair	Р	Р	Р		Р	Р	Р	Р	Р	Р	-	17.110.094 Automobile or recreational vehicle repair.	17.415.070 Automobile or recreational vehicle repair.
256	Car washes	Р	Р	Р		Р		Р	Р	Р			17.110.149 Car washes.	17.415.095 Car washes.
258	Clinic	Р	Р	Р	ACUP	ACUP	ACUP	Р	ACUP	С			17.110.164 Clinic.	17.415.110 Clinic.
260	Day-care center	Р	Р	Р	Р	Р	ACUP	ACUP	ACUP	Р		ACUP 	17.110.200 Day-care center.	17.415.140 Day-care center.
262	Day-care center, home-based	Р	Р	Р	ACUP	Р		ACUP	ACUP				17.110.205 Day-care center, home based.	17.415.145 Day-care center, home based.
264	Dispatch facility	Р	Р	Р	С	С		Р	ACUP	ACUP			17.110.226 Dispatch facility.	17.415.150 Dispatch facility.
266	Fitness center	Р	Р	Р	С	Р	Р	Р		Р	Р		17.110.278 Fitness center.	17.415.200 Fitness center.

											_		
Comprehensive Plan Land Use Designation		Urban High Intensity Commercial		Urban Low	Intensity Commercial	Rural Commercial		Urban Industrial		Rural Industrial	Public Facilities		
Zoning Classification $(1)(3)(4) \rightarrow$	С	RC	LIC	UVC	NC	RCO	BC	BP	IND	RI	Р		
Categorical Use (1)(3)(4)(5) ♥	<u>17.240</u>	<u>17.250</u>	<u>17.280</u>	<u>17.260</u>	<u>17.270</u>	<u>17.290</u>	<u>17.300</u>	17.310	<u>17.330</u>	17.330	17.340	Definition $ildsymbol{\Psi}$	Categorical Use Standards ♥
<b>268</b> General office and management services – less than 4,000 s.f.	Р	Р	Р	Р	Р	Р	Р	Р	Р	Р	Р	17.110.302 General office and management services.	17.415.230 General office and management services.
<b>270</b> General office and management services – 4,000 to 9,999 s.f.	Р	Р	Р	ACUP	ACUP	C	Р	Р	ACUP		ACUP	17.110.302 General office and management services.	17.415.230 General office and management services.
<b>272</b> General office and management services – 10,000 s.f. or greater	Р	Р	Р	ACUP			Р	Р	ACUP			17.110.302 General office and management services.	17.415.230 General office and management services.
274 Kennels or pet day-cares	С	С	С	С	С	C	Р	ACUP	ACUP	С		17.110.375 Kennel.	17.415.290 Kennels or pet day- cares.
276 Kennels, hobby				Р	Р							17.110.380 Kennel, hobby.	17.415.295 Kennels, hobby.
<b>278</b> Off-street parking facilities	Р	Р		ACUP	ACUP						Р	17.110.531 Off-street parking facilities.	17.415.380 Off-street parking facilities.
<b>280</b> Off-street parking facilities, structured	Р	Р		ACUP	Р				С		ACUP	17.110.532 Off-street parking facilities, structured.	17.415.385 Off-street parking facilities, structured.
<b>282</b> Personal services	Р	Р	Р	Р	Р	ACUP						17.110.583 Personal services.	17.415.390 Personal services.
<b>284</b> Research laboratory, less than 4,000 s.f.	Р	Р	Р	ACUP	Р	Р	Р	Р	Р	Р		17.110.658 Research laboratory.	17.415.425 Research laboratory, less than 4,000 s.f.
<b>286</b> Research laboratory, 4,000 to 9,999 s.f.	Р	Р	ACUP	ACUP	ACUP	ACUP	Р	Р	Р	Р		17.110. 658 Research laboratory.	17.415.430 Research laboratory, 4,000 to 9,999 s.f.
<b>288</b> Research laboratory, 10,000 s.f. or greater	ACUP	ACUP	ACUP	ACUP	ACUP	ACUP	Р	Р	Р	ACUP		17.110. 658 Research laboratory.	17.415.435 Research laboratory, 10,000 s.f. or greater.
<b>290</b> Tourism facilities, including outfitter and guide facilities	Р	Р	Р	Р	Р	ACUP	Р	Р	ACUP				17.415.540 Tourism facilities, including outfitter and guide facilities.
<b>292</b> Tourism facilities, including seaplane and tour boat terminals	ACUP	ACUP		С		С							17.415.545 Tourism facilities, including seaplane and tour boat terminals.

Co	omprehensive Plan Land Use Designation		Urban High Intensity Commercial		Urban Low	Intensity Commercial	Rural Commercial		Urban Industrial		Rural Industrial	Public Facilities		
Zo	oning Classification $(1)(3)(4) \rightarrow$	С	RC	LIC	UVC	NC	RCO	BC	BP	IND	RI	Р		
	Categorical Use (1)(3)(4)(5) ♥	17.240	17.250	<u>17.280</u>	<u>17.260</u>	<u>17.270</u>	<u>17.290</u>	<u>17.300</u>	17.310	17.330	17.330	17.340	Definition $oldsymbol{\Psi}$	Categorical Use Standards <b>V</b>
294	Veterinary clinics/animal hospitals/wildlife shelters	Р	Р	Р	ACUP	ACUP	Р	Р	Р	Р			17.110.740 Veterinary clinic. 17.110.763 Wildlife shelter.	17.415.575 Veterinary clinics/animal hospitals/wildlife shelter.
	Other Commercial Uses													
296	Shared work/maker space	Р	Р	Р	Р	Р	Р	Р	Р	Р	Р		17.110.674 Shared work/maker space.	17.415.475 Shared work/maker space.
-	RECREATIONAL/ CULTURAL USES													
300	Arboreta, botanical garden	Р	Р	ACUP	Р	ACUP	ACUP	ACUP	ACUP			Р	17.110.086 Aquarium, arboretum, botanical garden, zoo.	17.415.050 Arboreta, botanical gardens
302	Campground	С				С						ACUP	17.110.147 Campground.	17.415.090 Campground
304	Club	Р	Р	Р	ACUP	Р	Р	ACUP		ACUP		ACUP	17.110.165 Club.	17.415.115 Club.
306	Entertainment facility, indoor	Р	Р	Р	Р	Р	ACUP	Р	Р			Р	17.110.261 Entertainment facility, indoor.	17.415.165 Entertainment facility, indoor.
308	Entertainment facility, outdoor	ACUP	ACUP	ACUP	ACUP	ACUP	ACUP	ACUP	ACUP			Р	17.110.262 Entertainment facility, outdoor.	17.415.170 Entertainment facility, outdoor.
310	Golf courses											ACUP	17.110.303 Golf course.	17.415.240 Golf courses.
312	Marinas	ACUP	ACUP	С	С	ACUP	ACUP	ACUP	ACUP	ACUP	ACUP	ACUP	17.110.480 Marina.	17.415.350 Marinas.
314	Marina support services	Р	Р	Р	Р	Р	Р	Р	Р	Р	Р	Р	17.110.482 Marina support services.	17.415.355 Marina support services.
316	Parks and open space	Р	Р	Р	Р	Р	Р	Р	P	Р	Р	Р	17.110.535 Open space.	
318	Race track									С		С	17.110.644 Race track.	17.415.405 Race track
320	Recreational facilities, indoor	Р	Р	Р	ACUP	Р	ACUP	Р	Р			Р	17.110.647 Recreational facility, indoor.	17.415.410 Recreational facilities, indoor.
322	Recreational facilities, outdoor	ACUP	ACUP	ACUP	ACUP	ACUP	ACUP	ACUP	ACUP			Р	17.110.648 Recreational facility, outdoor.	17.415.415 Recreational facilities, outdoor.
324	Shooting/gun facility, indoor	ACUP	ACUP				С	ACUP	ACUP	ACUP	C		17.110.678 Shooting/gun facility, indoor.	17.415.485 Shooting/gun facility, indoor.

Co	omprehensive Plan Land Use Designation		Urban High Intensity Commercial		Urban Low	Intensity Commercial	Rural Commercial		Urban Industrial		Rural Industrial	Public Facilities		
Zo	ning Classification $(1)(3)(4) \rightarrow$	С	RC	LIC	UVC	NC	RCO	BC	BP	IND	RI	Р		
	Categorical Use $(1)(3)(4)(5)$ $\checkmark$	<u>17.240</u>	<u>17.250</u>	<u>17.280</u>	<u>17.260</u>	<u>17.270</u>	<u>17.290</u>	<u>17.300</u>	17.310	<u>17.330</u>	<u>17.330</u>	17.340	Definition $ullet$	Categorical Use Standards 🗸
326	Shooting/gun facility, outdoor						С			С	С		17.110.679 Shooting/gun facility, outdoor.	17.415.490 Shooting/gun facility, outdoor.
328	Zoo, aquarium	С	С	С	Р							С	17.110.086 Aquarium, arboretum, botanical garden, zoo.	17.415.595 Zoo, aquarium
	INSTITUTIONAL USES													
400	Government/public structures	Р	Р	Р	ACUP	Р	Р	Р	Р	Р	С	Р	17.110.304 Government/public structures.	17.415.245 Government/public structures.
402	High-risk secured facility	С	С					С	C	С			17.110.335 High-risk secured facility.	17.415.270 High-risk secured facilities.
404	Hospital	Р	ACUP		С			С	C	С			17.110.360 Hospital.	17.415.280 Hospital.
406	Places of worship	Р	ACUP	Р	С	С	ACUP	С	С	С			17.110.600 Places of worship.	17.415.395 Places of worship.
	Public facilities (greater than 300 square feet).	ACUP	ACUP	ACUP	ACUP	ACUP	ACUP	ACUP	ACUP	ACUP	ACUP	Р	17.110.640 Public facilities.	17.415.400 Public facilities.
	Public facilities (300 square feet or less).	Р	Р	Р	Р	Р	Р	Р	Р	Р	Р	Р	17.110.640 Public facilities.	17.415.400 Public facilities.
410	School, elementary and middle school/junior high	Р	Р	Р	С	Р	Р	Р	Р	Р	Р		17.110.670 School, elementary and middle school/junior high.	17.415.460 School, elementary, middle school, or junior high.
412	School, high school	ACUP	ACUP	ACUP	С	ACUP	ACUP	Р	Р	Р	Р		17.110.670 School, high school.	17.415.465 School, high school.
414	School, college/vocational – less than 8,000 s.f.	ACUP	ACUP	ACUP	С	ACUP	ACUP	Р	Р	Р	Р		17.110.670 School, college/ vocational school	17.415.120 College/vocational school.
416	School, college/vocational school – 8,000 s.f. or greater	С	С	С	С	С	С	ACUP	ACUP	ACUP	ACUP		17.110.670 School, college/vocational school.	17.415.120 College/vocational school.
418	Secure community transition facility									С			17.110.671 Secure community transition facility.	17.415.470 Secure community transition facility.
	Transportation terminals, marine	С	С	С	С	С	С	ACUP		ACUP	С	С	17.110.727 Transportation terminals, marine.	17.415.555 Transportation terminals, marine
	Transportation terminals, non- marine	ACUP	ACUP	С	С	С		Р		ACUP		С	17.110.728 Transportation terminals, non-marine.	17.415.560 Transportation terminals, non-marine

C	omprehensive Plan Land Use Designation		Urban High Intensity Commercial		Urban Low	Intensity Commercial	Rural Commercial		Urban Industrial		Rural Industrial	Public Facilities		
Zo	ning Classification $(1)(3)(4) \rightarrow$	С	RC	LIC	UVC	NC	RCO	BC	BP	IND	RI	Р		
	Categorical Use $(1)(3)(4)(5)$ $\checkmark$	<u>17.240</u>	<u>17.250</u>	<u>17.280</u>	<u>17.260</u>	<u>17.270</u>	<u>17.290</u>	<u>17.300</u>	17.310	17.330	17.330	17.340	Definition $ullet$	Categorical Use Standards 🗸
424	Wireless communications facilities	Р	Р	Р	Р	Р	Р	Р	Р	Р	Р	Р	17.110.770 Wireless communication facility.	17.415.585 Wireless communications facilities
	INDUSTRIAL USES													
500	Airports									C	C		17.110.053 Airport.	17.415.045 Airport.
502	Boat yard	ACUP	ACUP					Р	ACUP	ACUP	C		17.110.120 Boat yard.	17.455.085 Boat Yard
504	Cemeteries	ACUP	ACUP			С	С	ACUP		ACUP	С		17.110.163 Cemeteries.	17.415.105 Cemeteries.
506	Contractor's storage yard							Р		Р	ACUP		17.110.195 Contractor's storage yard.	17.415.130 Contractor's storage yard.
508	Food and beverage production, less than 4,000 s.f.	ACUP	ACUP		С		С	Р	Р	Р	Р		17.110.279 Food and beverage production.	17.415.205 Food and beverage production.
510	Food and beverage production, 4,000 to 9,999 s.f.	ACUP	ACUP		С		С	Р	Р	Р	Р		17.110. 279 Food and beverage production.	17.415.205 Food and beverage production.
512	Food and beverage production, 10,000 s.f. or greater	С	С		С		С	С	C	C	С		17.110. 279 Food and beverage production.	17.415.205 Food and beverage production.
514	Fuel distributors							С		C	C		17.110.291 Fuel distributors.	17.415.215 Fuel distributors.
516	Funeral homes	ACUP	ACUP	С	С	С	С	ACUP		ACUP	C		17.110.294 Funeral home.	17.415.225 Funeral homes.
518	Helicopter pads	С	С	С	С			С	C	C	C		17.110.333 Helicopter pads.	17.415.265 Helicopter pads.
	Manufactured home, mobile home, park model, tiny home - sales	-				-				ACUP	С		17.110.472 Manufactured home, mobile home, park models, tiny homes sales.	17.415.310 Manufactured home, mobile home, park models, tiny homes sales
522	Manufacturing and fabrication, hazardous									C			17.110.473 Manufacturing and fabrication.	17.415.315 Manufacturing and fabrication, hazardous
524	Manufacturing and fabrication, heavy				 C			С	C	ACUP	C		17.110.473 Manufacturing and fabrication.	17.415.320 Manufacturing and fabrication, heavy.
526	Manufacturing and fabrication, light				С			Р	Р	Р	ACUP		17.110.473 Manufacturing and fabrication.	17.415.325 Manufacturing and fabrication, light.
528	Manufacturing and fabrication, medium				 C			ACUP	ACUP	Р	С		17.110.473 Manufacturing and fabrication.	17.415.330 Manufacturing and fabrication, medium.

Co	omprehensive Plan Land Use Designation		Urban High Intensity Commercial		Urban Low	Intensity Commercial	Rural Commercial		Urban Industrial		Rural Industrial	Public Facilities		
Zo	ning Classification $(1)(3)(4) \rightarrow$	С	RC	LIC	UVC	NC	RCO	BC	BP	IND	RI	Р		
	Categorical Use (1)(3)(4)(5) ♥	<u>17.240</u>	<u>17.250</u>	<u>17.280</u>	<u>17.260</u>	<u>17.270</u>	<u>17.290</u>	<u>17.300</u>	17.310	17.330	<u>17.330</u>	<u>17.340</u>	Definition $ildsymbol{\Psi}$	Categorical Use Standards <b>V</b>
530	Marijuana processor							Р	Р	Р			17.110.475 Marijuana processor.	17.415.335 Marijuana processor.
532	Marijuana producer, Tier 1								Р	Р	Р		17.110.476 Marijuana producer.	17.415.340 Marijuana producer.
534	Marijuana producer, Tier 2							Р	Р	Р	Р		17.110.476 Marijuana producer.	17.415.340 Marijuana producer.
536	Marijuana producer, Tier 3							Р		Р			17.110.476 Marijuana producer.	17.415.340 Marijuana producer.
538	Recycling centers						C			ACUP	C		17.110.653 Recycling Center	17.415.420 Recycling center.
540	Rock crushing									C	C		17.110.665 Rock crushing.	17.415.455 Rock crushing.
	Slaughterhouse or animal processing						С	ACUP	ACUP	C	ACUP		17.110.689 Slaughterhouse or animal processing.	17.415.505 Slaughterhouse or animal processing.
544	Storage, hazardous materials							С	C	C	C		17.110.692 Storage, hazardous materials.	17.415.515 Storage, hazardous materials.
546	Storage, indoor	ACUP	ACUP	ACUP	ACUP	ACUP	C	Р	P	Р	ACUP		17.110.695 Storage, indoor.	17.415.520 Storage, indoor.
548	Storage, outdoor				 C		С	ACUP	ACUP	Р	Р		17.110.696 Storage, outdoor.	17.415.525 Storage, outdoor.
	Top soil production, stump grinding, firewood cutting, and composting						С			ACUP	ACUP	С	17.110.718 Top soil production.	17.415.535 Top soil production, stump grinding, firewood cutting, and composting.
	Transshipment facilities, including docks, wharves, marine rails, cranes, and barge facilities							Р	C	С	C		17.110.729 Transshipment facilities.	17.415.565 Transshipment facilities, including docks, wharves, marine rails, cranes, and barge facilities.
554	Warehousing and distribution							Р	Р	Р	ACUP		17.110.743 Warehousing and distribution.	17.415.580 Warehousing and distribution.
556	Wrecking yards and junk yards									ACUP	ACUP		17.110.783 Wrecking yard.	17.415.590 Wrecking yards and junk yards.

Co	omprehensive Plan Land Use Designation	-	Urban High Intensity Commercial		Urban Low	Intensity Commercial	Rural Commercial		Urban Industrial		Rural Industrial	Public Facilities		
Zo	ning Classification $(1)(3)(4) \rightarrow$	С	RC	LIC	UVC	NC	RCO	BC	BP	IND	RI	Р		
	Categorical Use (1)(3)(4)(5) ♥	<u>17.240</u>	<u>17.250</u>	<u>17.280</u>	<u>17.260</u>	<u>17.270</u>	<u>17.290</u>	<u>17.300</u>	<u>17.310</u>	<u>17.330</u>	17.330	17.340	Definition $igstar{igstar{\Psi}}$	Categorical Use Standards <b>\</b>
600	Aggregate extractions sites						С	Р		C	С		17.110.050 Aggregate extractions sites.	17.415.035 Aggregate extractions sites.
602	Agricultural use, primary							Р	Р	Р	Р	Р	17.455.030 Definitions	17.415.040 Agricultural use, primary.
604	Aquaculture practices	С	С	С	C	С	С	Р		C	С	Р	17.110.085 Aquaculture practices.	17.415.075 Aquaculture practices.
606	Forestry	Р	Р	Р		Р	Р	Р	Р	Р	Р	Р	17.110.280 Forestry.	17.415.210 Forestry.
	Shellfish/fish hatcheries and processing facilities									С	С	Р	17.110.675 Shellfish/fish hatcheries and processing facilities.	17.415.480 Shellfish/fish hatcheries and processing facilities.
	ACCESSORY USES						L							
700	Accessory use or structure	Р	Р	Р	Р	Р	Р	Р	Р	Р	Р	Р	17.110.030 Accessory use or structure.	17.415.020 Accessory use or structure.
	TEMPORARY USES													
800	Special care units residence	Р	Р	Р	Р	Р							17.110.690 Special care residence.	17.415.510 Special care residence.
	Temporary offices and model homes											Р	17.110.709 Temporary offices and model homes.	17.415.530 Temporary offices and model homes.
	Transitory accommodations, single family residence	Р	Р	Р	Р	Р	Р	Р	Р	Р	Р	Р	17.110.726 Transitory accommodations.	17.415.550 Transitory accommodations
	Transitory accommodations, small, large, safe parks, and indoor	Р	Р	Р	Р	Р	Р	Р	Р	Р	Р	Р	17.110.726 Transitory accommodations.	17.415.550 Transitory accommodations

	on 182: Kitsap County Code							E I LAMIR	RDS	_					E III IRDS		
	Designation		port Ri Village <mark>17.360</mark> A	:	I	lanchest LAMIRI 17.360B	D	Rural I	Historic LA 17.360C	AMIRD	1	uquami LAMIR 17.360E	D	REC 17.360	TTEC 17.360		
Zoni	ng Classification $(1)(3)(4) \rightarrow$	KVC	KVL	KVR		MVL	MVR	RHTC	RHTR	RHTW		SVLR	SVR	E	E	Definition	Categorical Use Standards
	Categorical Use (1)(3)(4) ♥		R			R		<u>(2)</u>	<u>(2)</u>	<u>(2)</u>		<b>SVER</b>	<b>JVK</b>			↓	<b>↓</b>
	<b>RESIDENTIAL USES</b>																
100	Accessory dwelling unit, attached	ACUP	Р	P	-	Р	P	See section 17.700 Appendix F	See section 17.700 Appendix F	See section 17.700 Appendix F	C	P	Р	-		17.110.017 Accessory dwelling unit, attached.	17.415.010 Accessory Dwelling Unit (ADU) located in an Urban Growth Area. 17.415.015 Accessory Dwelling Unit (ADU) located outside an Urban Growth Area.
102	Accessory dwelling unit, detached	ACUP	Р	P		ACUP	ACUP				С	ACUP	ACUP			17.110.020 Accessory dwelling unit, detached.	17.415.010 Accessory Dwelling Unit (ADU) located in an Urban Growth Area. 17.415.015 Accessory Dwelling Unit (ADU) located outside an Urban Growth Area.
104	Caretaker dwelling	ACUP												Р	Р	17.110.150 Caretaker dwelling.	17.415.100 Caretaker.
106	Guest house					Р	Р				С	Р	Р			17.110.317 Guest house.	17.415.260 Guest house.
	Dwelling, family living												4				
	Cottage housing development	ACUP	Р	Р				See section 17.700 Appendix F	See section 17.700 Appendix F	See section 17.700 Appendix F		ACUP	ACUP			17.110.196 Cottage housing development.	17.415.135 Cottage housing development.
110	Duplex	ACUP	Р	Р		Р	Р					Р	Р			17.110.245 Duplex.	17.415.160 Duplex.
	Manufactured/mobile/RV/pa rk-model/tiny home park															17.110.467 Manufactured/mobile/RV/park -model/tiny home park.	17.415.305 Manufactured/mobile/RV/parl -model/tiny home park.
114	Mobile home	С	С	C												17.110.490 Mobile home.	17.415.360 Mobile home.
116	Multiple family	ACUP	ACUP	ACUP												17.110.250 Multiple-family.	17.415.365 Multiple family.
118	Single-family attached	C	Р	Р		Р	Р				С	Р	Р	-		17.110.682 Single-family attached.	17.415.495 Single-family attached dwelling.

1 Section 182: Kitsap County Code Section 17.410.046., "Limited areas of more intensive rural development (LAMIRD) zones use table..." last amended by Ordinance 587-2020 renealed and replaced as follows:

120	Single-family detached (includes manufactured homes)	C	Р	Р	Р	Р	Р				С	Р	P		-	17.110.683 Dwelling, single- family detached. 17.110.470 Manufactured home.	17.415.500 Single-family detached dwelling (includes manufactured homes).
	Dwelling, group living		-				_										
122	Adult family home	P	Р	P	Р	Р	P	See section 17.700 Appendix F	See section 17.700 Appendix F	See section 17.700 Appendix F	Р	Р	P		<u>.</u>	17.110.045 Adult family home.	17.415.030 Adult family home.
124	Group Living (1 to 6 rooms)	ACUP	ACUP	ACUP	ACUP	С	С				ACUP	С	С			17.110.318 Group living	17.415.250 Group Living (1 to 6 rooms)
126	Group Living (7 or more rooms)	C	С	С	С						С				-	17.110.318 Group living.	17.415.255 Group Living (7 or more rooms)
128	Permanent transitory accommodations, small, large, safe parks, and indoor	ACUP	ACUP	ACUP	ACUP	ACUP	ACUP				ACUP	ACUP	ACUP	ACUP	ACUP	17.110.726 Transitory accommodations.	17.415.550 Transitory accommodations
	Other Residential Uses												-				
130	Bed and breakfast house, 1-4 rooms	ACUP	Р	Р		ACUP	ACUP	See section 17.700 Appendix F	See section 17.700 Appendix F	See section 17.700 Appendix F	ACUP	ACUP	ACUP			17.110.105 Bed and breakfast house.	17.415.080 Bed and breakfast house.
132	Bed and breakfast house, 5 or more rooms or serves meals to non-overnight guests	C	С	С		С	C				С	С	C			17.110.105 Bed and breakfast house.	17.415.080 Bed and breakfast house.
134	Home business, incidental	Р	Р	Р		Р	Р					Р	Р			17.110.345 Home business.	17.415.275 Home business.
136	Home business, minor	Р	Р	Р		Р	Р					Р	Р			17.110.345 Home business.	17.415.275 Home business.
138	Home business, moderate	ACUP	ACUP	ACUP		ACUP	ACUP					ACUP	ACUP			17.110.345 Home business.	17.415.275 Home business.
140	Vacation rentals, 1-4 rooms	ACUP	ACUP	ACUP		ACUP	ACUP				ACUP	ACUP	ACUP			17.110.738 Vacation rental.	17.415.570 Vacation rentals.
142	Vacation rentals, 5 or more rooms	С	С	С		С	С				С	С	С			17.110.738 Vacation rental.	17.415.570 Vacation rentals.
	COMMERCIAL USES																Sector Sector
	Hotels or Hospitality		-														
200	Adult entertainment			-				See section 17.700 Appendix F	See section 17.700 Appendix F	See section 17.700 Appendix F						17.110.043 Adult entertainment.	17.415.025 Adult Entertainment.

202	Conference center		 		 	]			 			17.110.177 Conference center.	17.415.125 Conference center.
204	Drinking establishments	ACUP	 	ACUP	 			ACUP	 	Р	Р	17.110.229 Drinking establishments.	17.415.155 Drinking establishments.
206	Espresso stands	ACUP	 	Р	 	-		С	 	Р	Р	17.110.267 Espresso stands.	17.415.190 Espresso stands.
208	Event facility		 		 				 			17.110.269 Event facility	17.415.185 Event facility.
210	Hotel/motel	ACUP	 	ACUP	 			ACUP	 			17.110.361 Hotel/motel.	17.415.285 Hotel/motel.
212	Resort		 		 				 			17.110.661 Resort.	17.415.440 Resort.
214	Restaurants, with drive-thru service	С	 	ACUP	 			С	 	Р		17.110.662 Restaurant, with drive-thru service.	17.415.445 Restaurant, with drive-through service.
216	Restaurants, without drive- thru service	Р	 	Р	 			Р	 	Р	Р	17.110.663 Restaurant, without drive-thru service.	17.415.450 Restaurants, without drive-through service.
, , ,	Retail												۲۰۰۹ ۱ ۱۰۰۰ - ا
218	Auction house		 		 	See section 17.700 Appendix F	SeeSeesectionsection17.70017.700AppendixAppendixFF	 K	 	Р	Р	17.110.091 Auction house.	17.415.055 Auction house.
220	Automobile, recreational vehicle, or boat sales		 		 	-			 			17.110.096 Automobile, recreational vehicle or boat sales.	17.415.060 Automobile, mobile home, recreational vehicle, or boat sales.
222	Automobile, recreational vehicle or boat rentals	С	 		 				 			17.110.650 Recreational vehicle.	17.415.065 Automobile, recreational vehicle or boat rentals.
224	Equipment sales, rentals and repair, heavy		 		 				 	Р		17.110.263 Equipment sales, rentals and repair, heavy.	17.415.175 Equipment sales, rentals and repair, heavy.
226	Equipment sales, rentals and repair, light	ACUP	 	ACUP	 			ACUP	 	Р	Р	17.110.264 Equipment sales, rentals and repair, light.	17.415.180 Equipment sales, rentals and repair, light.
228	Equipment sales, rentals and repair, recreational	ACUP	 	ACUP	 			ACUP	 	Р	Р	17.110.266 Equipment sales, rentals and repair, recreational	17.415.185 Equipment sales, rentals and repair, recreational.
230	Fuel or charging station, with convenience store		 		 			ACUP	 	ACUP		17.110.292 Fuel or charging station, with convenience store.	17.415.220 Fuel or charging stations.
232	Fuel or charging station, without convenience store	ACUP	 	ACUP	 			ACUP	 	ACUP		17.110.293 Fuel or charging station, without convenience store.	17.415.220 Fuel or charging stations.
234	General retail merchandise stores – less than 4,000 s.f.	Р	 	Р	 	]		Р	 		Р	17.110.301 General retail merchandise stores.	17.415.235 General retail merchandise stores.
236	General retail merchandise stores – 4,000 to 9,999 s.f.	Р	 	Р	 			Р	 	ACUP		17.110.301 General retail merchandise stores.	17.415.235 General retail merchandise stores.

238	General retail merchandise stores – 10,000 to 15,000 s.f.	C				-	I			С				-	17.110.301 General retail merchandise stores.	17.415.235 General retail merchandise stores.
240	General retail merchandise stores – 15,001 to 24,999 s.f.	C													17.110.301 General retail merchandise stores.	17.415.235 General retail merchandise stores.
242	General retail merchandise stores – 25,000 s.f. or greater														17.110.301 General retail merchandise stores.	17.415.235 General retail merchandise stores.
244	Lumber and bulky building material sales									ACUP			Р		17.110.464 Lumber and bulky building material sales.	17.415.300 Lumber and bulky building material sales.
246	Marijuana retailer												Р		17.110.478 Marijuana retailer.	17.415.345 Marijuana retailer
248	Nursery, retail	Р			Р					Р			Р		17.110.520 Nursery, retail.	17.415.370 Nursery, retail.
250	Nursery, wholesale	ACUP	С	С		С	С			ACUP	С	С	Р	Р	17.110.525 Nursery, wholesale.	17.415.375 Nursery, wholesale
	Offices and Services	_										-				
254	Automobile or recreational vehicle repair	ACUP		-		-		SeeSeesectionsection17.70017.700AppendixAppendixFF	See section 17.700 Appendix F	ACUP		-	ACUP		17.110.094 Automobile or recreational vehicle repair.	17.415.070 Automobile or recreational vehicle repair.
256	Car washes	Р								Р			ACUP		17.110.149 Car washes.	17.415.095 Car washes.
258	Clinic	Р			P					ACUP			С	Р	17.110.164 Clinic.	17.415.110 Clinic.
260	Day-care center	Р	С	С	Р	С	С			Р	С	C	Р	Р	17.110.200 Day-care center.	17.415.140 Day-care center.
262	Day-care center, home-based	Р	Р	Р	ACUP	Р	Р			Р	Р	Р			17.110.205 Day-care center, home based.	17.415.145 Day-care center, home based.
264	Dispatch facility												ACUP	ACUP	17.110.226 Dispatch facility.	17.415.150 Dispatch facility.
266	Fitness center	Р			Р					Р			Р	Р	17.110.278 Fitness center.	17.415.200 Fitness center.
	General office and management services – less than 4,000 s.f.	Р			Р					Р			Р	Р	17.110.302 General office and management services.	17.415.230 General office and management services.
	General office and management services – 4,000 to 9,999 s.f.	ACUP			ACUP	-				ACUP			ACUP	Р	17.110.302 General office and management services.	17.415.230 General office and management services.
	General office and management services – 10,000 s.f. or greater	С								С			С	Р	17.110.302 General office and management services.	17.415.230 General office and management services.
274	Kennels or pet day-cares	ACUP				С	С						Р	Р	17.110.375 Kennel.	17.415.290 Kennels or pet day-cares.
	Kennels, hobby		ACUP	ACUP		Р				ACUP	Р				17.110.380 Kennel, hobby.	17.415.295 Kennels, hobby.

							-	7									1
278	Off-street parking facilities	C			C						C					17.110.531 Off-street parking facilities.	17.415.380 Off-street parking facilities.
280	Off-street parking facilities, structured	ACUP			ACUP								-			17.110.532 Off-street parking facilities, structured.	17.415.385 Off-street parking facilities, structured.
282	Personal services	Р			Р						Р					17.110.583 Personal services.	17.415.390 Personal services.
284	Research laboratory, less than 4,000 s.f.	Р						-						Р	Р	17.110.658 Research laboratory.	17.415.425 Research laboratory, less than 4,000 s.f.
286	Research laboratory, 4,000 to 9,999 s.f.	ACUP						-						ACUP	ACUP	17.110. 658 Research laboratory.	17.415.430 Research laboratory, 4,000 to 9,999 s.f.
288	Research laboratory, 10,000 s.f. or greater	C														17.110. 658 Research laboratory.	17.415.435 Research laboratory, 10,000 s.f. or greater.
290	Tourism facilities, including outfitter and guide facilities	C			Р						С			ACUP	Р		17.415.540 Tourism facilities, including outfitter and guide facilities.
292	Tourism facilities, including seaplane and tour boat terminals	C									С						17.415.545 Tourism facilities, including seaplane and tour boat terminals.
294	Veterinary clinics/animal hospitals/wildlife shelters	ACUP			ACUP						ACUP	С	C	ACUP	ACUP	17.110.740 Veterinary clinic. 17.110.763 Wildlife shelter.	17.415.575 Veterinary clinics/animal hospitals/wildlife shelter.
	Other Commercial Uses																
296	Shared work/maker space	ACUP			ACUP						ACUP			ACUP	ACUP	17.110.674 Shared work/maker space.	17.415.475 Shared work/maker space.
	RECREATIONAL/ CULTURAL USES																
300	Arboreta, botanical garden	ACUP			ACUP			See section 17.700 Appendix F	See section 17.700 Appendix F	See section 17.700 Appendix F	ACUP					17.110.086 Aquarium, arboretum, botanical garden, zoo.	17.415.050 Arboreta, botanical gardens
302	Campground															17.110.147 Campground.	17.415.090 Campground
304	Club	Р	ACUP	ACUP	Р	ACUP	ACUP	1		-	Р	ACUP	ACUP			17.110.165 Club.	17.415.115 Club.
306	Entertainment facility, indoor	Р			Р						Р					17.110.261 Entertainment facility, indoor.	17.415.165 Entertainment facility, indoor.
	1	ACUD			ACUP									Р		17.110.262 Entertainment	17.415.170 Entertainment
308	Entertainment facility, outdoor	ACUP														facility, outdoor.	facility, outdoor.
308 310	•							_								17.110.303 Golf course.	17.415.240 Golf courses.

									1	1				1			
314	Marina support services	ACUP			ACUP			-			ACUP	ACUP	ACUP			17.110.482 Marina support services.	17.415.355 Marina support services.
316	Parks and open space	Р	Р	Р	Р	Р	Р	-			Р	Р	Р	Р	Р	17.110.535 Open space.	
318	Race track							4								17.110.644 Race track.	17.415.405 Race track
320	Recreational facilities, indoor	ACUP	С	C	ACUP	С	С				ACUP	C	С			17.110.647 Recreational facility, indoor.	17.415.410 Recreational facilities, indoor.
322	Recreational facilities, outdoor	C	С	C	C	С	C				C	C	C			17.110.648 Recreational facility, outdoor.	17.415.415 Recreational facilities, outdoor.
324	Shooting/gun facility, indoor															17.110.678 Shooting/gun facility, indoor.	17.415.485 Shooting/gun facility, indoor.
326	Shooting/gun facility, outdoor															17.110.679 Shooting/gun facility, outdoor.	17.415.490 Shooting/gun facility, outdoor.
328	Zoo, aquarium	ACUP														17.110.086 Aquarium, arboretum, botanical garden, zoo.	17.415.595 Zoo, aquarium
	INSTITUTIONAL USES										1						
400	Government/public structures	Р	С	C	Р	С	C	See section 17.700 Appendix F	See section 17.700 Appendix F	See section 17.700 Appendix F	P	C	C	Р	P	17.110.304 Government/public structures.	17.415.245 Government/public structures.
402	High-risk secured facility							-								17.110.335 High-risk secured facility.	17.415.270 High-risk secured facilities.
404	Hospital							4								17.110.360 Hospital.	17.415.280 Hospital.
406	Places of worship	ACUP	С	C	ACUP	С	C				ACUP	С	C			17.110.600 Places of worship.	17.415.395 Places of worship.
408	Public facilities (greater than 300 square feet).	ACUP	ACUP	ACUP	ACUP	ACUP	ACUP				ACUP	ACUP	ACUP	ACUP	ACUP	17.110.640 Public facilities.	17.415.400 Public facilities.
409	Public facilities (300 square feet or less).	Р	Р	Р	Р	Р	Р				Р	Р	Р	Р	Р	17.110.640 Public facilities.	17.415.400 Public facilities.
410	School, elementary and middle school/junior high	ACUP	С	С	ACUP	С	C				ACUP	C	C	ACUP	ACUP	17.110.670 School, elementary and middle school/junior high.	17.415.460 School, elementary, middle school, or junior high.
412	School, high school	ACUP			ACUP						ACUP			ACUP	ACUP	17.110.670 School, high school.	17.415.465 School, high school.
414	School, college/vocational – less than 8,000 s.f.	ACUP			ACUP						ACUP			ACUP	ACUP	17.110.670 School, college/ vocational school	17.415.120 College/vocational school.
416	School, college/vocational school – 8,000 s.f. or greater															17.110.670 School, college/vocational school.	17.415.120 College/vocational school.

440	a			-	-			1						-		15 110 (51 0	
418	Secure community transition facility															17.110.671 Secure community transition facility.	17.415.470 Secure community transition facility.
420	Transportation terminals, marine	С			C						C					17.110.727 Transportation terminals, marine.	17.415.555 Transportation terminals, marine
422	Transportation terminals, non-marine	ACUP			ACUP						ACUP			ACUP	ACUP	17.110.728 Transportation terminals, non-marine.	17.415.560 Transportation terminals, non-marine
424	Wireless communications facilities	Р	Р	Р	Р	Р	Р				Р	Р	Р	Р	Р	17.110.770 Wireless communication facility.	17.415.585 Wireless communications facilities
	INDUSTRIAL USES														•		
500	Airports		-	-				See section 17.700 Appendix F	See section 17.700 Appendix F	See section 17.700 Appendix F				C	С	17.110.053 Airport.	17.415.045 Airport.
502	Boat yard	ACUP												Р	Р	17.110.120 Boat yard.	17.455.085 Boat Yard
504	Cemeteries							-								17.110.163 Cemeteries.	17.415.105 Cemeteries.
506	Contractor's storage yard	С				С	С							Р		17.110.195 Contractor's storage yard.	17.415.130 Contractor's storage yard.
508	Food and beverage production, less than 4,000 s.f.													Р	Р	17.110.279 Food and beverage production.	17.415.205 Food and beverage production.
510	Food and beverage production, 4,000 to 9,999 s.f.													ACUP	ACUP	17.110.279 Food and beverage production.	17.415.205 Food and beverage production.
512	Food and beverage production, 10,000 s.f. or greater													C	С	17.110.279 Food and beverage production.	17.415.205 Food and beverage production.
514	Fuel distributors													Р	ACUP	17.110.291 Fuel distributors.	17.415.215 Fuel distributors.
516	Funeral homes	С			С	С	C				С			Р	Р	17.110.294 Funeral home.	17.415.225 Funeral homes.
518	Helicopter pads													С	C	17.110.333 Helicopter pads.	17.415.265 Helicopter pads.
520	Manufactured home, mobile home, park model, tiny home - sales															17.110.472 Manufactured home, mobile home, park models, tiny homes sales.	17.415.310 Manufactured home, mobile home, park models, tiny homes sales
522	Manufacturing and fabrication, hazardous													C	С	17.110.473 Manufacturing and fabrication.	17.415.315 Manufacturing and fabrication, hazardous
524	Manufacturing and fabrication, heavy													C	С	17.110.473 Manufacturing and fabrication.	17.415.320 Manufacturing and fabrication, heavy.

		-				_	1	-	-			
526	Manufacturing and fabrication, light		 	 					P	Р	17.110.473 Manufacturing and fabrication.	17.415.325 Manufactu fabrication, light.
528	Manufacturing and fabrication, medium		 	 					ACUP	ACUP	17.110.473 Manufacturing and fabrication.	17.415.330 Manufacture fabrication, medium.
530	Marijuana processor		 	 					Р	Р	17.110.475 Marijuana processor.	17.415.335 Marijuana processor.
532	Marijuana producer, Tier 1		 	 					Р	Р	17.110.476 Marijuana producer.	17.415.340 Marijuana producer.
534	Marijuana producer, Tier 2	-	 	 					Р	Р	17.110.476 Marijuana producer.	17.415.340 Marijuana producer.
536	Marijuana producer, Tier 3		 	 					Р	Р	17.110.476 Marijuana producer.	17.415.340 Marijuana producer.
538	Recycling centers		 	 					ACUP		17.110.653 Recycling Center	17.415.420 Recycling
540	Rock crushing		 	 					С	С	17.110.665 Rock crushing.	17.415.455 Rock crush
542	Slaughterhouse or animal processing		 	 					ACUP	ACUP	17.110.689 Slaughterhouse or animal processing.	17.415.505 Slaughterh animal processing.
544	Storage, hazardous materials		 	 					C	Р	17.110.692 Storage, hazardous materials.	17.415.515 Storage, ha materials.
546	Storage, indoor		 	 					Р	Р	17.110.695 Storage, indoor.	17.415.520 Storage, in
548	Storage, outdoor		 	 					Р		17.110.696 Storage, outdoor.	17.415.525 Storage, ou
550	Top soil production, stump grinding, firewood cutting, and composting		 	 					Р		17.110.718 Top soil production.	17.415.535 Top soil production, stump grin firewood cutting, and composting.
552	Transshipment facilities, including docks, wharves, marine rails, cranes, and barge facilities		 	 					С	С	17.110.729 Transshipment facilities.	17.415.565 Transshipn facilities, including do wharves, marine rails, and barge facilities.
554	Warehousing and distribution		 	 					Р	Р	17.110.743 Warehousing and distribution.	17.415.580 Warehousi distribution.
556	Wrecking yards and junk yards	-	 	 					ACUP	ACUP	17.110.783 Wrecking yard.	17.415.590 Wrecking and junk yards.
	RESOURCE				•							
600	Aggregate extractions sites		 -	 	 n See See section section 0 17.700 17.700 dix Appendix E				C	С	17.110.050 Aggregate extractions sites.	17.415.035 Aggregate extractions sites.

602	Agricultural use, primary		Р	Р	-	Р	Р					Р	Р	Р	Р	17.455.030 Definitions	17.415.040 Agricultural use, primary.
604	Aquaculture practices		ACUP	ACUP		ACUP	ACUP							ACUP		17.110.085 Aquaculture practices.	17.415.075 Aquaculture practices.
606	Forestry															17.110.280 Forestry.	17.415.210 Forestry.
608	Shellfish/fish hatcheries and processing facilities	С			-									С		17.110.675 Shellfish/fish hatcheries and processing facilities.	17.415.480 Shellfish/fish hatcheries and processing facilities.
	ACCESSORY USES								1								
700	Accessory use or structure	Р	P	Р	Р	P	Р	See section 17.700 Appendix F	See section 17.700 Appendix F	See section 17.700 Appendix F	Р	Р	Р	P	Р	17.110.030 Accessory use or structure.	17.415.020 Accessory use or structure.
	TEMPORARY USES																
800	Special care units residence	Р	Р	Р	-	P	Р				Р	Р	Р			17.110.690 Special care residence.	17.415.510 Special care residence.
802	Temporary offices and model homes	С				ACUP	ACUP							ACUP	ACUP	17.110.709 Temporary offices and model homes.	17.415.530 Temporary offices and model homes.
804	Transitory accommodations, single family residence	Р	Р	Р	Р	Р	Р				Р	Р	Р	Р	Р	17.110.726 Transitory accommodations.	17.415.550 Transitory accommodations
806	Transitory accommodations, small, large, safe parks, and indoor	Р	Р	Р	Р	Р	Р				Р	Р	Р	Р	Р	17.110.726 Transitory accommodations.	17.415.550 Transitory accommodations

 Page left intentionally blank.

# Section 183: Kitsap County Code Section 17.410.050 "Footnotes for zoning use tables", last amended by Ordinance 587-2020 is amended as follows:

3 Where noted on the preceding use tables, the following additional restrictions apply:

5	W HOLU	noted on the preceding use tubles, the following additional restrictions apply.
4	1.	The use is subject to special provisions in Chapter 17.415 'Special provisions' that may
5		change to the level of permit review indicated above. All applicable requirements shall
6		govern a use whether specifically identified in this chapter or not. Where applicable
7		subject to Section 17.410.060, Provisions applying to special uses.
8	2.	Parcels located within the boundary of the Port Gamble Redevelopment Plan approved
9		pursuant to Section 17.360C.030 shall refer to Appendix F to determine allowed uses,
10		permits required, and definitions. All development of these uses must be consistent with
11		town development standards pursuant to Section 17.360C.020. All other chapters of
12		Kitsap County Code or an approved development agreement not included in Appendix F
13		shall still apply. Minimum setbacks shall be twenty feet from any abutting right-of-way
14		or property line; provided, however, advertising for sale of products shall be limited to
15		two on-premises signs each not exceeding six square feet.
16	3.	When located within urban growth areas (except UR), duplexes shall require five
17		thousand square feet of minimum lot area. Duplexes located in the UR zone or outside of
18		urban growth areas shall require double the minimum lot area required for the zone.
19		Pets and Exotic Animals. The keeping of pets, nontraditional pets and exotic animals is
20		subject to the following conditions:
21		a. Pets which are kept inside of a primary structure as household pets in aquariums,
22		terrariums, cages or similar containers shall not be limited in number by this section.
23		Other pets, excluding cats, which are kept indoors shall be limited to five;
24		b. Pets which are kept outside of the primary structure shall be limited to three per
25		household on lots less than twenty thousand square feet in area, only one of which
26		may be a nontraditional pet; five per household on lots of twenty thousand to thirty-
27		five thousand square feet, only two of which may be nontraditional pets; with an
28		additional two pets per acre of site area over thirty-five thousand square feet up to a
29		limit of twenty; and
30		c. No feeding area or structure used to house, confine or feed pets shall be located
31		closer than the minimum yard setbacks for the zone in which they are located. No
32		feeding area or structure used to house, confine or feed nontraditional pets or exotic
33		animals shall be located closer than fifty feet from any residence on adjacent property.
34	4.	No greater than two acres for the purpose of construction and maintenance of a timber
35		management road system, provided the total parcel is at least twenty acres.
36		Storage of junk motor vehicles on any property outside of a legally constructed building
37		(minimum of three sides and a roof) is prohibited, except where the storage of up to six
38		junk motor vehicles meets one of the following two conditions:
39		a. Any junk motor vehicle(s) stored outdoors must be completely screened by a sight-
40		obscuring fence or natural vegetation to the satisfaction of the director (a covering such
41		as a tarp over the vehicle(s) will not constitute an acceptable visual barrier). For the
42		purposes of this section, "screened" means not visible from any portion or elevation of
43		any neighboring or adjacent public or private property, easement or right-of-way; or
44		b. Any junk motor vehicle(s) stored outdoors must be stored more than two hundred
45		fifty feet away from all property lines.

1	c. Environmental Mitigation Agreement. The owner of any such junk motor vehicle(s)
2	must successfully enter into an environmental mitigation agreement with the
$\frac{2}{3}$	department of community development (the "department") regarding the property
4	where such vehicle(s) will be located or stored.
5	i. An environmental mitigation agreement between a property owner and the
6	department is required before the outdoor storage of up to six screened junk motor
7	vehicles will be approved. A property owner may enter into such agreement with the
8	department for a one-time fee of \$10.00 per vehicle, the proceeds of which shall be
9	used to assist with clean-up costs associated with the administration of Chapter 9.56.
10	ii. In order to mitigate any potential environmental impact from the storage of these
11	junk motor vehicles, the property owner must agree to institute one of the following
12	two preventative measures:
12	(a) Each junk motor vehicle must be drained of all oil and other fluids
13 14	including, but not limited to, engine crankcase oil, transmission fluid, brake
14	fluid and radiator coolant or antifreeze prior to placing the vehicle on site; or
16	(b) Drip pans or pads must be placed and maintained underneath the radiator,
10	engine block, transmission and differentials of each junk motor vehicle to
17	collect residual fluids.
18 19	
19 20	(c) Either preventative measure shall require that the owner of such vehicle(s) clean up and properly dispose of any visible contamination resulting from the
20 21	
	storage of junk motor vehicles. The agreement will require the property owner
22	to select one of the two preventative measures and to allow for an initial
23	inspection of the property by the department to assure that the preventative
24	measure has been implemented to the satisfaction of the department. By
25	entering into the agreement, the property owner further agrees to allow the
26	department entry onto the property on an annual basis for reinspection to
27	assure compliance with the approved agreement. If a property is found to be in
28	compliance with the terms of the agreement for two consecutive inspections,
29	the department may waive the annual inspection requirement. A property
30	owner found to be in violation of the agreement may be issued a civil
31	infraction pursuant to this section and could later be deemed a nuisance in
32	accordance with Chapter 9.56.
33	5. Provided public facilities do not inhibit forest practices.
34	In urban zones, all new residential subdivisions, single-family or multifamily
35	developments are required to provide an urban level of sanitary sewer service for all
36	proposed dwelling units unless exemptions identified in Section 17.460.020 allow for
37	the implementation of a dry sewer.
38	6. Where permitted, automobile service stations shall comply with the following
39	provisions:
40	a. Sale of merchandise shall be conducted within a building, except for items used for the
41	maintenance and servicing of automotive vehicles;
42	b. No automotive repairs other than incidental minor repairs or battery or tire changing
43	shall be allowed;
44	c. The station shall not directly abut a residential zone; and
45	d. All lighting shall be of such illumination, direction, and color as not to create a nuisance
46	on adjoining property or a traffic hazard.

1	7.	<u>Reserved.</u>
2	8.	A veterinary clinic, animal hospital or wildlife shelter shall not be located within fifty
3		feet of a lot line in the rural protection (RP) or rural residential (RR) zones except within
4		the boundary of a town master plan approved pursuant to Section 17.360C.030. In
5		addition, the applicant may be required to provide additional measures to prevent or
6		mitigate offensive noise, odor, light and other impacts.
7	<u>9.</u>	Veterinary clinics and animal hospitals are allowed, provided a major part of the site
8		fronts on a street and the director finds that the proposed use will not interfere with
9		reasonable use of residences by reason of too close proximity to such residential uses, or
10		by reason of a proposed exterior too different from other structures and character of the
11		neighborhood. All activities shall be conducted inside an enclosed building.
12	10	A cemetery, crematorium, mausoleum, or columbarium shall have its principal access
13		on a county roadway with ingress and egress so designed as to minimize traffic
14		congestion, and shall provide required off-street parking spaces. No mortuary or
15		crematorium in conjunction with a cemetery is permitted within two hundred feet of a lot
16		in a residential zone.
17	11.	A circus, carnival, animal display, or amusement ride may be allowed through a Type I
18		administrative review in all industrial zones and any commercial zones, except
19		neighborhood commercial (NC), Keyport village commercial (KVC), or Manchester
20		village commercial (MVC) for a term not to exceed ninety days, with a written approval
21		of the director. The director may condition such approval as appropriate to the site. The
22		director's decision may be appealed to the hearing examiner.
23	12	All buildings and activities shall be set back a minimum of fifty feet in FRL, MRO,
24		RW, RP, RR, RCO, RI or parks zones and thirty-five feet in all other zones from a side or
25		rear lot line. All such uses shall access directly to a county right-of-way determined to be
26		adequate by the county engineer except when included within the boundary of a town
27		master plan approved pursuant to Section 17.360C.030 and be able to provide access
28		without causing traffic congestion on local residential streets. Any such use shall not be
29		materially detrimental to any adjacent (existing or future) residential development due to
30		excessive traffic generation, noise, light or other circumstances. The director may
31		increase setback, buffer and landscaping standards or impose other conditions to address
32		potential impacts.
33	13	Heliports for the purpose of medical emergency facilities may be permitted in certain
34		zones subject to a conditional use permit. All private landing strips, runways, and
35		heliports shall be so designed and oriented that the incidences of aircraft passing directly
36		over dwellings during their landing or taking off patterns are minimized. They shall be
37		located so that traffic shall not constitute a nuisance to neighboring uses. The proponents
38		shall show that adequate controls or measures will be taken to prevent offensive noise,
39	1.4	vibrations, dust, or bright lights.
40	14.	In those zones that prohibit residential uses, family day-care centers are only allowed in
41		existing residential structures. Day-care centers shall have a minimum site size of ten
42		thousand square feet and shall provide and thereafter maintain outdoor play areas with a
43		minimum area of seventy-five square feet per child of total capacity. A sight-obscuring
44		fence of at least four feet in height shall be provided, separating the play area from
45	15	abutting lots. Adequate off-street parking and loading space shall be provided.
46	15	Reserved.

1	16. The erection, construction, alteration, or maintenance of overhead or underground
2	utilities by a public utility, municipality, governmental agency, or other approved party
3	shall be permitted in any zone; provided, that any permanent above-ground structures not
4	located within a right-of-way or easement shall be subject to the review of the director.
5	Utility transmission and distribution lines and poles may exceed the height limits
6	otherwise provided for in this title. Water towers which exceed thirty-five feet in height,
7	solid waste collection, transfer and/or handling sites in any zone shall be subject to a
8	conditional use permit. These provisions do not apply to wireless communication
9	facilities, which are specifically addressed in Chapter 17.530.
10	17. Reserved.
11	18. One piece of heavy equipment may be stored in any single-family zone; provided, that
12	it is either enclosed within a permitted structure, or screened to the satisfaction of the
13	director.
14	19. All development within the Silverdale Design District boundaries must be consistent
15	with the Silverdale Design Standards.
16	20. Site plans for public schools shall include an area identified and set aside for the future
17	placement of a minimum of four portable classroom units. The area set aside may not be
18	counted towards meeting required landscaping or parking requirements.
19	21. Outdoor contractors' storage yards accessory to a primary residence shall be limited to
20	not more than ten heavy equipment vehicles or heavy construction equipment. The use
21	shall be contained outside of required setbacks within a contained yard or storage
22	building. The storage yard and/or building shall be screened from adjacent properties
23	with a screening buffer a minimum of twenty-five feet in width and capable of providing
24	functional screening of the use. Minimum lot size shall be one hundred thousand square
25	feet.
26	22. Stump grinding, soil-combining and composting in rural protection and rural residential
27	zones must meet the following requirements:
28	a. The subject property(ies) must be one hundred thousand square feet or greater in size;
29	b. The use must take direct access from a county-maintained right-of-way;
30	c. A fifty-foot natural vegetation buffer must be maintained around the perimeter of the
31	property(ies) to provide adequate screening of the use from neighboring properties;
32	d. The subject property(ies) must be adjacent to an industrial zone or a complementary
33	public facility such as a sewage treatment plant or solid waste facility;
34	e. The proposed use must mitigate noise, odor, dust and light impacts from the project; and
35	f. The use must meet all other requirements of this title.
36	23. Home businesses located in the forest resource lands (FRL) must be associated with
37	timber production and/or harvest.
38	24. Mobile homes are prohibited, except in approved mobile home parks.
39	25. All uses must comply with the town development objectives of Section 17.360C.020.
40	26. Single-family detached dwellings shall only be allowed when the existing parcel size as
41	of August 31, 2016, would only allow the development of one dwelling unit.
42	27. Subject to the temporary permit provisions of Chapter 17.105.
43	28. Allowed only within a commercial center limited in size and scale (e.g., an intersection
44	or corner development).
45	29. Reserved.

30	. The Design Standards for the Community of Kingston set forth policies and regulations
	for properties within the downtown area of Kingston. All development within this area
	must be consistent with these standards in Chapter 17.700, Appendix C1.
31	. Uses permitted only if consistent with an approved master plan pursuant to Chapter
	17.440. Where a master plan is optional and the applicant chooses not to develop one, all
	uses shown as permitted require an administrative conditional use permit.
32.	. For properties with an approved master plan, all uses requiring a conditional use permit
	will be considered permitted uses.
33.	<ul> <li>Must be located and designed to serve adjacent area.</li> </ul>
34	Bed and breakfast houses or vacation rentals with one to four rooms require an
	administrative conditional use permit; bed and breakfast houses with five or more rooms
	require a hearing examiner conditional use permit. Bed and breakfast houses serving
	meals to patrons other than overnight guests require a hearing examiner conditional use
	permit.
35.	. The use shall be accessory and shall not occupy more than twenty-five percent of the
	project area.
36	Requires a conditional use permit when abutting SVR or SVLR zone.
37	. The overall project shall include a residential component. A mixed use project shall be
	required to meet the minimum density for the zone in which it is located.
38.	Customer service oriented uses over five thousand square feet are prohibited.
39	Reserved.
40	Self-storage facilities must be accessory to the predominant residential use of the
	property, sized consistently for the number of lots/units being served and may serve only
	the residents of the single-family plat or multifamily project.
41.	Adult family homes serving one to six residents (excluding proprietors) are permitted
	uses. Adult family homes serving more than six applicable residents (excluding
	proprietors) require an administrative conditional use permit (ACUP).
42	All business, service repair, processing, storage, or merchandise display on property
	abutting or across the street from a lot in any residential zone shall be conducted wholly
	within an enclosed building unless screened from the residential zone by a sight-
	obscuring fence or wall.
43.	Where a family member is in need of special, frequent and routine care and assistance
	by reason of advanced age or ill health, a manufactured home or mobile home may be
	placed upon the same lot as a single-family dwelling for occupancy by the individual
	requiring or providing such special care subject to the following limitations:
a.	Not more than two individuals shall be the recipients of special care;
	No rent, fee, payment or charge in lieu thereof may be made for use of the single-family
	dwelling or manufactured/mobile home as between the recipients or providers of special
	care;
<u>с. </u>	The manufactured/mobile home must meet the setback requirements of the zone in
	which it is situated:
d_	A permit must be obtained from the director authorizing such special care
<del></del>	manufactured/mobile home. Such permit shall remain in effect for one year and may,
	upon application, be extended for one-year periods, provided there has been compliance
	with the requirements of this section;
	when the requirements of this section,

1	e. The manufactured/mobile home must be removed when the need for special care ceases;
2	and
3	f. Placement of the manufactured/mobile home is subject to applicable health district
4	standards for water service and sewage disposal.
5	44. Certain development standards may be modified for mixed use developments, as set
6	forth in Section 17.420.035 and Chapter 17.430.
7	45. Reserved.
8	46. Allowed only as an accessory use to a park or recreational facility greater than twenty
9	acres in size except when included within the boundaries of a town master plan approved
10	pursuant to Section 17.360C.030. If included within a town master plan boundary, the use
11	shall not include more than sixty spaces per five acres. All use of recreational vehicles
12	must be transient in nature.
13	47. As a conditional use, UM and UH zones adjacent to a commercial zone may allow
14	coordinated projects that include commercial uses within their boundaries. Such projects
15	must meet the following conditions:
16	a. The project must include a combination of UM and/or UH and commercially zoned land;
17	b. The overall project must meet the density required for the net acreage of the UM or UH
18	zoned land included in the project;
19	c. All setbacks from other residentially zoned land must be the maximum required by the
20	zones included in the project;
21	d. Loading areas, dumpsters and other facilities must be located away from adjacent
22	residential zones; and
23	e. The residential and commercial components of the project must be coordinated to
24	maximize pedestrian connectivity and access to public transit.
25	48. Within urban growth areas, all new residential subdivisions, single-family or
26	multifamily developments are required to provide an urban level of sanitary sewer service
27	for all proposed dwelling units unless exemptions identified in Section 17.460.020 allow
28	for the implementation of a dry sewer.
29	49. Mixed use development is prohibited outside of urban growth areas.
30	50. The Manchester Design Standards sets forth policies and regulations for properties
31	within the Manchester village commercial (MVC) zone. All developments within the
32	MVC zone must be consistent with the standards found in Chapter 17.700, Appendix C4.
33	51. Storage of shipping containers is prohibited unless allowed as part of a land use permit
34	and/or approval. Placement of storage containers allowed only with an approved
35	temporary permit subject to the provisions of Section 17.105.090(I).
36	52. Aggregate production and processing only. Allowed only if directly connected to an
37	approved surface mining permit approved by the Washington State Department of
38	Natural Resources (DNR).
39	53. Commercial or industrial uses otherwise prohibited in the zone may be allowed as a
40	component of a home business subject to the requirements of Section 17.410.060(B).
41	54. The gross floor area shall not exceed four thousand square feet.
42	55. Auction house and all items to be auctioned shall be fully enclosed within a structure.
43 44	56. There shall be no more than six rental vehicles kept on site. Additional rental car
	inventory shall be kept at an off-site location consistent with the Kitsap County Code.
45 46	57. Unless the permit application is a Type III quasi-judicial action, when a component of development located within a commercial or industrial zone involves the conversion of
46	development located within a commercial or industrial zone involves the conversion of

1	previously undeveloped land, land developed with a residential use, or land developed
2	with a less intensive use which abuts a residential zone, it shall be treated as a Type II
3	administrative decision.
4	58. In addition to the other standards set forth in the Kitsap County Code, espresso stands
5	are subject to the following conditions:
6	a. Drive aisles/stacking lanes shall be designed to accommodate a minimum of three
7	vehicles per service window/door (i.e., eight and one-half feet in width and sixty feet in
8	length) with direct access to the service window. The drive aisles/stacking lanes shall be
9	designed to prevent any vehicles from interfering with public or private roadways,
10	pedestrian circulation, traffic circulation, parking areas or other required development
11	amenities.
12	b. Subject to provisions set forth in Chapter 17.490, drive aisles and parking areas must
13	also be paved in urban growth areas and include, at minimum, hard compacted surfaces
14	in rural areas. Such surfaces must be addressed with required drainage facilities. A joint
15	parking agreement shall be required if parking cannot be accommodated on site.
16	c. All structures must be permanently secured to the ground.
17	d. Restroom facilities must be available for employees. Portable or temporary restroom
18	facilities shall not be used to meet this requirement.
19	59. Reserved.
20	60. All development in Illahee shall be consistent with the Illahee Community Plan.
21	61. Use prohibited in the Waaga Way Town Center area (see the Silverdale Design
22	Standards).
23	62. General retail merchandise stores greater than one hundred twenty-five thousand square
24	feet in size are prohibited in the Waaga Way Town Center area (see the Silverdale Design
25	Standards). Additional square footage may be allowed for projects greater than twenty-
26	five acres in size.
27	63. Reserved.
28	64. When a component of development is located within the rural commercial or rural
29	industrial zone and involves the conversion of previously undeveloped land, land
30	developed with a residential use, or land developed with a less intensive use which abuts
31	a residential zone, it shall be treated as a Type III hearing examiner decision.
32	65. No car washes allowed in RCO or RI.
33	66. Personal service businesses in the RCO are limited to four chairs and are intended for
34	local use only.
35	67. No aquariums are allowed in the RCO zone. Galleries, museums, historic and cultural
36	exhibits should be geared toward the character of the rural area, rural history, or a rural
37	lifestyle.
38	68. In the RI zone, warehousing and distribution should be focused on agricultural, food, or
39	forestry uses only.
40	69. In the RI zone, cold storage facilities are only allowed for agricultural and food uses.
41	70. In the RCO and RI zones, slaughterhouses and animal processing may have a retail
42	component not to exceed four thousand square feet.
43	71. In the RCO zone, custom art and craft stores are limited to studio type and size only.
44	72. Must be accessory to an immediate primary use.
45	73. Heavy construction, farming and forestry equipment only.
46	74. Allowed for existing airports only.

1	75. All storage must be screened from public view by a twenty-five-foot buffer in order to
2	meet rural compatibility. Applicant must also demonstrate how the storage would serve
3	the immediate population.
4	<del>76.</del>
5	0 - 4,000 square feet $= P$
6	4,001 - 10,000 square feet $-$ ACUP
7	10,001 - 15,000 square feet = C
8	15,001 square feet and above = X
9	
10	77. Reserved.
11	78. Reserved.
12	79. No residential uses are allowed within the portion of the Gorst urban growth area
13	between the Sinclair Inlet shoreline and State Highways 3 and 16.
14	80. Use prohibited within the Gorst urban growth area.
15	81. Use permitted outright in the Gorst urban growth area.
16	82. Use requires a conditional use permit in the Gorst urban growth area.
17	83. In the Gorst urban growth area, must take access from state route. Auto uses with
18	underground storage tanks (such as gas stations) shall not be located in the Gorst Creek
19	floodplain.
20	84. Use prohibited on the Central Kitsap Community Campus. (See the Silverdale Design
21	Standards.)
22	85. Use requires an administrative conditional use permit (ACUP) or hearing examiner
23	conditional use permit (C) if located on the Central Kitsap Community Campus. (See
24	Silverdale Design Standards.)
25	86. If located on the Central Kitsap Community Campus, any mixed use development must
26	be in a single building, and total floor area devoted to commercial uses shall not exceed
27	seventy percent. Other mixed use development standards and waivers set forth in Section
28	17.420.035 shall not apply to the Central Kitsap Community Campus. (See Silverdale
29	Design Standards.)
30	87. If located on the Central Kitsap Community Campus, retail/office uses are allowed if
31	accessory and directly related to priority public or community uses. (See the Silverdale
32	Design Standards.)
33	88. Uses allowed on the Poplar's property, as defined by the Silverdale Design Standards,
34	shall not be subject to footnotes 84 through 87 until such time it is substantially
35	redeveloped; but will be subject to all special provisions of this title.
36	89. Reserved.
37	90. Equipment storage located externally is not allowed.
38	91. Permitted in the Manchester village commercial zone if less than five thousand square
39	feet.
40	92. Drive-through lanes are not allowed.
41	93. Terminals or facilities for motorized equipment are not allowed.
42	94. Any combination of structures shall not exceed five thousand square feet. Zoos and
43	aquariums are prohibited.
44	95. Allowed on all port district owned property.
45	96. Reserved.

1	<del>97. Cot</del>	tage housing is an allowed use in conjunction with congregate care facilities and
2		be reviewed under the congregate care facility permit review process.
3	<u>98. Nur</u>	nber of individual boarding rooms may not exceed the maximum density for the
4	zone (	or six boarding rooms, whichever is greater.
5	99. The	number of individual boarding rooms must meet the minimum density for the zone
6	or equ	al six boarding rooms, whichever is greater.
7	100. Al	lowed only as micro-gyms less than five thousand square feet in size. All other
8	fitnes	s centers are prohibited.
9	<u>101. Tr</u>	ansitory accommodations allowed only pursuant to Chapter 17.505.
10	<u>102. Bo</u>	parding houses must have health district approval prior to occupancy.
11	<u>103. Al</u>	lowed only within the boundary of a town master plan approved pursuant to Section
12	<del>17.36</del>	<del>0C.030.</del>
13	<u>104. Al</u>	lowed only within the boundary of a town master plan approved pursuant to Section
14	17.36	0C.030 on parcels of five acres or larger with all uses set back one hundred feet
15	from :	all parcels not included within the boundary.
16	<u>105. Al</u>	lowed only within the boundary of a town master plan approved pursuant to Section
17	17.36	0C.030, and where uses are limited to the manufacture of agricultural products.
18	<u>106. Al</u>	lowed only within the boundary of a town master plan approved pursuant to Section
19	17.36	0C.030, and where such uses are secondary to a primary agricultural or recreational
20	use of	the property and shall not exceed fifty total seats and/or five thousand square feet
21	of gro	oss floor area.
22	<u>107.</u> Dr	ive-in and drive-through service is prohibited.
23	108. No	tification to the Port Gamble/S'Klallam and Suquamish Tribes is required by the
24	applic	cant prior to determination of complete application. Written proof of notification is
25	requir	ed.
26	G	
26		Kitsap County Code Section 17.410.060 "Provisions applying to special uses",
27	last amended	d by Ordinance 574-2019 is repealed.
28	NEW SECT	ION. Section 185: A new chapter '17.415 Allowed Use Standards' is added to
29		ap County Code, "Zoning," as follows:
30		
31		Chapter 17.415
32		Allowed Use Standards
33		
34	Sections:	
35	Sections.	
36	17.415.005	Purpose.
37	17.415.010	Accessory Dwelling Unit (ADU) located in an Urban Growth Area.
38	17.415.015	Accessory Dwelling Unit (ADU) located outside an Urban Growth Area.
39	17.415.020	Accessory use or structure.
40	17.415.025	Adult entertainment.
41	17.415.030	Adult family home.
42	17.415.035	Aggregate extractions sites.
43	17.415.040	Agricultural use, primary.
44	17.415.045	Airport.
45	17.415.050	Arboreta, botanical gardens.

1	17.415.055	Auction house.
2	17.415.060	Automobile, mobile home, recreational vehicle, or boat sales.
3	17.415.065	Automobile, recreational vehicle or boat rentals.
4	17.415.070	Automobile or recreational vehicle repair.
5	17.415.075	Aquaculture practices.
6	17.415.080	Bed and breakfast house.
7	17.455.085	Boat Yard.
8	17.415.090	Campground.
9	17.415.095	Car washes.
10	17.415.100	Caretaker dwelling.
11	17.415.105	Cemeteries.
12	17.415.110	Clinic.
13	17.415.115	Club.
14	17.415.120	College/vocational school.
15	17.415.125	Conference center.
16	17.415.130	Contractor's storage yard.
17	17.415.135	Cottage housing development.
18	17.415.140	Day-care center.
19	17.415.145	Day-care center, home based.
20	17.415.150	Dispatch facility.
21	17.415.155	Drinking establishments.
22	17.415.160	Duplex.
23	17.415.165	Entertainment facility, indoor.
24	17.415.170	Entertainment facility, outdoor.
25	17.415.175	Equipment sales, rentals and repair, heavy.
26	17.415.180	Equipment sales, rentals and repair, light.
27	17.415.185	Equipment sales, rentals and repair, recreational.
28	17.415.190	Espresso stands.
29	17.415.195	Event facility.
30	17.415.200	Fitness center.
31	17.415.205	Food and beverage production.
32	17.415.210	Forestry.
33	17.415.215	Fuel distributors.
34	17.415.220	Fuel or charging stations.
35	17.415.225	Funeral homes.
36	17.415.230	General office and management services.
37	17.415.235	General retail merchandise stores.
38	17.415.240	Golf courses.
39	17.415.245	Government/public structures.
40	17.415.250	Group Living (1 to 6 rooms).
41	17.415.255	Group Living (7 or more rooms).
42	17.415.260	Guest house.
43 44	17.415.265	Helicopter pads.
44 45	17.415.270	High-risk secured facilities. Home business.
45 46	17.415.275 17.415.280	Home business. Hospital.
40	17.413.200	10spital.

1	17 115 205	Hotel/motel.
1	17.415.285	
2 3	17.415.290	Kennels, hobby.
	17.415.295	Kennels or pet day-cares.
4	17.415.300	Lumber and bulky building material sales.
5	17.415.305	Manufactured/mobile/RV/park-model/tiny home park.
6	17.415.310	Manufactured home, mobile home, park models, tiny homes sales.
7	17.415.315	Manufacturing and fabrication, hazardous.
8	17.415.320	Manufacturing and fabrication, heavy.
9	17.415.325	Manufacturing and fabrication, light.
10	17.415.330	Manufacturing and fabrication, medium.
11	17.415.335	Marijuana processor.
12	17.415.340	Marijuana producer.
13	17.415.345	Marijuana retailer.
14	17.415.350	Marinas.
15	17.415.355	Marina support services.
16	17.415.360	Mobile home.
17	17.415.365	Multiple family.
18	17.415.370	Nursery, retail.
19	17.415.375	Nursery, wholesale.
20	17.415.380	Off-street parking facilities.
21	17.415.385	Off-street parking facilities, structured.
22	17.415.390	Personal services.
23	17.415.395	Places of worship.
24	17.415.400	Public facilities and electric power and natural gas utility facilities, and
25	substations.	
26	17.415.405	Race track.
27	17.415.410	Recreational facilities, indoor.
28	17.415.415	Recreational facilities, outdoor.
29	17.415.420	Recycling center.
30	17.415.425	Research laboratory, less than 4,000 s.f.
31	17.415.430	Research laboratory, 4,000 to 9,999 s.f.
32	17.415.435	Research laboratory, 10,000 s.f. or greater.
33	17.415.440	Resort.
34	17.415.445	Restaurant, with drive-through service.
35	17.415.450	Restaurants, without drive-through service.
36	17.415.455	Rock crushing.
37	17.415.460	School, elementary, middle school, or junior high.
38	17.415.465	School, high school.
39	17.415.470	Secure community transition facility.
40	17.415.475	Shared work/maker space.
41	17.415.480	Shellfish/fish hatcheries and processing facilities.
42	17.415.485	Shooting/gun facility, indoor.
43	17.415.490	Shooting/gun facility, outdoor.
44	17.415.495	Single-family attached dwelling.
45	17.415.500	Single-family detached dwelling (includes manufactured homes).
46	17.415.505	Slaughterhouse or animal processing.

# 1/19/2022

Zoning Use Tables Ordinance

- 1 17.415.510 Special care residence.
- 2 17.415.515 Storage, hazardous materials.
- 3 17.415.520 Storage, indoor.
- 4 17.415.525 Storage, outdoor.
- 5 17.415.530 Temporary offices and model homes.
- 6 17.415.535 Top soil production, stump grinding, firewood cutting, and composting.
- 7 17.415.540 Tourism facilities, including outfitter and guide facilities.
- 8 17.415.545 Tourism facilities, including seaplane and tour boat terminals.
- 9 17.415.550 Transitory accommodations.
- 10 17.415.555 Transportation terminals, marine.
- 11 17.415.560 Transportation terminals, non-marine.
- 12 17.415.565 Transshipment facilities, including docks, wharves, marine rails, cranes, and
- 13 barge facilities.
- 14 17.415.570 Vacation Rentals.
- 15 17.415.575 Veterinary clinics/animal hospitals/wildlife shelter.
- 16 17.415.580 Warehousing and distribution.
- 17 17.415.585 Wireless communications facilities.
- 18 17.415.590 Wrecking yards and junk yards.
- 19 17.415.595 Zoo, aquarium.

#### 20 17.415.005 Purpose.

- 21 This chapter establishes special provisions for allowed uses identified in Sections 17.410.042
- through 17.410.048. In addition to other standards and requirements imposed by this title and
- 23 other requirements in the Kitsap County Code, all uses shall comply with the provisions stated
- 24 herein. Should a conflict arise between the requirements of this Chapter and other requirements
- 25 of the Kitsap County Code, the most restrictive shall apply.

#### 26 17.415.010 Accessory Dwelling Unit (ADU) located in an Urban Growth Area.

- 27 To encourage the provision of affordable housing, an Accessory Dwelling Unit (ADU) located in
- 28 an Urban Growth Area (UGA) shall meet the following criteria:
- A. Number. The number of ADU's, attached or detached, shall not exceed two per lot.
- B. Location. An ADU shall be located to not preclude future subdivision of the lot to meet
   minimum density for the zone.
- 32 C. Access. Access to the lot shall use the same entrance as the primary residence unless Kitsap
   33 County Code allows for multiple access points to the lot for a single family dwelling.
- D. Water. The ADU shall comply with regulations that govern water provisions.
- E. Sewage. The ADU shall provide an urban level of sanitary sewer service.
- F. Design standards. Unless otherwise noted in this section, an ADU shall meet the design standards of the underlying zone and design districts.
- G. Size. Dimensions are determined by interior measurements. An ADU shall not exceed 1000
  sf or 60 % of the habitable area of the primary dwelling, whichever is smaller. The Director
  may allow equal square footage for the primary dwelling and the ADU if the ADU is located
  completely on a single floor of the existing residence.
- 42 H. Parking. The site shall comply with Chapter 17.490 'Off-street parking and loading'.
- 43 1. A single ADU on a lot is not required to provide the additional off-street parking space
  44 specified in Chapter 17.490 'Off-street parking and loading' if one of the following criteria is
  45 met:
- 46 a. the primary dwelling unit meets all parking requirements;

1 b. on-street parking is available; or 2 c. the ADU is within a quarter mile of a transit stop. 3 2. The second ADU shall provide one (1) off-street parking space in addition to that which is 4 required for the primary dwelling unit. 5 I. Additional Standards. An ADU shall provide urban services and comply with the provisions 6 of Kitsap County Code, including but not limited to, setbacks, height, and lot coverage. 7 J. Existing, unpermitted ADU's shall acquire a permit through the provisions of this chapter and 8 chapter 17.410 'Allowed uses'. 9 17.415.015 Accessory Dwelling Unit (ADU) located outside an Urban Growth Area. 10 A. In order to encourage the provision of affordable housing an Accessory Dwelling Unit (ADU), attached, located outside an Urban Growth Area (UGA) may be located in residential 11 12 zones, subject to the following criteria: 13 1. ADU, attached shall be located within an owner-occupied primary residence; 14 2. ADU, attached are limited in size to no greater than fifty percent of the habitable area of 15 the primary residence; 16 3. The ADU, attached are subject to applicable health district standards for water and 17 sewage disposal; 18 4. Only one ADU, attached shall be allowed per lot; 5. ADU, attached are to provide additional off-street parking with no additional street-side 19 20 entrance; and 21 6. ADU, attached are not allowed where an accessory dwelling unit exists. 22 7. Existing Unpermitted ADU, attached. Existing unpermitted ADU, attached may be 23 approved under the provisions of subsection (B)(11) of this section. 24 B. In order to encourage the provision of affordable housing an Accessory Dwelling Unit 25 (ADU), detached located outside an Urban Growth Area shall meet the following criteria: 26 1. Only one ADU shall be allowed per lot; 2. Owner of the property must reside in either the primary residence or the ADU; 27 28 3. The ADU shall not exceed fifty percent of the square footage of the habitable area of 29 primary residence or nine hundred square feet, whichever is smaller. Dimensions are 30 determined by interior measurements; 31 4. The ADU shall be located within one hundred fifty feet of the primary residence or shall 32 be the conversion of an existing detached structure (e.g., garage); 33 5. The ADU shall be designed to maintain the appearance of the primary residence; 34 6. All setback requirements for the zone in which the ADU is located shall apply; 35 7. The ADU shall meet the applicable health district standards for water and sewage 36 disposal; 37 8. No mobile homes or recreational vehicles shall be allowed as an ADU; 38 9. An ADU shall use the same side-street entrance as the primary residence and shall 39 provide additional off-street parking; and 40 10. An ADU is not permitted on the same lot where an Accessory Dwelling Unit, Attached 41 (ADU-A) exists. 42 11. Existing, Unpermitted Accessory Dwelling Units, Attached or Detached, located outside an Urban Growth Area. 43 44 a. Applicability. The provisions of this subsection shall only apply to property and 45 property owners who can establish all of the following criteria: i. The parcel is within the unincorporated area of Kitsap County; 46

1	ii. An accessory dwelling unit (ADU), attached or detached, or similar dwelling
2	previously defined as an accessory living quarters (ALQ) or an accessory rental unit
3	(ARU) is located on the parcel;
4	iii. The accessory dwelling has not received any prior review and/or approval by
5	Kitsap County;
6	iv. The property owner did not construct or cause to have the accessory dwelling
7	constructed;
8 9	v. The property owner did not own the property when the accessory dwelling was
9 10	constructed;
10	vi. The property owner exercised due diligence when purchasing the property with the existing accessory dwelling to discover whether or not the accessory dwelling was
11	approved when purchasing the property. Due diligence is presumed to have occurred
12	if the property owner can document the following conditions:
13 14	(a) That county tax records or parcel records contain no inquiry or other notice that
14	the ADU was unpermitted; and
15 16	(b) That the current owner requested and obtained a title report with no exceptions,
17	restrictions, enforcement actions, permitting or similar issues pertinent to the
18	ADU; and
19	(c) That the prior owner's property and improvement disclosures at the time of sale
20	did not indicate any permitting, compliance or similar issues pertinent to the
21	ADU; and
22	(d) That any third party involved in the sale or inspection of the ADU did not
23	disclose any permitting, compliance or other issues pertinent to the ADU;
24	vii. The parcel has a history of property tax assessment and a history of continuous tax
25	payments on the principal and the accessory dwelling;
26	viii. Acceptable documentation for subsections (B)(11)(a)(i) of this section may
27	include but is not limited to current or previous county assessment records, real
28	estate disclosure forms, listing agreements, records of sale, title reports and aerial
29	photography establishing compliance with the required conditions.
30	b. Application. Persons who meet the criteria of subsection (B)(11)(a) of this section
31	desiring to gain approval of their accessory dwelling shall make application to the
32	director of the department of community development on forms provided by the
33	department, with fees to be paid at the time of application as provided in subsection
34	(B)(11)(e) of this section. Such application shall be a Type II permit under Chapter
35	21.04.
36	c. Approval. The director, or his designee, is authorized to approve submitted applications
37	that satisfy all of the following criteria. When approved, the use shall be considered a
38	legal nonconforming use.
39	i. All the requirements of this section;
40	ii. All the applicable zoning, health, fire safety and building construction
41	requirements:
42	(a) The applicable requirements shall be those in effect when the accessory dwalling was constructed. The burden of proof of when the accessory dwalling
43 44	dwelling was constructed. The burden of proof of when the accessory dwelling was constructed shall be upon the applicant and may consist of dated agrical
44 45	was constructed shall be upon the applicant and may consist of dated aerial photography, tax assessments, surveys or similar documents.
40	photography, tax assessments, surveys of similar documents.

1	(b) If the applicant connet prove a data of construction, the applicable requirements
1	(b) If the applicant cannot prove a date of construction, the applicable requirements
2 3	shall be those currently in effect on the date of application.
	(c) If the applicant can only show a date range for construction, the applicable
4	requirements shall be the latest requirements of the range;
5	iii. Proof of adequate potable water;
6	iv. Proof of adequate sewage disposal systems for both the principal and the accessory
7	dwelling. Proof shall be shown by Kitsap County health district approval; and
8	v. Verification by Kitsap County inspection staff that the accessory dwelling is
9	habitable.
10	d. Variances.
11	i. When reviewing the application, the director is authorized to grant an administrative
12	variance to the requirements of subsection (B)(11)(c)(ii) of this section only when
13	unusual circumstances relating to the property cause undue hardship in the
14	application of subsection $(B)(11)(c)(ii)$ of this section. The granting of an
15	administrative variance shall be in the public interest. An administrative variance
16	shall be granted at the director's sole discretion only when the applicant has proven
17	all of the following:
18	(a) There are practical difficulties in applying the regulations of subsection
19	(B)(11)(c)(ii) of this section;
20	(b) The applicant did not create or participate in creating the practical difficulties;
21	(c) A variance meets the intent and purpose of this section;
22	(d) The variance will not be materially detrimental to the public welfare or injurious
23	to property in the vicinity or zone in which the property is located; and
24	(e) The variance is the minimum necessary to grant relief to the applicant.
25	ii. The director is authorized to require mitigation in connection with the
26	administrative variance to minimize the effect of the variance on surrounding
27	properties.
28	iii. In reviewing a request for an administrative variance, the director shall notify and
29	solicit comments from surrounding property owners of the application and the
30	intended variance and mitigation. The director shall consider such comments when
31	determining whether or not to approve the variance. The director is further
32	authorized to require mediation to resolve issues arising from the notification
33	process and the costs of such mediation shall be paid by the applicant.
34	iv. Variance requests submitted as part of this subsection shall be considered as part of
35	the original application and not subject to additional procedural or fee requirements.
36	e. Fees. Applicants shall pay a fee established by resolution at the time of application.
37	Additionally, applicants shall pay notification costs, reinspection fees, additional
38	review and other applicable fees in accordance with Chapter 21.10. Applicants may
39	initiate a staff consultation in considering or preparing an application under these
40	provisions. The staff consultation fee established in Chapter 21.10 shall not, however,
41	be credited towards any subsequent application submitted under these provisions.
42	f. Land Use Binder. Following approval of the accessory dwelling and any administrative
43	variance, the applicant shall record a land use permit binder with the county auditor
44	using forms provided by the Kitsap County department of community development.
45	g. Expiration. Qualifying property owners shall have one year from the time that the
45 46	noncompliant ADU is discovered to submit an application for approval of the ADU.
<del>4</del> 0	noncompliant ADO is discovered to submit an application for approval of the ADO.

#### 1 17.415.020 Accessory use or structure.

- 2 A. One piece of heavy equipment may be stored in any single-family zone; provided, that it is 3 either enclosed within a permitted structure, or screened to the satisfaction of the director.
- 4 B. Storage of shipping containers is prohibited unless allowed as part of a land use permit and/or
- 5 approval. Placement of storage containers allowed only with an approved temporary permit
- 6 subject to the provisions of Section 17.105.090(I).

#### 7 17.415.025 Adult entertainment.

- 8 A. The following uses are designated as adult entertainment uses:
  - 1. Adult bookstore;
- 10 2. Adult mini-motion picture theater;
- 3. Adult motion picture theater; 11
- 12 4. Adult novelty store; and
  - 5. Cabaret.

9

13

19

20

21

22

23

36

37 38

41

- 14 B. Restrictions on Adult Entertainment Uses. In addition to complying with the other sections of this title, adult entertainment uses shall not be permitted: 15
- 16 1. Within one thousand feet of any other existing adult entertainment use; and/or
- 17 2. Within five hundred feet of any noncommercial zone, or any of the following residentially 18 related uses:
  - a. Churches, monasteries, chapels, synagogues, convents, rectories, or church-operated camps:
  - b. Schools, up to and including the twelfth grade, and their adjunct play areas;
    - c. Public playgrounds, public swimming pools, public parks and public libraries;
  - d. Licensed day-care centers for more than twelve children;
- 24 e. Existing residential use within a commercial zone.
- 25 f. For the purposes of this section, spacing distances shall be measured as follows:
- g. From all property lines of any adult entertainment use: 26
- h. From the outward boundary line of all residential zoning districts; 27
- 28 i. From all property lines of any residentially related use.
- 29 C. Signage for Adult Entertainment Uses.
- 30 1. In addition to special provisions relating to signage in this title, it shall be unlawful for the 31 owner or operator of any adult entertainment use establishment or any other person to 32 erect, construct, or maintain any sign for the adult entertainment use establishment other 33 than one primary sign and one secondary sign, as provided herein.
- 34 2. Primary signs shall have no more than two display surfaces. Each such display surface 35 shall:
  - a. Be a flat plane, rectangular in shape;
  - b. Not exceed seventy-five square feet in area; and
  - c. Not exceed ten feet in height or ten feet in length.
- 39 3. Primary and secondary signs shall contain no photographs, silhouettes, drawings or 40
  - pictorial representations of any manner, and may contain only:
  - a. The name of the regulated establishment; and/or
- 42 b. One or more of the following phrases:
- i. "Adult bookstore," 43
- 44 ii. "Adult movie theater,"
- 45 iii. "Adult cabaret,"
- 46 iv. "Adult novelties."

- 1 v. "Adult entertainment."
- 4. Primary signs for adult movie theaters may contain the additional phrase, "Movie Titles
  Posted on Premises."
  - a. Each letter forming a word on a primary or secondary sign shall be of a solid color, and each such letter shall be the same print-type, size and color. The background behind such lettering on the display surface of a primary sign shall be of a uniform and solid color.
- 8 b. Secondary signs shall have only one display surface. Such display surface shall:
  - i. Be a flat plane, rectangular in shape;
  - ii. Not exceed twenty square feet in area;
    - iii. Not exceed five feet in height and four feet in width; and
    - iv. Be affixed or attached to any wall or door of the establishment.

#### 13 **17.415.030** Adult family home.

14 Reserved.

4

5

6

7

9

10

11

12

### 15 **17.415.035** Aggregate extractions sites.

- 16 A. Must comply with the Chapter 17.170 Mineral Resource Overlay.
- 17 B. In the Business Center (BC) zone, aggregate production and processing allowed only if
- 18 directly connected to an approved surface mining permit approved by the Washington State
- 19 Department of Natural Resources (DNR).
- 20 C. In the Forest Resource Land (FRL) zone, aggregate extraction sites shall be no greater than
- 21 two acres for the purpose of construction and maintenance of a timber management road system,
- 22 provided the total parcel is at least twenty acres.

# 23 17.415.040 Agricultural use, primary.

24 Must comply with Chapter 17.455 'Agriculture Code'.

# 25 **17.415.045** Airport.

- A. All heliports for the purpose of medical emergency facilities may be permitted in certain zones subject to a conditional use permit.
- B. All private landing strips, runways, and heliports shall be so designed and oriented that the
- 29 incidences of aircraft passing directly over dwellings during their landing or taking off patterns
- 30 are minimized. They shall be located so that traffic shall not constitute a nuisance to neighboring
- 31 uses. The proponents shall show that adequate controls or measures will be taken to prevent
- 32 offensive noise, vibrations, dust, or bright lights.
- 33 C. In the Rural Industrial (RI) zone, uses necessary for airport operation such as runways,
- hangars, fuel storage facilities, control towers shall be limited to modifications or expansions ofexisting airports.

# 36 17.415.050 Arboreta, botanical gardens.

37 Reserved.

# 38 **17.415.055** Auction house.

- A. An auction house and all items to be auctioned shall be fully enclosed within a structure.
- 40 B. In the Rural Employment Center (REC) and Twelve Trees Employment Center (TTEC)
- 41 zones, an auction house shall be subject to the following permit review:
- 42 1. 0 3,999 square feet = P
- 43 2. 4,000 10,000 square feet = ACUP
- 44 3. 10,001 15,000 square feet = C

- 4. 15,001 square feet and above = X1
- 2 Automobile, mobile home, recreational vehicle, or boat sales. 17.415.060
- 3 A. Use prohibited in the Waaga Way Town Center area (see the Silverdale Design Standards
- 4 located in Section 17.700 Appendix C3).
- 5 B. Use must take access from state route in the Gorst urban growth area. Auto uses with
- 6 underground storage tanks (such as gas stations) shall not be located in the Gorst Creek 7
- floodplain.
- 8 C. In the Industrial (I) or Business Center (BC) zone, automobile, recreational vehicle, or boat
- 9 sales shall be accessory and shall not occupy more than twenty-five percent of the project area.

#### 10 Automobile, recreational vehicle or boat rentals. 17.415.065

- A. Use prohibited in the Waaga Way Town Center area (see the Silverdale Design Standards 11
- 12 located in Section 17.700 Appendix C3).
- 13 B. Use must take access from state route in the Gorst urban growth area. Auto uses with
- 14 underground storage tanks (such as gas stations) shall not be located in the Gorst Creek
- 15 floodplain.
- 16 C. In the Urban Village Center (UVC) or Neighborhood Commercial (NC) zones, no more than
- 17 six rental vehicles shall be kept on site at any given time.
- 18 D. In the Urban Village Center (UVC) zone, recreational vehicle rentals are prohibited.

#### 19 17.415.070 Automobile or recreational vehicle repair.

- 20 A. Use prohibited in the Waaga Way Town Center area (see the Silverdale Design Standards
- 21 located in Section 17.700 Appendix C3).
- 22 B. Use must take access from state route in the Gorst urban growth area. Auto uses with
- 23 underground storage tanks (such as gas stations) shall not be located in the Gorst Creek
- 24 floodplain.
- 25 C. In the Industrial (I) zone, automobile or recreational vehicle repair shall be located and
- 26 designed to serve adjacent area.
- 27 D. In the Neighborhood Commercial (NC) zone, automobile or recreational vehicle repair shall 28 not exceed 4,000 square feet of gross floor area.

#### 29 17.415.075 Aquaculture practices.

30 Reserved.

#### 31 17.415.080 Bed and breakfast house.

- 32 Use prohibited within the portion of the Gorst urban growth area between the Sinclair Inlet
- 33 shoreline and State Highways 3 and 16.

#### 34 17.455.085 **Boat Yard.**

- 35 Use prohibited in the Waaga Way Town Center area (see the Silverdale Design Standards
- 36 located in Section 17.700 Appendix C3).

#### 37 17.415.090 Campground.

- 38 Campgrounds shall be recreational and transient and shall not allow:
- 39 A. Camping for more than thirty days within a forty-day time period. Campers must vacate the
- 40 overnight park facilities for ten consecutive nights between allowed stays. The time period shall
- 41 begin on the date for which the first night's fee is paid. The campground operator shall keep a log
- 42 of all members of the camping party and ensure that the allowed number of days stay is not

- 1 exceeded. Kitsap County may request to view the log to confirm that the campground is
- 2 recreational and transient.
- 3 B. The designation of the campground as a permanent or temporary address on official
- 4 documents or applications submitted to public or private agencies or institutions.

#### 5 **17.415.095** Car washes.

- 6 A. Use must take access from state route in the Gorst urban growth area. Auto uses with
- 7 underground storage tanks (such as gas stations) shall not be located in the Gorst Creek8 floodplain.
- 9 B. In the Neighborhood Commercial (NC) zone, car washes shall not exceed 4,000 square feet
- 10 of gross floor area.
- 11

# 12 17.415.100 Caretaker dwelling.

13 Reserved.

### 14 **17.415.105** Cemeteries.

- 15 A. Use prohibited in the Waaga Way Town Center area (see the Silverdale Design Standards
- 16 located in Section 17.700 Appendix C3).
- 17 B. Use shall have its principal access on a county roadway. Ingress and egress shall be designed
- 18 to minimize traffic congestion. The use shall provide required off-street parking spaces. No
- 19 mortuary or crematorium in conjunction with a cemetery is permitted within two hundred feet of 20 a lot in a residential zone.

# 21 **17.415.110** Clinic.

22 Reserved.

# 23 17.415.115 Club.

- 24 In Rural Protection (RP), Rural Residential (RR), or Parks (P) zones, all buildings and activities
- shall be set back a minimum of fifty feet and thirty-five feet in all other zones from a side or rear
- lot line. All such uses shall access directly to a county right-of-way determined to be adequate by
- 27 the county engineer and be able to provide access without causing traffic congestion on local
- 28 residential streets. Any such use shall not be materially detrimental to any adjacent (existing or future) residential development due to excessive traffic generation, noise, light or other
- 29 future) residential development due to excessive traffic generation, noise, light or other 20 aircumstances. The director may increase setback buffer and landcorring standards or it
- 30 circumstances. The director may increase setback, buffer and landscaping standards or impose
- 31 other conditions to address potential impacts.

# 32 **17.415.120** College/vocational school.

- 33 Site plans for public college/vocational schools shall include an area identified and set aside for
- 34 the future placement of a minimum of four portable classroom units. The area set aside may not
- 35 be counted towards meeting required landscaping or parking requirements.

# 36 17.415.125 Conference center.

37 Reserved.

# 38 17.415.130 Contractor's storage yard.

- 39 A. In the Rural Residential (RR) and Rural Protection (RP) zones, a contractor's storage yard
- 40 accessory to a primary residence shall be limited to not more than ten heavy equipment vehicles
- 41 or heavy construction equipment. The use shall be contained outside of required setbacks within
- 42 a contained yard or storage building. The storage yard and/or building shall be screened from
- 43 adjacent properties with a screening buffer a minimum of twenty-five feet in width and capable

- 1 of providing functional screening of the use. Minimum lot size shall be one hundred thousand
- 2 square feet.
- B. In the Rural Protection (RP), Rural Residential (RR), or Parks (P) zones, all buildings and
- 4 activities shall be set back a minimum of fifty feet and thirty-five feet in all other zones from a
- 5 side or rear lot line. All such uses shall access directly to a county right-of-way determined to be
- 6 adequate by the county engineer and be able to provide access without causing traffic congestion
- 7 on local residential streets. Any such use shall not be materially detrimental to any adjacent
- 8 (existing or future) residential development due to excessive traffic generation, noise, light or
   9 other circumstances. The director may increase setback, buffer and landscaping standards or
- impose other conditions to address potential impacts.
- C. Use prohibited in the Waaga Way Town Center area (see the Silverdale Design Standards
   located in Section 17.700 Appendix C3).
- 13 17.415.135 Cottage housing development.
- 14 Reserved.
- 15

# 16 **17.415.140 Day-care center.**

17 A. In the Business Center (BC), Business Park (BP), or Industrial (I) zone, a day-care center 18 shall be located and designed to serve adjacent area.

- 19 B. In the Urban Village Commercial (UVC) zone or Neighborhood Commercial (NC) zone, a
- 20 day-care center shall not exceed 4,000 square feet of gross floor area.
- 21 C. In those zones that prohibit residential uses, day-care centers:
- 1. shall have a minimum site area of ten thousand square feet.
- 23 2. shall provide and maintain outdoor play areas with a minimum area of seventy-five square
- feet per child of total capacity. A sight-obscuring fence of at least four feet in height shall be
   provided, separating the play area from abutting lots.
- 26 3. shall provide adequate off-street parking and loading space shall be provided.

27 D. Use prohibited within the portion of the Gorst urban growth area between the Sinclair Inlet

shoreline and State Highways 3 and 16.

# 29 17.415.145 Day-care center, home based.

- 30 A. Use prohibited in the Waaga Way Town Center area (see the Silverdale Design Standards
- 31 located in Section 17.700 Appendix C3).
- 32 B. Use prohibited within the portion of the Gorst urban growth area between the Sinclair Inlet
- 33 shoreline and State Highways 3 and 16.
- 34 C. In the Business Center (BC) or Business Park (BP) zone, a day-care center, home based shall
- 35 be located and designed to serve adjacent area.
- 36 D. In the Urban Village Commercial (UVC) zone or Neighborhood Commercial (NC) zone, a
- 37 day-care center, home based shall not exceed 4,000 square feet of gross floor area.
- E. In those zones that prohibit residential uses, day-care centers, home based :
- 39 are only allowed in existing residential structures.

# 40 **17.415.150 Dispatch facility.**

41 Reserved.

# 42 **17.415.155 Drinking establishments.**

- 43 In the Business Center (BC) or Business Park (BP) zone, drinking establishments shall be
- 44 located and designed to serve adjacent area.

#### 1 17.415.160 Duplex.

2 Reserved.

#### 3 17.415.165 Entertainment facility, indoor.

- 4 In the Manchester Village Commercial (MVC) zone, any combination of structures shall not
- 5 exceed five thousand square feet.

#### 6 **17.415.170 Entertainment facility, outdoor.**

- 7 In the Manchester Village Commercial (MVC) zone, any combination of structures shall not
- 8 exceed five thousand square feet.

### 9 17.415.175 Equipment sales, rentals and repair, heavy.

- 10 A. Use prohibited in the Waaga Way Town Center area (see the Silverdale Design Standards
- 11 located in Section 17.700 Appendix C3).
- 12 B. In the Rural Industrial (RI) zone, equipment sales, rentals and repair, heavy must limit the
- 13 inventory to heavy construction, farming, or forestry equipment.

### 14 **17.415.180** Equipment sales, rentals and repair, light.

- 15 Use prohibited in the Waaga Way Town Center area (see the Silverdale Design Standards
- 16 located in Section 17.700 Appendix C3).

### 17 17.415.185 Equipment sales, rentals and repair, recreational.

- 18 Nonmotorized recreational equipment rentals shall be permitted on all port district owned
- 19 property regardless of the allowances of the zone.

### 20 17.415.190 Espresso stands.

- 21 A. Espresso stands are subject to the following conditions:
- 1. Must be accessory to an immediate primary use.
- 23 2. Drive aisles/stacking lanes shall be designed to accommodate a minimum of three
- 24 vehicles per service window/door (i.e., eight and one-half feet in width and sixty feet in
- length) with direct access to the service window. The drive aisles/stacking lanes shall be
- designed to prevent any vehicles from interfering with public or private roadways, pedestrian
   circulation, traffic circulation, parking areas or other required development amenities.
- 27 circulation, traffic circulation, parking areas or other required development amenities.
   28 3. Subject to provisions set forth in Chapter 17.490, drive aisles and parking areas must also
- 28 5. Subject to provisions set forth in Chapter 17.490, drive alsies and parking areas must als 29 be paved in urban growth areas and include, at minimum, hard compacted surfaces in rural
- 30 areas. Such surfaces must be addressed with required drainage facilities. A joint parking
- 31 agreement shall be required if parking cannot be accommodated on site.
- 32 4. All structures must be permanently secured to the ground.
- 33 5. Restroom facilities must be available for employees. Portable or temporary restroom
  34 facilities shall not be used to meet this requirement.
- 35 B. In the Business Center (BC), Business Park (BP), or Industrial (I) zone, espresso stands shall
- 36 be located and designed to serve adjacent area.
- 37 C. Use prohibited in the Waaga Way Town Center area (see the Silverdale Design Standards
- 38 located in Section 17.700 Appendix C3).

#### 39 **17.415.195** Event facility.

- 40 In Rural Residential and Rural Protection zones, an event facility shall comply with the
- 41 following standards:
- 42 A. Number of event participants. An event participant includes, but is not limited to,
- 43 participants, attendees, guests, officials, on-site staff, vendors and other service providers

- involved in the set-up, operation, and take-down of an event. The event facility shall limit thenumber of event participants to:
- 3 1. 200 persons per outdoor event. For open events such as fairs, markets or bazaars,
- 4 participant volume shall be limited to 200 persons maximum on-site at any one time. The
- 5 Director or hearing examiner may increase or decrease the number of persons to reduce the
- 6 potential impact to neighbors. Considerations shall include site size, access and parking,
- hours of operation, proximity to neighbors and screening, noise, or other site-specificcircumstances.
- 9 2. Maximum building occupancy for indoor only events. Maximum building occupancy is
  10 established through a building occupancy permit with the Department of Community
  11 Development.
- 12 B. Number and frequency of events. The event facility shall:
- Not exceed one event per day; each day shall be considered its own event, regardless if
   the event occurs over multiple days.
- 15 2. Leave ten consecutive days of each month free of events, which must begin with the same
- Friday each month (eg, first Friday). The applicant must submit the preferred schedule aspart of the permit application.
- 3. The director or hearing examiner may increase or decrease the number and frequency ofevents to reduce the potential impact to neighbors.
- 20 C. Hours of operation. The event facility shall limit all event activities to occur between the
- 21 hours of operation specified below. All noise, music, amplified sound, and sound-related
- 22 equipment shall be turned off or stop at the end time specified. Any alcohol sales shall cease half
- an hour before the end time. All participants shall be off the property no later than half an hour
- 24 after the last time specified. The director or hearing examiner may increase or decrease the hours
- 25 of operation allowed per outdoor event based on site size or conditions implemented to reduce
- 26 the potential impact to neighbors. Event facility hours of operation:
- 27 Monday through Saturday: 8:00 am to 8:30 pm
- 28
   Sunday:
   8:00 am to 8:00 pm
- 29 D. Access, parking, and traffic. The event facility shall:
- 30 1. access directly from a Kitsap County maintained right-of-way.
- 31 2. provide and implement a parking plan for the site. This plan must:
- a. detail the types of events to occur and recommend minimum and maximum parkingareas for the facility.
- b. require striping of unmarked parking areas prior to each scheduled event. Temporarystriping is acceptable.
  - c. clearly prohibit parking on any public rights-of-way.
- 37 3. provide and implement a traffic management plan. This plan must include:
- a. an application for Concurrency Test as required by Chapter 20.04.030, Transportation
   Concurrency, of the Kitsap County Code.
- 40 b. the road approach between the edge of existing pavement and the right-of-way line at 41 all intersections with county rights-of-way. Approaches shall be designed in accordance 42 with the Kitzer County Deed Standards as established in Title 11 of Kitzer County Code
- 42 with the Kitsap County Road Standards as established in Title 11 of Kitsap County Code.
- 43 E. Landscaping and fencing. The event facility shall include a site obscuring fence, wall or
- 44 landscape buffer as defined in 17.500.027(B)(1):
- 45 1. around the perimeter of the entire parcel; or
- 46 2. around the proposed use area that accommodates outdoor events.

36

- 1 3. A facility may use supplemental plantings within an existing vegetation to accomplish a
- 2 landscape buffer. Irrigation must be provided meeting the standards set forth in County3 codes.
- 4 4. Landscaping shall be installed and maintained in conformance with the requirements of
- 5 chapter 17.500. Landscaping shall be installed and inspected prior to requesting a final
- 6 inspection or guaranteed by means of an assignment of funds or bonded in the amount of 150
- 7 percent of the cost of installation.
- 8 F. For certain event activities, such as those using amplified sound, a noise analysis may be
- 9 required consistent with Chapter 18.04 KCC . If required, the applicant will prepare a noise
- 10 level assessment, which may result in noise mitigation or attenuation requirements consistent
- 11 with the Chapter 10.28 KCC.

#### 12 17.415.200 Fitness center.

- 13 Fitness centers shall not exceed 5,000 square feet in size in the following zones:
- 14 A. Rural Commercial
- 15 B. Business Center
- 16 C. Industrial
- 17 D. Rural Industrial
- 18 E. Rural Employment Center
- 19 F. Twelve Tree Employment Center

#### 20 17.415.205 Food and beverage production.

- 21 Use prohibited in the Waaga Way Town Center area (see the Silverdale Design Standards
- 22 located in Section 17.700 Appendix C3).

#### 23 **17.415.210** Forestry.

Use prohibited in the Gorst urban growth area when located in the Urban Restricted zoningdesignation.

#### 26 **17.415.215** Fuel distributors.

- 27 Use prohibited in the Waaga Way Town Center area (see the Silverdale Design Standards
- 28 located in Section 17.700 Appendix C3).

#### 29 17.415.220 Fuel or charging stations.

- 30 A. When abutting the Suquamish Village Residential (SVR) zone or Suquamish Village Low
- 31 Residential (SVLR) zone, this use requires a conditional use permit.
- 32 B. Use prohibited in the Waaga Way Town Center area (see the Silverdale Design Standards
- 33 located in Section 17.700 Appendix C3).
- 34 C. Use must take access from state route in the Gorst urban growth area. Auto uses with
- underground storage tanks (such as gas stations) shall not be located in the Gorst Creekfloodplain.
- D. Fueling or charging stations, with or without convenient store shall locate on a parcel at least
- ten thousand square feet in size.
- 39 E. Pump islands shall be located a minimum of twenty feet from a property line. However, a
- 40 canopy or roof structure over a pump island may encroach up to ten feet within this distance.
- 41 Additionally, the cashier location shall provide direct visual access to the pump islands and the
- 42 vehicles parked adjacent to the islands.
- 43 F. The maximum number of points of ingress/egress to any one street shall be two.
- 44 G. There shall be a minimum distance of thirty feet between curb cuts along a street frontage.

- 1 H. The width of a driveway may not exceed forty feet at the sidewalk intersection.
- 2 I. A sight-obscuring fence or wall, not less than five feet nor more than six feet in height, shall
- 3 be provided between the service station and abutting property in any residential zone.
- 4 J. All lighting shall be of such illumination, direction, and color as not to create a nuisance in
- 5 adjoining property or a traffic hazard. Under canopy lighting shall be recessed.
- 6 K. When a convenience store, restaurant, or other commercial use is located in conjunction with
- 7 the service or gas station, a pedestrian walkway from the primary sidewalk and pumping area
- 8 shall be provided. The walkway shall be clearly delineated and may be painted.
- 9 L. Sale of merchandise shall be conducted within a building, except for items used for the
- 10 maintenance and servicing of automotive vehicles.
- 11 M. No automotive repairs other than incidental minor repairs or battery or tire changing shall be 12 allowed.
- 13 N. The station shall not directly abut a residential zone.
- 14 O. All lighting shall be of such illumination, direction, and color as not to create a nuisance on
- 15 adjoining property or a traffic hazard.

#### 16 **17.415.225 Funeral homes.**

- 17 Use shall have its principal access on a county roadway. Ingress and egress shall be designed to
- 18 minimize traffic congestion. The use shall provide required off-street parking spaces. No
- 19 mortuary or crematorium in conjunction with a cemetery is permitted within two hundred feet of
- 20 a lot in a residential zone.

### 21 **17.415.230** General office and management services.

- 22 A. In the Business Park (BP) zone or Industrial (I) zone, engineering and construction offices
- and financial, banking, mortgage and title institutions must be located and designed to serve
- 24 adjacent area.
- B. In the Industrial (I) zone, general office and management services that are less than 4,000
- square feet must be located and designed to serve adjacent area.
- C. In the Neighborhood Commercial (NC) zone, engineering and construction offices must notexceed 4,000 square feet of gross floor area.
- 29 D. In the Urban Village Commercial (UVC) zone or Neighborhood Commercial (NC) zone,
- 30 financial, banking, mortgage and title institutions and laundromats and laundry services must not
- 31 exceed 4,000 square feet of gross floor area.
- 32 E. In the Rural Industrial (RI) zone, use must be accessory to an immediate primary use.

# 33 17.415.235 General retail merchandise stores.

- 34 A. General retail merchandise stores greater than one hundred twenty-five thousand square feet
- 35 in size are prohibited in the Waaga Way Town Center area (see the Silverdale Design Standards
- 36 located in Section 17.700 Appendix C3). Additional square footage may be allowed for projects
- 37 greater than twenty-five acres in size.
- B. In the Low Intensity Commercial (LIC) zone, auto parts and accessory and boat/marine
- 39 supply stores must take access from state route in the Gorst urban growth area. Auto uses with
- 40 underground storage tanks (such as gas stations) shall not be located in the Gorst Creek41 floodplain.
- 42 C. In the Business Center (BC) zone, Business Park (BP) zone, or Industrial (I) zone, general
- retail merchandise stores that are less than 4,000 square feet must be located and designed to
- 44 serve adjacent area.

- 1 D. In the Regional Center (RC) zone, pet shops must not exceed 4,000 square feet of gross floor 2 area.
- 3 E. In the Urban Village Commercial (UVC) zone or Neighborhood Commercial (NC) zone,
- 4 custom art and craft stores shall not exceed 4,000 square feet of gross floor area.
- 5 F. In the Rural Commercial (RCO) zone, custom art and craft stores are limited to studio type
- 6 and size only.

#### 7 **17.415.240** Golf courses.

- A. Use prohibited in the Waaga Way Town Center area (see the Silverdale Design Standards
  located in Section 17.700 Appendix C3).
- 10 B. Use prohibited in the Gorst urban growth area when located in the Urban Restricted zoning 11 designation.
- 12 C. In the Rural Residential (RR) or Rural Protection (RP) zones, all buildings and activities shall
- 13 be set back a minimum of fifty feet and thirty-five feet in all other zones from a side or rear lot
- 14 line. All such uses shall access directly to a county right-of-way determined to be adequate by
- 15 the county engineer and be able to provide access without causing traffic congestion on local
- 16 residential streets. Any such use shall not be materially detrimental to any adjacent (existing or
- 17 future) residential development due to excessive traffic generation, noise, light or other
- 18 circumstances. The director may increase setback, buffer and landscaping standards or impose
- 19 other conditions to address potential impacts.

#### 20 17.415.245 Government/public structures.

21 Reserved.

### 22 **17.415.250** Group Living (1 to 6 rooms).

- A. Use prohibited within the portion of the Gorst urban growth area between the Sinclair Inlet
- shoreline and State Highways 3 and 16.
- 25 B. Boarding houses shall meet the minimum density and shall not exceed the maximum density
- 26 for the zone or six boarding rooms, whichever is greater. Each room shall be considered a
- 27 dwelling unit when calculating the required minimum or maximum density.
- 28 C. Boarding houses must have health district approval prior to occupancy.
- 29 D. In the Urban Village Center (UVC) zone, a boarding house shall be permitted outright.
- 30 E. Except in the Manchester Village Commercial (MVC), Manchester Village Residential Low
- 31 (MVLR) and Manchester Village Residential (MVR), cottage housing may be used in
- 32 conjunction with Group Living (1 to 6 rooms) facilities and reviewed under the Group Living (1
- to 6 rooms) permit review process.

# 34 **17.415.255** Group Living (7 or more rooms).

- 35 A. Use prohibited within the portion of the Gorst urban growth area between the Sinclair Inlet
- 36 shoreline and State Highways 3 and 16.
- 37 B. Boarding houses shall meet the minimum density and shall not exceed the maximum density
- 38 for the zone or six boarding rooms, whichever is greater. Each room shall be considered a
- 39 dwelling unit when calculating the required minimum or maximum density.
- 40 C. Except in the Manchester Village Commercial (MVC), cottage housing may be used in
- 41 conjunction with Group Living (7+ rooms) facilities and reviewed under the Group Living (7+
- 42 rooms) permit review process.

#### 43 **17.415.260** Guest house.

- 1 A. Guest houses shall not exceed nine hundred square feet. Dimensions are determined by
- 2 exterior measurements;
- 3 B. Guest houses shall not include any kitchen plumbing, appliances or provisions for cooking;
- 4 C. Guest houses shall not include more than one bathroom (may be full bathroom);
- 5 D. Guest houses shall not include more than two habitable rooms;
- 6 E. Guest houses shall not be rented separately from the primary residence;
- 7 F. Only one guest house is allowed per parcel;
- 8 G. No guest house is allowed on a parcel with an existing accessory dwelling unit, detached;
- 9 H. Newly constructed guest houses must meet the required setbacks for a single-family dwelling
- 10 consistent with their zone. Legally established, existing structures built before May 7, 1998 may
- 11 be remodeled into guest houses at their existing setback;
- 12 I. Guest houses must be within one hundred fifty feet of the primary residence;
- 13 J. Guest houses must use the same street entrance as the primary structure;
- 14 K. Guest houses must meet all applicable health district standards for water provision and
- 15 sewage disposal; and
- 16 L. The property owner must record a notice to title outlining these conditions. This notice must
- be approved by the department and may not be extinguished without the county's written
- 18 permission.

### 19 **17.415.265** Helicopter pads.

- A. Heliports for the purpose of medical emergency facilities may be permitted in certain zones
   subject to a conditional use permit.
- 22 B. All private landing strips, runways, and heliports shall be so designed and oriented that the
- 23 incidences of aircraft passing directly over dwellings during their landing or taking off patterns
- 24 are minimized. They shall be located so that traffic shall not constitute a nuisance to neighboring
- 25 uses. The proponents shall show that adequate controls or measures will be taken to prevent
- 26 offensive noise, vibrations, dust, or bright lights.
- 27 C. In the Rural Industrial (RI) zone, uses necessary for airport operation such as runways,
- hangars, fuel storage facilities, control towers shall be limited to modifications or expansions of
   existing airports.

# 30 17.415.270 High-risk secured facilities.

- 31 A. The county shall hold a neighborhood meeting prior to a public hearing for a proposed high-
- 32 risk secured facility. The project applicant shall cover all meeting costs.
- B. The county shall mail community notification to the school district and all landowners within a half-mile radius of a proposed high-risk secured facility at least two weeks prior to the required
- 35 neighborhood meeting. The project applicant shall cover all community notification costs.
- 36 C. A high-risk secured facility shall not be located adjacent to, immediately across the street or
- 37 parking lot from, or within the line of sight of a risk potential activity or facility in existence at
- 38 the time a facility is established.
- 39 1. "Within the line of sight" means that it is possible to reasonably visually distinguish and40 recognize individuals.
- 41 2. "Risk potential activities and facilities" means an activity or facility that provides a higher
- 42 incidence of risk to the public from persons conditionally released from the special
- 43 commitment center. Risk potential activities and facilities include: public and private
- 44 schools, school bus stops, licensed day-care and licensed preschool facilities, domestic
- 45 violence shelters, public parks, publicly dedicated trails, sports fields, playgrounds,
- 46 recreational and community centers, churches, synagogues, temples, mosques, public

- 1 libraries, public and private youth camps, and other specific uses identified during a
- neighborhood hearing. For the purpose of this section, "school bus stops" does not include
  bus stops established primarily for public transit.
- D. A high-risk secured facility shall not be located in a community protection zone as defined in
  RCW 9.94A.030(6). Distance shall be measured from all property lines of a high-risk
  secured facility from all property lines of the facilities and grounds of a public or private
  school.
- 8 E. A high-risk secured facility shall meet the applicable health district standards for water and
  9 sewage disposal to account for staff and residents.
- 10 F. Principal access to the site shall be from a county-maintained right-of-way.
- 11 G. A high-risk secured facility shall be equipped with an automatic fire sprinkler system,
- 12 installed in accordance with applicable building and fire codes.
- 13 H. A high-risk secured facility shall be equipped with a mechanism that is interlocked with the
- 14 fire protection system to automatically release any facility security locks and allow safe egress
- 15 from the structure in the event of fire or other emergency.
- 16 I. A high-risk secured facility shall be equipped with a backup power system and an automatic
- 17 transfer switch sufficient to energize and maintain the function of safety, security, and
- 18 surveillance systems in the event of a power outage.

# 19 **17.415.275** Home business.

- 20 A. Commercial or industrial uses otherwise prohibited in the zone may be allowed as a
- 21 component of a home business subject to the requirements in this section.
- B. In the Forest Resource Lands (FRL) zone, home businesses must be associated with timber
   production and/or harvest.
- C. Incidental home businesses shall be allowed subject to the following standards and have no
   permit required.
- 26 1. Business uses shall be secondary to the dominant residential use;
- 27 2. The residential character of the building shall be maintained and the business shall be
- 28 conducted in such a manner as not to give an outside appearance of a business;
- 29 3. The business shall be conducted entirely within the residence;
- 30 4. The residence shall be occupied by the owner of the business;
- 5. The business shall not infringe upon the right of the neighboring residents to enjoy the
   peaceful occupancy of their homes;
- 33 6. No clients or customers shall visit or meet for an appointment at the residence;
- 34 7. No employees or independent contractors are allowed to work in the residence other than35 family members who reside in the residential dwelling;
- 8. No activities that create noise, increase risk of fire, or in any way threaten the safety and
  tranquility of neighboring residents are permitted;
- 9. No more than two pick-ups and/or deliveries for business activities or purposes per day
  are allowed, not including normal U.S. mail;
- 40 10. The business shall not occupy more than twenty-five percent of the gross floor area of41 the residence; and
- 42 11. No signs to advertise the business/occupation shall be allowed on the premises (except43 attached to mailbox not to exceed one square foot).
- 44 D. Minor home businesses shall be allowed subject to the following standards. Said approval is
- 45 not transferable to any individual, future property owner or location.
- 46 1. Business uses shall be secondary to the dominant residential use;

- 1 2. The residential character of the building shall be maintained and the business shall be 2 conducted in such a manner as not to give an outside appearance of a business; 3 3. The residence shall be occupied by the owner of the business; 4 4. The business shall occupy no more than thirty percent of the gross floor area of the 5 residence: 6 5. The business shall not infringe upon the right of the neighboring residents to enjoy the 7 peaceful occupancy of their homes; 8 6. No more than two employees, including proprietors (or independent contractors), are 9 allowed: 10 7. Nonilluminated signs not exceeding four square feet are permitted, subject to a sign permit approved by the director; 11 8. No outside storage shall be allowed; and 12 13 9. In order to assure compatibility with the dominant residential purpose, the director may 14 require: 15 a. Patronage by appointment. 16 b. Additional off-street parking. 17 c. Other reasonable conditions. 18 E. Moderate home businesses shall be allowed subject to the following standards. Said approval 19 is not transferable to any individual, future property owner or location. 1. Business uses shall be secondary to the dominant residential use; 20 2. The residential character of the building shall be maintained and the business shall be 21 22 conducted in such a manner as to moderate any outside appearance of a business; 3. The residence shall be occupied by the owner of the business; 23 24 4. The business shall not infringe upon the right of the neighboring residents to enjoy the 25 peaceful occupancy of their homes; 5. No more than five employees (or independent contractors) are allowed; 26 27 6. Nonilluminated signs not exceeding four square feet are permitted, subject to a sign 28 permit approved by the director; and 29 7. In order to ensure compatibility with the dominant residential purpose, the director may 30 require: 31 a. Patronage by appointment. 32 b. Additional off-street parking. 33 c. Screening of outside storage. 34 d. Other reasonable conditions. 35 17.415.280 Hospital.
- 36 Reserved.

# 37 **17.415.285** Hotel/motel.

- 38 Use prohibited within the portion of the Gorst urban growth area between the Sinclair Inlet
- 39 shoreline and State Highways 3 and 16.

#### 40 **17.415.290** Kennels, hobby.

- 41 Use prohibited in the Gorst urban growth area when located in the Urban Restricted zoning
- 42 designation.

# 43 17.415.295 Kennels or pet day-cares.

- 44 A. Use prohibited in the Waaga Way Town Center area (see the Silverdale Design Standards
- 45 located in Section 17.700 Appendix C3).

- 1 B. In Rural Wooded (RW), Rural Protection (RP), or Rural Residential (RR), all buildings and
- 2 activities shall be set back a minimum of fifty feet and thirty-five feet in all other zones from a
- 3 side or rear lot line. All such uses shall access directly to a county right-of-way determined to be
- 4 adequate by the county engineer and be able to provide access without causing traffic congestion
- 5 on local residential streets. Any such use shall not be materially detrimental to any adjacent
- 6 (existing or future) residential development due to excessive traffic generation, noise, light or
- 7 other circumstances. The director may increase setback, buffer and landscaping standards or 8 impose other conditions to address potential imposts
- 8 impose other conditions to address potential impacts.

# 9 17.415.300 Lumber and bulky building material sales.

- 10 A. Use prohibited in the Waaga Way Town Center area (see the Silverdale Design Standards
- 11 located in Section 17.700 Appendix C3).
- 12 B. All business, service repair, processing, storage, or merchandise display on property abutting
- 13 or across the street from a lot in any residential zone shall be conducted wholly within an
- 14 enclosed building unless screened from the residential zone by a sight-obscuring fence or wall.

# 15 **17.415.305** Manufactured/mobile/RV/park-model/tiny home park.

- 16 Manufactured home/mobile/RV park/park-model/tiny home park must meet the following
- 17 requirements:
- 18 A. Utilities. The use, individual units, or individual sites shall be completely and adequately
- 19 served by utilities for potable water and sanitation approved by the Health District.
- 20 B. Accessory buildings. Buildings and structures accessory to a home shall be allowed.
- 21 Automobile parking spaces may be covered with a carport.
- 22 C. Access. All drives within the park shall be constructed in accordance with Title 12. Drives,
- 23 sidewalks and paths shall be provided consistent with county road standards.
- 24 D. Screening. There shall be sight-obscuring fencing, or landscaping or natural vegetated buffers
- at least eight feet wide on all sides of the park. Such screening shall contain openings suitable to
- 26 provide direct pedestrian access to adjoining streets and trails.
- E. Site plan. A complete and detailed site plan shall be submitted in support of the permit. The
- site plan shall show the locations and dimensions of all contemplated buildings, structures,
- 29 spaces, driveways, parking, and roads and recreational areas. Consistent with the underlying
- 30 zoning, standards set forth in KCC 16.24.040 and 16.24.050 apply. The Director may also
- 31 require additional information as necessary to determine whether all the above conditions and 22 other applicable provisions of this code are met
- 32 other applicable provisions of this code are met.

# 33 17.415.310 Manufactured home, mobile home, park models, tiny homes sales.

- 34 Reserved.
- 35 **17.415.315** Manufacturing and fabrication, hazardous.
- 36 Reserved.
- 37 **17.415.320** Manufacturing and fabrication, heavy.
- 38 Reserved.

# 39 **17.415.325** Manufacturing and fabrication, light.

- 40 Use prohibited in the Waaga Way Town Center area (see the Silverdale Design Standards
- 41 located in Section 17.700 Appendix C3).

# 42 **17.415.330** Manufacturing and fabrication, medium.

- 1 A. Use prohibited in the Waaga Way Town Center area (see the Silverdale Design Standards
- 2 located in Section 17.700 Appendix C3).
- B. In the Business Center (BC) zone, aggregate production and processing allowed only if
- 4 directly connected to an approved surface mining permit approved by the Washington State
- 5 Department of Natural Resources (DNR).

#### 6 17.415.335 Marijuana processor.

- 7 A. Findings and application.
- 8 1. Marijuana is illegal under Federal Controlled Substances Act, 21 U.S.C. Section 801 et
- 9 seq. People and businesses involved in the production, processing, sales, and possession of
- 10 marijuana could still be subject to prosecution under federal law. State and local regulations
- do not preempt federal law. Local zoning and other regulations are not a defense against a
   violation of federal law.
- 13 2. This section is necessary to protect the public health, safety and welfare of Kitsap County
- citizens. Nothing in this section shall be construed as an authorization to circumvent or
   violate state or federal law, as permission to any person or entity to violate federal law, or to
- 16 supersede any legislation prohibiting the uses subject to this section.
- 17 3. This section shall apply to those marijuana processors that are licensed by the Washington
  18 State Liquor and Cannabis Board under Chapter 314-55 WAC.
- 19 B. Where allowed, a marijuana processor:
- 20 1. facilities and uses may only be located at designated sites licensed by the state of
  21 Washington and fully conforming to state law and Kitsap County Code.
- 22 2. must be a minimum of one thousand feet away, as measured by the shortest straight line
  23 between property boundaries, from any elementary or secondary school, playground,
  24 recreation center or facility, child care center, public park, public transit center, library or
- 25 game arcade as defined in WAC 314-55-010.
- C. Permits.
- Kitsap County makes no representations as to the legality of the use subject to this
   section. All applicable permits (e.g., administrative conditional use permits, building permits
   or tenant improvement permits) shall be required.
- 30 2. Only state-licensed marijuana processors may locate within unincorporated Kitsap
- 31 County. Upon request, all processors must supply a copy of the state-issued license.
- 32 3. No permit shall be approved unless the applicant demonstrates full compliance with Chapter (0.50 BCW and Chapter 214.55 WAC
- 33 Chapter 69.50 RCW and Chapter 314-55 WAC.
- D. Nonconforming uses. No use that constitutes or purports to be a marijuana processor as those
   terms are defined in this Title that was engaged in that activity prior to the enactment of these
   provisions shall be deemed to have been a legally established use under Kitsap County Code
   and that use shall not be entitled to claim legal nonconforming status.

# 38 **17.415.340 Marijuana producer.**

- 39 A. Findings and application.
- 40 1. Marijuana is illegal under Federal Controlled Substances Act, 21 U.S.C. Section 801 et
- 41 seq. People and businesses involved in the production, processing, sales, and possession of
- 42 marijuana could still be subject to prosecution under federal law. State and local regulations
- do not preempt federal law. Local zoning and other regulations are not a defense against a
  violation of federal law.
- 45
   2. This section is necessary to protect the public health, safety and welfare of Kitsap County
   46
   47
   48
   49
   49
   40
   40
   41
   41
   42
   43
   44
   45
   46
   46
   47
   47
   48
   49
   49
   49
   40
   41
   41
   42
   43
   44
   45
   45
   46
   46
   47
   48
   49
   49
   49
   49
   49
   40
   40
   41
   42
   42
   43
   44
   44
   44
   45
   44
   45
   44
   45
   45
   46
   47
   48
   49
   49
   40
   41
   41
   42
   44
   44
   44
   44
   44
   45
   44
   45
   45
   46
   47
   47
   48
   49
   49
   49
   40
   40
   41
   41
   41
   42
   44
   44
   44
   44
   44
   44
   45
   46
   47
   48
   48
   49
   49
   49
   49
   49
   49
   49
   49
   49
   49
   40
   40
   41
   41
   41
   41
   41
   42
   44
   44
   44
   44
   44
   44
   44</l

- violate state or federal law, as permission to any person or entity to violate federal law, or to
   supersede any legislation prohibiting the uses subject to this section.
- 3. This section shall apply to those marijuana producers that are licensed by the Washington
  4 State Liquor and Cannabis Board under Chapter 314-55 WAC.
- 5 B. Where allowed, a marijuana producer:
  - 1. facilities and uses may only be located at designated sites licensed by the state of Washington and fully conforming to state law and this section.
- 8 2. must be a minimum of one thousand feet away, as measured by the shortest straight line 9 between property boundaries, from any elementary or secondary school, playground,
- recreation center or facility, child care center, public park, public transit center, library or
   game arcade as defined in WAC 314-55-010.
- 12 C. Permits.

6

7

- Kitsap County makes no representations as to the legality of the use subject to this
   Kitsap County makes no representations as to the legality of the use subject to this
   section. All applicable permits (e.g., administrative conditional use permits, building permits
- 15 or tenant improvement permits) shall be required.
- Only state-licensed marijuana producers may locate within unincorporated Kitsap County.
   Upon request, all producers must supply a copy of the state-issued license.
- No permit shall be approved unless the applicant demonstrates full compliance with
   Chapter 69.50 RCW and Chapter 314-55 WAC.
- 20 D. Nonconforming uses. No use that constitutes or purports to be a marijuana producer as those
- 21 terms are defined in this Title that was engaged in that activity prior to the enactment of this
- these provisions shall be deemed to have been a legally established use under Kitsap CountyCode and that use shall not be entitled to claim legal nonconforming status.

# 24 **17.415.345** Marijuana retailer.

- 25 A. Findings and application.
- 26 1. Marijuana is illegal under Federal Controlled Substances Act, 21 U.S.C. Section 801 et
- seq. . People and businesses involved in the production, processing, sales, and possession of
  marijuana could still be subject to prosecution under federal law. State and local regulations
  do not preempt federal law. Local zoning and other regulations are not a defense against a
  violation of federal law.
- 2. This section is necessary to protect the public health, safety and welfare of Kitsap County
  citizens. Nothing in this section shall be construed as an authorization to circumvent or
  violate state or federal law, as permission to any person or entity to violate federal law, or to
  supersede any legislation prohibiting the uses subject to this section.
- 34 supersede any registration promoting the uses subject to this section.
  35 3. This section shall apply to those marijuana retailers that are licensed by the Washington
- 36 State Liquor and Cannabis Board under Chapter 314-55 WAC.
- 37 B. Where allowed, a marijuana retailer:
- 38
  1. both with and without endorsements, may be located at designated sites licensed by the
  39
  state of Washington and fully conforming to state law and Kitsap County Code.
- 40 2. must be a minimum of one thousand feet away, as measured by the shortest straight line
- 41 between property boundaries, from any elementary or secondary school, playground,
- recreation center or facility, child care center, public park, public transit center, library or
   game arcade as defined in WAC 314-55-010.
- 44 C. Permits.

- 1 1. Kitsap County makes no representations as to the legality of the use subject to this
- section. All applicable permits (e.g., administrative conditional use permits, building permits
  or tenant improvement permits) shall be required.
- 4 2. Only state-licensed marijuana retailers may locate within unincorporated Kitsap County.
- 5 Upon request, all retailers must supply a copy of the state-issued license.
- 6 3. No permit shall be approved unless the applicant demonstrates full compliance with
- 7 Chapter 69.50 RCW and Chapter 314-55 WAC.
- 8 D. Nonconforming uses. No use that constitutes or purports to be a marijuana retailer as those
- 9 terms are defined in Title that was engaged in that activity prior to the enactment of these
- 10 provisions shall be deemed to have been a legally established use under Kitsap County Code and
- 11 that use shall not be entitled to claim legal nonconforming status.

### 12 **17.415.350** Marinas.

- A. Use prohibited in the Waaga Way Town Center area (see the Silverdale Design Standardslocated in Section 17.700 Appendix C3).
- 15 B. Use prohibited in the Gorst urban growth area when located in the Urban Restricted zoning 16 designation.

# 17 **17.415.355** Marina support services.

18 Marina support services shall be accessory to a marina.

### 19 **17.415.360 Mobile home.**

- 20 In the Urban Restricted (UR), Greenbelt (GB), Urban Low Residential (UL), and the Urban
- 21 Cluster Residential (UCR) and Urban Village Center (UVC) zones, mobile homes are prohibited,
- 22 except in approved mobile home parks.

### 23 **17.415.365** Multiple family.

- A. All multiple family development shall comply with 17.470 'Multi-family development-
- 25 design criteria'.
- B. Use prohibited in the Gorst urban growth area when located in the Urban Restricted zoning
   designation.

### 28 17.415.370 Nursery, retail.

- 29 In the Manchester Village Commercial (MVC) zone, nursery, retail is permitted if less than five
- 30 thousand square feet.

### 31 **17.415.375** Nursery, wholesale.

- 32 Use prohibited in the Waaga Way Town Center area (see the Silverdale Design Standards
- 33 located in Section 17.700 Appendix C3).

### 34 **17.415.380** Off-street parking facilities.

35 Reserved.

### 36 17.415.385 Off-street parking facilities, structured.

37 Reserved.

### 38 **17.415.390** Personal services.

- 39 A. In the Business Center (BC) zone, laundromats and laundry services shall be located and
- 40 designed to serve adjacent area.
- 41 B. In the Rural Commercial (RCO) zone, personal services cannot exceed four clients and must
- 42 be intended for local use.

- 1 C. In the Urban Village (UVC), Neighborhood Commercial (NC) and Rural Commercial (RCO)
- 2 zone: 3 1.

4

- 1. Personal services shall not exceed 4,000 square feet.
- 2. Pet grooming shall require an Administrative Conditional Use Permit.

### 5 **17.415.395** Places of worship.

- 6 In the Rural Protection (RP) or Rural Residential (RR) zones, all buildings and activities shall be
- 7 set back a minimum of fifty feet and thirty-five feet in all other zones from a side or rear lot line.
- 8 All such uses shall access directly to a county right-of-way determined to be adequate by the
- 9 county engineer and be able to provide access without causing traffic congestion on local
- 10 residential streets. Any such use shall not be materially detrimental to any adjacent (existing or
- 11 future) residential development due to excessive traffic generation, noise, light or other
- 12 circumstances. The director may increase setback, buffer and landscaping standards or impose
- 13 other conditions to address potential impacts.

# 14 **17.415.400 Public facilities.**

- 15 A. Public facilities of any size shall meet the following criteria:
- These provisions do not apply to wireless communication facilities, which are specifically
   addressed in Chapter 17.530.
- 18 2. The erection, construction, alteration, or maintenance of overhead or underground utilities
- by a public utility, municipality, governmental agency, or other approved party shall bepermitted in any zone.
- 3. In the Forest Resource Lands (FRL) zone, public facilities shall not inhibit forest
   practices.
- 4. In the Mineral Resource Overlay (MRO), public facilities shall not inhibit mineral
- 24 resource extraction, processing, or production.
- 5. Water towers which exceed the height requirements of the zone in Chapter 17.420, solid
  waste collection, or transfer and/or handling sites in any zone shall be subject to a conditional
  use permit (C).
- 28
  6. Utility transmission and distribution lines and poles may exceed the height limits
  29
  otherwise provided for in this title.
- 30
  30
  7. The public facility shall not substantially interfere with or detract from the intent of the
  31
  31
  32
  33
  34
  35
  36
  37
  37
  38
  39
  39
  30
  30
  30
  30
  30
  31
  31
  31
  32
  32
  33
  34
  35
  36
  37
  37
  38
  38
  39
  39
  30
  30
  30
  31
  31
  31
  32
  32
  33
  34
  34
  35
  36
  37
  37
  38
  39
  30
  30
  30
  30
  30
  30
  30
  30
  30
  30
  30
  30
  30
  30
  30
  30
  30
  30
  30
  30
  30
  30
  30
  30
  30
  30
  30
  30
  30
  30
  30
  30
  30
  30
  30
  30
  30
  30
  30
  30
  30
  30
  30
  30
  30
  30
  30
  30
  30
  30
  30
  30
  30
  30
  30
  30
  30
  30
  30
  30
  30
  30
  30
  30
  30
  30
  30
  30
  30
  30
  30
  30
  30
  30
  30
  30
  30
  30
  30
  30
  30
  30
  30
  30
  30
  30
  30
  30
  30
  30
  30
  30
  30
  30
  30
  30
  30
  30
  30
  30
  30
  30
  30
  30
  30
  30
  30
  30
  30
  30
- 32 8. The public facility shall provide a solid screening buffer to mitigate impacts on the visual
- character of a neighborhood as seen from rights-of-way or adjacent properties. Landscaping
   shall be installed and maintained in conformance with the requirements of Kitsap County
   Code (KCC) 17.500.
- 36
  9. Noise, odor, dust and light impacts shall be mitigated from adjacent properties consistent
  37 with section 17.105.110 'Obnoxious things'.
- 38 10. Additional review for stormwater management may be required consistent with KCC
   39 Title 12 'Storm Water Drainage'.
- 40 B. Public facilities 300 square feet or less shall meet the criteria in section 17.415.400 A except
- 41 the setback requirements outlined in Chapter 17.420 are reduced for all structures and associated
- 42 improvements to a minimum five foot setback from all property lines.

# 43 **17.415.405** Race track.

- 44 A. Use prohibited in the Waaga Way Town Center area (see the Silverdale Design Standards
- 45 located in Section 17.700 Appendix C3).

- 1 B. In the Rural Wooded (RW), Forest Resource Lands (FRL) or Parks (P) zones, all buildings
- 2 and activities shall be set back a minimum of fifty feet and thirty-five feet in all other zones from
- 3 a side or rear lot line. All such uses shall access directly to a county right-of-way determined to
- 4 be adequate by the county engineer and be able to provide access without causing traffic
- 5 congestion on local residential streets. Any such use shall not be materially detrimental to any
- 6 adjacent (existing or future) residential development due to excessive traffic generation, noise,
- 7 light or other circumstances. The director may increase setback, buffer and landscaping standards
- 8 or impose other conditions to address potential impacts.

### 9 17.415.410 Recreational facilities, indoor.

- 10 Use prohibited within the portion of the Gorst urban growth area between the Sinclair Inlet
- 11 shoreline and State Highways 3 and 16.

# 12 17.415.415 Recreational facilities, outdoor.

- 13 Use prohibited within the portion of the Gorst urban growth area between the Sinclair Inlet
- 14 shoreline and State Highways 3 and 16.
- 15 **17.415.420** Recycling center.
- 16 Reserved.
- 17 17.415.425 Research laboratory, less than 4,000 s.f.
- 18 Reserved.
- 19 17.415.430 Research laboratory, 4,000 to 9,999 s.f.
- 20 Reserved.
- 21 17.415.435 Research laboratory, 10,000 s.f. or greater.
- 22 Reserved.
- 23 17.415.440 Resort.
- 24 Reserved.

### 25 **17.415.445** Restaurant, with drive-through service.

- A. In all urban commercial and industrial zones, restaurants with drive through service must be located and designed to serve the adjacent area.
- 28 B. In the Urban Village Commercial (UVC) and Neighborhood Commercial (NC) zones
- 29 restaurants with drive through service shall not exceed 4,000 square feet of gross floor area.
- 30 C. In the Manchester Village Commercial (MVC) zone, drive-through lanes are not allowed.
- 31 D. In the Rural Employment Center (REC) zone, restaurant, with drive-through service shall be
- 32 subject to the following permit review:
- 33 1. 0 3,999 square feet = P
- 34 2. 4,000 10,000 square feet = ACUP
- 35 3. 10,001 15,000 square feet = C
- 36 4. 15,001 square feet and above = X
- 37 17.415.450 Restaurants, without drive-through service.
- A. In the Business Center (BC), Business Park (BP), or Industrial (I) zone, restaurants, without
- 39 drive-through shall be located and designed to serve the adjacent area.
- 40 B. In the Urban Village Commercial (UVC) zone and Neighborhood Commercial (NC) zone,
- 41 restaurants, without drive through shall not exceed 4,000 square feet of gross floor area.
- 42 C. In the Rural Employment Center (REC) and Twelve Trees Employment Center (TTEC)
- 43 zones, restaurants, without drive-through shall be subject to the following permit review:

- 1 1. 0 3,999 square feet = P
- 2 2. 4,000 10,000 square feet = ACUP
- 3 3. 10,001 15,000 square feet = C
- 4 4. 15,001 square feet and above = X

#### 5 **17.415.455** Rock crushing.

6 Reserved.

#### 7 17.415.460 School, elementary, middle school, or junior high.

- 8 Site plans for public elementary, middle school, or junior high schools shall include an area
- 9 identified and set aside for the future placement of a minimum of four portable classroom units.
- 10 The area set aside may not be counted towards meeting required landscaping or parking
- 11 requirements.

### 12 **17.415.465** School, high school.

- 13 Site plans for public high schools shall include an area identified and set aside for the future
- 14 placement of a minimum of four portable classroom units. The area set aside may not be counted
- 15 towards meeting required landscaping or parking requirements.

### 16 **17.415.470** Secure community transition facility.

17 All projects shall comply with state law.

# 18 17.415.475 Shared work/maker space.

- 19 Limited to less than 4,000 square feet in the Keyport Village Commercial (KVC), Manchester
- 20 Village Commercial (MVC), Suquamish Village Commercial (SVC), Rural Employment Center
- 21 (REC), and Twelve Trees Employment Center (TTEC) zones.

### 22 17.415.480 Shellfish/fish hatcheries and processing facilities.

- 23 Reserved.
- 24 17.415.485 Shooting/gun facility, indoor.
- 25 Reserved.

### 26 17.415.490 Shooting/gun facility, outdoor.

27 Reserved.

### 28 17.415.495 Single-family attached dwelling.

- 29 Use prohibited within the portion of the Gorst urban growth area between the Sinclair Inlet
- 30 shoreline and State Highways 3 and 16.

### 31 17.415.500 Single-family detached dwelling (includes manufactured homes).

32 Reserved.

### 33 17.415.505 Slaughterhouse or animal processing.

- 34 In the Rural Commercial (RCO) and Rural Industrial (RI) zones, a slaughterhouse or animal
- 35 processing facility may include a retail component that shall not exceed four thousand square 36 feet.

### 37 17.415.510 Special care residence.

- 38 Where a family member needs special, frequent and routine care and assistance by reason of
- 39 advanced age or ill health, a manufactured home or mobile home may be placed upon the same
- 40 lot as a single-family dwelling for occupancy by the individual requiring or providing such
- 41 special care subject to the following limitations:

- 1 A. Not more than two individuals shall be the recipients of special care;
- 2 B. No rent, fee, payment or charge in lieu thereof may be made for use of the single-family
- 3 dwelling or manufactured/mobile home as between the recipients or providers of special care;
- 4 C. The manufactured/mobile home must meet the setback requirements of the zone in which it is situated;
- 6 D. A permit must be obtained from the director authorizing such special care
- 7 manufactured/mobile home. Such permit shall remain in effect for one year and may, upon
- 8 application, be extended for one-year periods, provided there has been compliance with the
- 9 requirements of this section;
- 10 E. The manufactured/mobile home must be removed when the need for special care ceases; and
- 11 F. Placement of the manufactured/mobile home is subject to applicable health district standards
- 12 for water service and sewage disposal.

#### 13 **17.415.515** Storage, hazardous materials.

- 14 A. In the Rural Commercial (RCO) or Rural Industrial (RI) zone, storage, hazardous materials
- 15 shall be screened from public view by a twenty-five-foot buffer in order to meet rural
- 16 compatibility. The applicant must demonstrate how the storage serves the immediate population.
- 17 B. In the Rural Industrial (RI) zone, cold storage facilities are only allowed for agricultural and
- 18 food uses.

34

35

#### 19 **17.415.520** Storage, indoor.

- A. Use prohibited in the Waaga Way Town Center area (see the Silverdale Design Standards
   located in Section 17.700 Appendix C3).
- 22 B. Use prohibited within the portion of the Gorst urban growth area between the Sinclair Inlet
- 23 shoreline and State Highways 3 and 16.
- 24 C. In any urban residential zone, storage, indoor must shall be:
- 25 1. accessory to the predominant residential use of the property.
- 26 2. sized consistently for the number of lots/units being served.
- 27 3. shall serve only the residents of a platted development or multifamily project.
- 28 D. In the Rural Commercial (RCO) or Rural Industrial (RI) zone, storage, indoor must be
- 29 screened from public view by a twenty-five-foot buffer in order to meet rural compatibility. The 30 applicant must demonstrate how the storage serves the immediate population.
- 31 E. In the Rural Industrial (RI) zone, cold storage facilities are only allowed for agricultural and 32 food uses.
- 33 F. In the Urban Village Center (UVC) zone:
  - 1. Self-service storage shall require a conditional use permit (C).
  - 2. Cold storage facilities and storage of vehicles and equipment shall be prohibited.
- 36 G. One piece of heavy equipment may be stored in any residential zone; provided, that it is
- 37 either enclosed within a permitted structure, or screened to the satisfaction of the director.

#### 38 **17.415.525** Storage, outdoor.

- A. Use prohibited in the Waaga Way Town Center area (see the Silverdale Design Standards
- 40 located in Section 17.700 Appendix C3).
- 41 B. In any urban residential zone, storage, outdoor shall:
- 42 1. be allowed only in conjunction with storage, indoor.
- 43 2. be accessory to a platted development or multifamily project.
- 44 2. be sized for the number of lots/units being served.
- 45 3. only serve the residents of the associated platted development or multifamily project.

110

- 4. be visually screened from adjacent properties by a sight-obscuring fence or natural vegetation buffer.
- 3 C. In the Rural Commercial (RCO) or Rural Industrial (RI) zone, storage, outdoor must be
- screened from public view by a twenty-five-foot buffer in order to meet rural compatibility. The
   applicant must demonstrate how the storage serves the immediate population.
- 6 D. In the Rural Industrial (RI) zone, cold storage facilities are only allowed for agricultural and 7 food uses.
- 8 E. In the Urban Village Center (UVC) zone, self-service storage shall require a conditional use
- 9 permit (C).
- 10 F. One piece of heavy equipment may be stored in any residential zone; provided, that it is either
- 11 enclosed within a permitted structure or screened to the satisfaction of the director.

# 12 **17.415.530** Temporary offices and model homes.

- A. Temporary offices and model homes must comply with the temporary permit provisions ofChapter 17.105.
- 15 B. In the Rural Employment Center (REC) and Twelve Trees Employment Center (TTEC)
- 16 zones, temporary offices and model homes shall be subject to the following permit review:
- 17 1. 0 3,999 square feet = P
- 18 2. 4,000 10,000 square feet = ACUP
- 19 3. 10,001 15,000 square feet = C
- 20 4. 15,001 square feet and above = X
- 21 C. A model home may be constructed within a subdivision prior to final plat approval. The
- purpose of the model homes shall be to demonstrate a variety of housing designs together with
   associated on-site improvements, e.g., landscaping, improved driveway, patios. Model homes
   shall be subject to the following requirements:
- 25 1. The subdivision shall have received preliminary plat approval;
- 26 2. One model home may be occupied as a temporary real estate office;
- 3. A model home may not be occupied as a dwelling unit or sold until the approved final platis recorded;
- 4. The number of model home permits that may be issued for any approved preliminary plator division thereof shall not exceed six;
- 31 5. If the lots to be used for model home purposes are in a block of two or more contiguous
- lots, temporary uses may be incorporated onto one or more lots, including temporary offices,
   parking, parks and playgrounds, subject to the approval of the director, and subject to
- 34 obtaining a temporary use permit, which shall authorize the temporary uses for a period of
- one year. The director may extend the temporary use permit for up to two additional periodsof six months each;
- 6. Lots used for model homes must be clear of restrictions or easements that may be subjectto line changes before recording;
- 39 7. Stormwater management facilities must be in place and/or approved for recording.
- 40 Temporary erosion control must be completed prior to occupancy of a model home;
- 8. Roads must be constructed to final alignment and grade such that the building inspector
  can determine if connecting driveways meet county standards prior to occupancy of a model
  home;
- 44 9. Permanent or temporary fire flow for the final plat must be approved by the fire marshal,
- 45 constructed and operational prior to occupancy of a model home; and
- 46 10. Final plat restoration bonds must be posted prior to occupancy of a model home.

#### 1 **17.415.535** Top soil production, stump grinding, firewood cutting, and composting.

- 2 In the Rural Residential (RR) or the Rural Protection (RP) zones, top soil production, stump
- 3 grinding, firewood cutting, and composting shall meet the following requirements:
- 4 A. The site must be one hundred thousand square feet or greater in size;
- 5 B. The use must take direct access from a county-maintained right-of-way;
- 6 C. A fifty-foot natural vegetation buffer must be maintained around the perimeter of the
- 7 property(ies) to provide adequate screening of the use from neighboring properties;
- 8 D. The subject property(ies) must be adjacent to an industrial zone or a complementary public
- 9 facility such as a sewage treatment plant or solid waste facility;
- 10 E. The use must mitigate noise, odor, dust and light impacts from the project; and
- 11 F. The use must meet all other requirements of this title.

### 12 **17.415.540** Tourism facilities, including outfitter and guide facilities.

- 13 A. In the Manchester Village Commercial (MVC) zone, terminals or facilities for motorized
- 14 equipment are prohibited.
- 15 B. In the Rural Employment Center (REC) zone, tourism facilities, including outfitter and guide
- 16 facilities shall be subject to the following permit review:
- 17 1. 0 3,999 square feet = P
- 18 2. 4,000 10,000 square feet = ACUP
- 19 3. 10,001 15,000 square feet = C
- 20 4. 15,001 square feet and above = X
- 21 **17.415.545** Tourism facilities, including seaplane and tour boat terminals.
- 22 Reserved.

#### 23 **17.415.550** Transitory accommodations.

- 24 Use shall comply with Chapter 17.505.
- 25 17.415.555 Transportation terminals, marine.
- 26 Reserved.
- 27 **17.415.560** Transportation terminals, non-marine.
- 28 Reserved.

#### 29 17.415.565 Transshipment facilities, including docks, wharves, marine rails, cranes, and

### 30 barge facilities.

- 31 Use prohibited in the Waaga Way Town Center area (see the Silverdale Design Standards
- 32 located in Section 17.700 Appendix C3).

### 33 17.415.570 Vacation Rentals.

- 34 Use prohibited within the portion of the Gorst urban growth area between the Sinclair Inlet
- 35 shoreline and State Highways 3 and 16.

### 36 17.415.575 Veterinary clinics/animal hospitals/wildlife shelter.

- 37 In Rural Protection (RP) or Rural Residential (RR) zones, all buildings and activities shall be set
- 38 back a minimum of fifty feet and thirty-five feet in all other zones from a side or rear lot line. All
- 39 such uses shall access directly to a county right-of-way determined to be adequate by the county
- 40 engineer and be able to provide access without causing traffic congestion on local residential
- 41 streets. Any such use shall not be materially detrimental to any adjacent (existing or future)
- 42 residential development due to excessive traffic generation, noise, light or other circumstances.

- 1 The director may increase setback, buffer and landscaping standards or impose other conditions
- 2 to address potential impacts.

#### 3 17.415.580 Warehousing and distribution.

- 4 A. In the Rural Industrial (RI) zone, warehousing and distribution shall be focused on
- 5 agricultural, food, or forestry uses only.
- 6 B. Use prohibited in the Waaga Way Town Center area (see the Silverdale Design Standards
- 7 located in Section 17.700 Appendix C3).

#### 8 17.415.585 Wireless communications facilities.

9 Uses shall comply with Chapter 17.510.

#### 10 **17.415.590** Wrecking yards and junk yards.

11 Reserved.

#### 12 17.415.595 Zoo, aquarium.

- 13 A. Use prohibited in the Waaga Way Town Center area (see the Silverdale Design Standards
- 14 located in Section 17.700 Appendix C3).
- 15 B. In the Rural Commercial (RCO) zone, an aquarium is prohibited.

# Section 186: Kitsap County Code Section 17.470.020, "Applicability – How to use design criteria", last amended by Ordinance 587-2020 is amended as follows:

#### 18 17.470.020 Applicability – How to use the design criteria.

19 A. Applicability.

20

21

- 1. The "requirements sections" in the following design criteria apply to each multifamily projectrequiring conditional use review under Chapter 17.540 or 17.550.
- 22 2. In addition to the requirements set forth in this chapter, the "requirements sections" set
  23 forth in Sections 17.480.160 and 17.480.180 to 17.480.240 shall apply to each
  24 multifamily project requiring review under subsection (A) of this section.

25 B. How to Use the Design Criteria. The "requirements sections" state the design criteria that

26 each project shall meet. These design criteria are intended to supplement the development


27 standards of the UCR, UM and UH zones. Where the provisions of this chapter conflict with the

- 28 provisions of Chapters 17.210 (UCR), 17.220 (UM), and 17.230 (UH), The provisions of the
- 29 zoning district shall apply if in conflict with this chapter. The "guidelines" which follow each
- 30 requirement statement are suggested ways to achieve the design intent. Each guideline is meant
- 31 to indicate the preferred conditions, but other equal or better design solutions will be considered
- 32 acceptable by the director or hearing examiner, so long as these solutions meet the intent of these
- 33 sections. They are to be applied with an attitude of flexibility, recognizing that each development
- 34 site and project will have particular characteristics that may suggest that some guidelines be
- 35 emphasized and others de-emphasized. However, while alternative solutions can be proposed,
- 36 none of the criteria in the requirement statements can be disregarded.
- 37 C. Parcels located within the boundary of the Port Gamble Redevelopment Plan approved
- 38 pursuant to Section 17.360C.030 shall refer to Appendix F to determine allowed uses, permits
- 39 required, and definitions. All other chapters of Kitsap County Code or an approved development
- 40 agreement not included in Appendix F shall still apply.
- 41 Section 187: Kitsap County Code Section 17.470.030, "Multifamily site design –
- 42 Orientation (UCR, UM, and UH zones)", last amended by Ordinance 534-2016 is amended
- 43 **as follows:**

#### 1 17.470.030 Multifamily site design – Orientation(UCR, UM and UH zones).

A. Requirement. Design multifamily projects to be oriented to public streets or common open spaces and to provide pedestrian and vehicular connections to existing neighborhoods.

- 4 B. Guidelines. Possible ways to achieve neighborhood connections include:
- 5 1. Use a modified street grid system where most buildings in a project front on a street.
- 6 Where no public streets exist, create a modified grid street system within the project.
- 7 2. Locate parking areas behind or under building and access such parking from alley-type
- 8 driveways. If driveway access from streets is necessary, minimum width driveway providing
- 9 adequate firefighting access should be used.
- 3. Provide each building with direct pedestrian access from the main street fronting thebuilding and from the back where the parking is located.
- 12 4. Another alternative may be to orient the buildings into U-shaped courtyards where the
- 13 front door/main entry into the building is from a front courtyard. Access to the courtyard
- 14 from the rear parking area should be through a well-lighted breezeway or stairway. This
- 15 alternative will work where projects abut an arterial or major collector street where the
- 16 quality of living could be enhanced with building facing into the courtyard. The buildings
- 17 would still be located between the street and parking lot.
- 18 5. The following illustrations depict site-planning techniques that orient multifamily projects
- 19 to streets, adding value and identity to the complex, by siting parking behind the buildings:



- 20
- Examples of preferred site planning that orients multifamily projects to streets, adding
  value and identity to the complex, by siting parking behind the buildings.

#### 23 Section 188: Kitsap County Code Section 17.520 "Marijuana Regulations" last amended

- 24 by Ordinance 535-2016 is repealed.
- 25

- NEW SECTION. <u>Section 189.</u> A new section is added to Chapter 17.700 "Appendices" as
   follows:
- 3

4 Appendix F – Allowed uses and additional regulations for parcels located within the

#### 5 boundary of the Port Gamble Redevelopment Plan approved pursuant to Section

- 6 **17.360C.030.**
- 7

8 Kitsap County Code Section 17.700 'Appendix F', only applies to parcels located inside the

9 boundaries of the Port Gamble Redevelopment Plan area. This Appendix intends to maintain
 10 consistency with Ordinance 586-2020 adopted by the Board of County Commissioners on April

consistency with Ordinance 586-2020 adopted by the Board of County Commissioners on April
 27, 2020 that applies to Port Gamble Rural Historic Town and adjacent rural areas regarding

12 revised definitions, allowed uses, allowed use footnotes, and development standards.

- 13 Development shall comply with all other chapters in Kitsap County Code Title 17 'Zoning' that
- 14 are not referenced in this appendix.
- 15

22

23

- 16 Please follow the steps below to use this appendix:
- Confirm that the parcel is located within the Port Gamble Master Plan area as shown
   on [map of Port Gamble Master Plan area] and the zoning designation.
- Refer to Appendix F to determine which uses are allowed on the parcel and how the
   uses are defined. Chapters included in Appendix F shall replace the chapters in Title
   17 'Zoning'.
  - 3. All other chapters of Kitsap County Code or an approved development agreement not included in Appendix F shall still apply.
- 2425 Chapters:
- 26 F.17.110 Definitions 27 F.17.410 Allowed Uses 28 F.17.470 Multifamily Development – Design Criteria 29 F.17.520 Marijuana Regulations 30 Chapter F.17.110 **DEFINITIONS** 31 32 Sections: 33 F.17.110.005 Generally. 34 Abutting. F.17.110.010 35 F.17.110.015 Access. 36 Accessory dwelling unit. F.17.110.020 37 Accessory living quarters. F.17.110.025 38 F.17.110.030 Accessory use or structure. 39 F.17.110.035 Adjacent. 40 F.17.110.040 Adjoining. 41 Adult family home. F.17.110.045 42 F.17.110.050 Reserved. 43 F.17.110.055 Alley.
- 44 F.17.110.057 (Repealed)
- 45 F.17.110.060 Animal.
- 46 F.17.110.065 Animal, small.

1	F.17.110.070	Animal hospital.
2	F.17.110.073	Antenna.
3	F.17.110.075	Amusement center.
4	F.17.110.085	Aquaculture practices.
5	F.17.110.087	Assembly and packaging operations.
6	F.17.110.090	Automobile repair.
7	F.17.110.095	Automobile service station.
8	F.17.110.100	Awning.
9	F.17.110.100	Base station.
9 10		
	F.17.110.105	Bed and breakfast house.
11	F.17.110.107	Bioretention facilities.
12	F.17.110.110	Board.
13	F.17.110.112	Boarding house.
14	F.17.110.120	Boat yard.
15	F.17.110.125	Breezeway.
16	F.17.110.126	Brew pubs.
17	F.17.110.130	Buffer.
18	F.17.110.132	Buffer, landscaping.
19	F.17.110.133	Buffer, screening.
20	F.17.110.135	Building.
21	F.17.110.137	Building coverage.
22	F.17.110.140	Building height.
23	F.17.110.145	Building line.
24	F.17.110.150	Caretaker's dwelling.
25	F.17.110.155	Carport.
26	F.17.110.156	Carrier.
<u>-</u> 0 27	F.17.110.157	Child care center.
28	F.17.110.160	Clinic.
20 29	F.17.110.165	Club.
30	F.17.110.168	Collocation.
31	F.17.110.169	
31		Community sewage disposal systems.
	F.17.110.170 F.17.110.171	Commission or planning commission.
33		Comprehensive plan.
34	F.17.110.175	Conditional use.
35	F.17.110.177	Conference center.
36	F.17.110.180	Congregate care facility.
37	F.17.110.185	Contiguous.
38	F.17.110.190	Convalescent, nursing or rest home.
39	F.17.110.195	Contractor's storage yard.
40	F.17.110.196	Cottage housing development.
41	F.17.110.197	County engineer.
42	F.17.110.199	Custom art and craft stores.
43	F.17.110.200	Day-care center.
44	F.17.110.205	Day-care center, family.
45	F.17.110.210	Density.
46	F.17.110.212	Density, maximum.

46 F.17.110.212 Density, maximum.

1	F.17.110.213	Density, minimum.
2	F.17.110.215	Department.
3	F.17.110.220	Development.
4	F.17.110.222	Development rights.
5	F.17.110.223	(Repealed)
6	F.17.110.225	Director.
7	F.17.110.227	Distributed antenna systems.
8	F.17.110.228	Drinking establishments.
9	F.17.110.240	Dwelling, single-family attached.
10	F.17.110.240	Dwelling, single-family detached.
10	F.17.110.242	Dwelling, duplex.
12	F.17.110.250	Dwelling, multiple-family.
13	F.17.110.255	Dwelling unit.
14	F.17.110.257	Emergency service communications.
15	F.17.110.260	Employees.
16	F.17.110.265	Exotic animal.
17	F.17.110.270	Family.
18	F.17.110.272	Fitness center.
19	F.17.110.275	Fence, sight-obscuring.
20	F.17.110.280	Forestry.
21	F.17.110.285	Foster home.
22	F.17.110.290	Frontage.
23	F.17.110.295	Garage, private.
24	F.17.110.301	General merchandise stores.
25	F.17.110.302	General office and management services.
26	F.17.110.303	Golf course.
27	F.17.110.305	Grade.
28	F.17.110.310	Green storm water infrastructure.
29	F.17.110.311	Green storm water solutions.
30	F.17.110.315	Gross floor area.
31	F.17.110.317	Guest house.
32	F.17.110.319	Habitable area.
33	F.17.110.320	Habitable floor.
34	F.17.110.321	Hardscaping.
35	F.17.110.321	Hard surface.
36	F.17.110.325	
30 37	F.17.110.323	Hearing examiner. Heavy equipment.
38		
	F.17.110.335	High-risk secured facility.
39 40	F.17.110.340	High capacity transit station areas.
40	F.17.110.345	Home business.
41	F.17.110.350	Home day-care.
42	F.17.110.355	Home owners' association.
43	F.17.110.360	Hospital.
44	F.17.110.365	Hotel/motel.
45	F.17.110.366	Immediate vicinity.
46	F 17 110 367	Impervious surface

46 F.17.110.367 Impervious surface.

1	F.17.110.368	Infill development.
2	F.17.110.369	Junk motor vehicle.
3	F.17.110.370	Junk yard.
4	F.17.110.375	Kennel.
5	F.17.110.380	Kennel, hobby.
6	F.17.110.390	Landscaping.
7	F.17.110.392	Large on-site sewage system (LOSS).
8	F.17.110.393	Lattice support structure.
9	F.17.110.395	Livestock.
10	F.17.110.396	Loading space.
11	F.17.110.400	Lot.
12	F.17.110.405	Lot area.
13	F.17.110.410	Lot, corner.
14	F.17.110.412	Lot, interior.
15	F.17.110.415	Lot coverage.
16	F.17.110.420	Lot depth.
17	F.17.110.430	Lot line.
18		Lot line, front.
19		Lot line, rear.
20		Lot line, side.
21		Lot of record.
22	F.17.110.455	Lot, through.
23	F.17.110.460	Lot width.
24	F.17.110.461	Low impact development.
25	F.17.110.462	Low impact development best management practices.
26	F.17.110.463	(Repealed)
27	F.17.110.465	Maintain.
28	F.17.110.470	Manufactured home.
29	F.17.110.473	Manufacturing and fabrication.
30	F.17.110.475	Marina.
31	F.17.110.477	Master plan.
32	F.17.110.480	(Repealed)
33	F.17.110.483	(Repealed)
34	F.17.110.484	Minimum functional height.
35	F.17.110.485	Mixed use development.
36	F.17.110.490	Mobile home.
37	F.17.110.493	Mobile home park.
38	F.17.110.494	Modification.
39 40	F.17.110.503	Monopole.
40	F.17.110.504	Movie/performance theater.
41	F.17.110.505	Native growth protection easement.
42 43	F.17.110.506	Native vegetation.
43 44	F.17.110.507	Net developable area.
44 45	F.17.110.508	Nonconforming lot.
45 46	F.17.110.510 F 17 110 512	Nonconforming use, nonconforming structure or nonconforming use of structure.

46 F.17.110.512 Nonmotorized recreational rentals.

### 1/19/2022

1	F.17.110.515	Nuisance.
2	F.17.110.513	
2		Nursery, retail.
3 4	F.17.110.525	Nursery, wholesale.
	F.17.110.530	Nursing or rest home.
5	F.17.110.535	Open space.
6	F.17.110.540	Ordinary high water mark.
7	F.17.110.545	Owner.
8	F.17.110.547	(Repealed)
9	F.17.110.548	Parcel.
10	F.17.110.550	Park.
11	F.17.110.555	Parking area, public.
12	F.17.110.560	Parking space.
13	F.17.110.565	Parking space, barrier free.
14	F.17.110.567	Parking space, compact.
15	F.17.110.568	Pedestrian-oriented facade.
16	F.17.110.569	Pedestrian-oriented space/plaza.
17	F.17.110.570	Pedestrian-friendly street.
18	F.17.110.571	Pedestrian walkways.
19	F.17.110.572	Performance based development (PBD).
20	F.17.110.575	Perimeter setback.
21	F.17.110.576	Permeable pavement.
22	F.17.110.577	Permitted use.
23	F.17.110.580	Person.
24	F.17.110.585	Pet.
25	F.17.110.590	Pet, nontraditional.
26	F.17.110.591	Pharmacies.
27	F.17.110.595	Pier.
28	F.17.110.600	Places of worship.
29	F.17.110.610	Planning commission.
30	F.17.110.615	Porch.
31	F.17.110.620	Portable sign.
32	F.17.110.625	Premises.
33	F.17.110.630	Private airport or heliport.
34	F.17.110.635	Prohibited use.
35	F.17.110.637	Project permit or project permit application.
36	F.17.110.640	Public facilities.
37	F.17.110.641	Public sewer system.
38	F.17.110.643	Race track, major.
39	F.17.110.644	Race track, minor.
40	F.17.110.645	Receiving areas and parcels.
41	F.17.110.646	Recreational amenity, active.
42	F.17.110.647	Recreational facility.
42 43	F.17.110.650	Recreational vehicle.
44	F.17.110.655	Recreational vehicle camping park.
44 45	F.17.110.656	Related equipment.
43 46	F.17.110.660	
40	F.17.110.000	Residential care facility.

1/19/2022 Zoning Use Tables Ordinance

1	F.17.110.662	Restaurant.
2	F.17.110.663	Restaurant, high-turnover.
3	F.17.110.665	Rezone.
4	F.17.110.666	Rural character.
5	F.17.110.667	Rural cluster.
6	F.17.110.668	Rural wooded incentive program development.
7	F.17.110.669	Sending areas and parcels.
8	F.17.110.671	Setback.
9	F.17.110.673	Shipping container.
10	F.17.110.675	Sign.
11	F.17.110.680	Sign permit.
12	F.17.110.683	Site.
13	F.17.110.685	Site plan.
14	F.17.110.686	Site-specific amendment.
15	F.17.110.687	Stealth technology.
16	F.17.110.688	Storage, hazardous materials.
17	F.17.110.689	Storage, self-service.
18	F.17.110.690	Storage, vehicles and equipment.
19	F.17.110.691	Storage, indoor.
20	F.17.110.692	Storage, outdoor.
20	F.17.110.693	Storage container.
$\frac{21}{22}$	F.17.110.695	Street.
23	F.17.110.697	Streetscape.
24	F.17.110.700	Structural alteration.
25	F.17.110.705	Structure.
23 26	F.17.110.706	Subarea plan.
20 27	F.17.110.707	(Repealed)
28	F.17.110.708	Substantially change.
20 29	F.17.110.700	Temporary sign.
30	F.17.110.715	Temporary structure.
31	F.17.110.720	Temporary use.
32	F.17.110.720	Tower.
33	F.17.110.721	Tower, guy-wired.
33 34	F.17.110.724	Tract.
35	F.17.110.728	Urban level of sanitary sewer service.
35 36	F.17.110.728	Use.
30 37	F.17.110.738	Vacation rental.
38	F.17.110.739	Vegetation-based low impact development best management practices.
39	F.17.110.740	Veterinary clinic.
40	F.17.110.745	Water-dependent use.
40 41	F.17.110.750	Water-enjoyment use.
42	F.17.110.755	Water-oriented use.
43	F.17.110.760	Water-related use.
44	F.17.110.763	Wildlife shelter.
44	F.17.110.764	Wireless.
43 46	F.17.110.765	(Repealed)
<del>4</del> 0	1.17.110.703	(repeared)

- 1 F.17.110.770 Wireless communication facility.
- 2 F.17.110.775 Wireless communication support structure.
- 3 F.17.110.780 (Repealed)
- 4 F.17.110.783 Wrecking yard.
- 5 F.17.110.785 Yard.
- 6 F.17.110.790 Yard, front.
- 7 F.17.110.795 Yard, rear.
- 8 F.17.110.800 Yard, side.
- 9 F.17.110.805 Zone.

#### 10 **F.17.110.005** Generally.

- 11 For the purpose of this title, certain terms, phrases, words and their derivatives shall be construed
- 12 as specified in this section and elsewhere in this title where specific definitions are provided.
- 13 Terms, phrases and words used in the singular include the plural and the plural the singular.
- 14 Terms, phrases and words used in the masculine gender include the feminine and the feminine
- 15 the masculine. The word "shall" is mandatory. The word "may" is discretionary. Where terms,
- 16 phrases and words are not defined, they shall have their ordinary accepted meanings within the
- 17 context with which they are used. The most current version of the English Webster's Dictionary
- 18 shall be considered as providing ordinary accepted meanings.

#### 19 **F.17.110.010** Abutting.

- 20 "Abutting" means adjoining with a common boundary line; except that where two or more lots
- 21 adjoin only at a corner or corners, they shall not be considered as abutting unless the common
- 22 property line between the two parcels measures ten feet or greater in a single direction. Where
- 23 two or more lots are separated by a street or other public right-of-way, they shall be considered
- <sup>24</sup> "abutting" if their boundary lines would be considered abutting if not for the separation provided
- 25 by the street or right-of-way.

#### 26 F.17.110.015 Access.

- 27 "Access" means the place, means, or way by which pedestrians and vehicles shall have safe,
- adequate, and usable ingress and egress to a property or use, as required by this title.

#### 29 F.17.110.020 Accessory dwelling unit.

- 30 "Accessory dwelling unit" means separate living quarters detached from the primary residence.
- 31 No mobile home or recreational vehicle shall be considered an accessory dwelling unit. This
- 32 definition excludes guest houses.

#### 33 F.17.110.025 Accessory living quarters.

34 "Accessory living quarters" means separate living quarters contained within the primary35 residence.

#### 36 F.17.110.030 Accessory use or structure.

- 37 "Accessory use or structure" means an activity or structure that is commonly associated with but
- 38 subordinate to any principal use or structure.

#### 39 **F.17.110.035** Adjacent.

40 "Adjacent" means the same as "abutting."

#### 1 **F.17.110.040** Adjoining.

2 "Adjoining" means the same as "abutting."

#### 3 F.17.110.045 Adult family home.

- 4 "Adult family home" means a dwelling licensed pursuant to Chapter 70.128 RCW in which a
- 5 person or persons provide personal care, special care, and room and board.

#### 6 **F.17.110.050 Reserved.**

#### 7 F.17.110.055 Alley.

- 8 "Alley" means a private or public right-of-way having a typical width of at least ten feet, but
- generally no more than twenty feet, which affords only secondary means of access to abutting
   properties. Alleys are not intended for general traffic circulation.

#### 11 F.17.110.057 (Repealed)\*

- 12 \* Editor's note: Former Section F.17.110.057, "Alternative technology," was repealed by
- 13 Ordinance 570 (2019). Subsection 7(5) (App. E) (part) of Ordinance 534 (2016) was formerly
- 14 codified in this section.

#### 15 **F.17.110.060 Animal.**

16 "Animal" means any live vertebrate creature, reptile, amphibian or bird, except man.

#### 17 **F.17.110.065** Animal, small.

"Animal, small" or "small animal" means any animal other than livestock used for agriculturalpurposes.

#### 20 F.17.110.070 Animal hospital.

- 21 "Animal hospital" means a place where animals or pets are given medical or surgical treatment,
- 22 and are cared for during the time of such treatment.

#### 23 F.17.110.073 Antenna.

- 24 "Antenna" means an apparatus designed for the purpose of emitting radio frequency (RF)
- 25 radiation, to be operated or operating from a fixed location pursuant to commission
- 26 authorization, for the transmission of writing, signs, signals, data, images, pictures, and sounds of
- 27 all kinds, including the transmitting device and any on-site equipment, switches, wiring, cabling,
- 28 power sources, shelters or cabinets associated with that antenna and added to a tower, structure,
- 29 or building as part of the original installation of the antenna. For most services, an antenna will
- 30 be mounted on or in, and is distinct from, a supporting structure such as a tower, structure or
- 31 building. However, in the case of AM broadcast stations, the entire tower or group of towers
- 32 constitutes the antenna for that station. For purposes of this section, the term "antenna" does not
- 33 include unintentional radiators, mobile stations, or devices authorized under CFR Title 15.

#### 34 F.17.110.075 Amusement center.

- 35 "Amusement center" means a commercially operated facility having one or more forms of
- 36 entertainment such as a bowling alley, indoor golf driving range, merry-go-round, roller coaster,
- 37 batting cages, electronic and/or video games, or miniature golf course.

#### 1 F.17.110.085 Aquaculture practices.

- 2 "Aquaculture practices" means the harvest, culture or farming of cultivated food fish, shellfish or
- 3 other aquatic plants and animals and includes fisheries enhancement, the mechanical harvesting
- 4 of shellfish and hatchery culture, excluding traditional noncommercial shellfish harvesting.

#### 5 F.17.110.087 Assembly and packaging operations.

- 6 "Assembly and packaging operations" means a facility where premanufactured components are
- 7 assembled to construct a product. Products may be packaged and moved off site for wholesale or
- 8 retail sale. This may include, but is not limited to, assembly and packaging of computer,
- 9 electronics, office equipment, fabricated metal products, and other products.

#### 10 F.17.110.090 Automobile repair.

- 11 "Automobile repair" means replacement of parts, motor service, rebuilding or reconditioning of
- 12 engines, painting, upholstering, detailing, or cleaning motor vehicles, recreational vehicles or trailers.
- 13

#### 14 F.17.110.095 Automobile service station.

- 15 "Automobile service station" means a building or lot having dispensers and storage tanks where
- fuels or oils for motor vehicles are dispensed, sold, or offered for sale. Service stations may 16
- include accessory convenience stores and minor automobile services, including car washes. 17

#### 18 F.17.110.100 Awning.

- "Awning" or "canopy" means a temporary or movable shelter (awning), or a fixed rigid shelter 19
- 20 (canopy) supported entirely by the exterior wall of the building and generally extending over a
- 21 pedestrian walkway. When used in conjunction with signs, only that portion of the awning or
- canopy that is actually used as a sign shall be included in sign area calculations. Lighting of the 22
- awning or canopy, whether directly, indirectly, or by backlighting, shall have no effect on the 23
- 24 sign requirements, unless lighted signs are specifically prohibited in that area or zone.

#### 25 **F.17.110.103** Base station.

- 26 "Base station" means the equipment and nontower supporting structure at a fixed location that
- 27 enables FCC-licensed or authorized wireless communications between user equipment and a
- 28 communications network.

#### 29 F.17.110.105 Bed and breakfast house.

- 30 "Bed and breakfast house" means a dwelling or separate structure which is used by the owner or
- primary resident to provide overnight guest lodging for compensation including not more than 31
- 32 ten guest rooms and which usually provides a morning meal as part of the room rate structure.

#### 33 F.17.110.107 Bioretention facilities.

- 34 "Bioretention facilities" means engineered facilities that treat storm water by passing it through a
- specified soil profile, and either retain or detain the treated storm water for flow attenuation. 35
- 36 Refer to the Stormwater Management Manual for Western Washington (Ecology Manual),
- 37 Chapter 7 of Volume V for bioretention BMP types and design specifications.

#### 38 F.17.110.110 Board.

39 "Board" means the Kitsap County board of county commissioners or their assigns.

#### 1 **F.17.110.112** Boarding house.

- 2 "Boarding house" means a building arranged or used for lodging for compensation, with or
- 3 without meals, with any number of guest rooms and not occupied as a single-family unit.

#### 4 **F.17.110.120 Boat yard.**

- 5 "Boat yard" means a place where boats are constructed, dismantled, stored, serviced, or repaired,
- 6 including maintenance work thereon and may include such facilities as a marine railway, dry
- 7 dock or tidal grid.

#### 8 F.17.110.125 Breezeway.

- 9 "Breezeway" means a structure for the principal purpose of connecting the main building or
- 10 buildings on a property with other main buildings or accessory buildings.

#### 11 **F.17.110.126 Brew pubs.**

- 12 "Brew pubs" shall mean a combination of retail, wholesale and manufacturing business that
- 13 brews and serves beer and/or food on the premises.

#### 14 **F.17.110.130 Buffer.**

- 15 "Buffer" or "buffering" means space, either landscaped or in a natural state, intended and
- 16 dedicated by easement or condition of approval to separate uses that may or may not conflict
- 17 with each other and to reduce visual, noise, odors and other impacts.

#### 18 F.17.110.132 Buffer, landscaping.

- 19 "Buffer, landscaping" means a buffer treatment within or along the perimeter of a development
- 20 that varies in numbers and types of vegetation and/or fencing depending on land uses.
- 21 Landscaping such as trees, shrubs, ground covers, fencing, or vegetation planted as part of low
- 22 impact development (LID) best management practices (BMPs) are to be provided as prescribed
- 23 by Chapter F.17.500.

#### 24 **F.17.110.133 Buffer, screening.**

- 25 "Buffer, screening" means a buffer of evergreen vegetation, vegetation planted as part of LID
- 26 BMPs, or sight-obscuring fencing intended to provide functional screening between different
- 27 uses, land use intensities and/or zones. Screening is to be installed or maintained as prescribed by
- 28 Chapter F.17.500.

### 29 F.17.110.135 Building.

30 "Building" means any structure used or intended for supporting or sheltering any use or31 occupancy.

#### 32 F.17.110.137 Building coverage.

- 33 "Building coverage" means the area of land that is covered by a building or structure that
- provides a hard surface. Building coverage also includes uncovered horizontal structures, such as
   decks, stairways, and entry bridges.

### 36 **F.17.110.140 Building height.**

- 37 "Building height" is the vertical distance above a reference datum measured to the highest point
- 38 of the coping of a flat roof or to the deck line of a mansard roof or to the average height of the
- 39 highest gable of a pitched or hipped roof.

#### 1 **F.17.110.145** Building line.

- 2 "Building line" means the perimeter of that portion of a building or structure nearest a property
- 3 line but excluding eaves, open space, terraces, cornices and other ornamental features projecting
- 4 from the walls of the building or structure.

#### 5 F.17.110.150 Caretaker's dwelling.

- 6 "Caretaker's dwelling" means a single-family residence accessory to a commercial or industrial
- 7 use intended for the purposes of providing supervision, maintenance or security of the property.

#### 8 F.17.110.155 Carport.

- 9 "Carport" means a roof designed to cover, but not enclose, automobile parking spaces and should
- 10 be open on two or more sides.

#### 11 **F.17.110.156 Carrier.**

- 12 "Carrier" means a telecommunications company that offers telecommunication services (as
- 13 defined in 47 U.S.C. §153(53)) to users of wireless devices through radio frequency signals.
- 14 Synonymous terms are "mobile service provider," "wireless service provider," "wireless carrier"
- 15 or "mobile carrier."

#### 16 **F.17.110.157** Child care center.

17 "Child care center" means the same as "day-care center."

#### 18 **F.17.110.160** Clinic.

- 19 "Clinic" means a building or portion of a building containing offices for providing
- 20 nonemergency chiropractic, medical, dental, or psychiatric services not involving overnight
- 21 housing of patients.

#### 22 **F.17.110.165** Club.

- 23 "Club" means a place where an association of persons organized for some common purpose
- 24 meet. This definition excludes places of worship and groups organized primarily for business
- 25 purposes.

#### 26 **F.17.110.168** Collocation.

- 27 "Collocation" means the use or addition of one or more wireless communications facilities on
- any existing structure, whether or not already used as a wireless communication facility.

#### 29 F.17.110.169 Community sewage disposal systems.

- 30 "Community sewage disposal system" means any system of piping, treatment devices and/or
- 31 other facilities which:
- A. Conveys, stores, treats and/or provides subsurface soil treatment and disposal on site or on
   adjacent or nearby property under the control of the users; and
- 34 B. The system is not connected to a public sewer system; and
- 35 C. Is designed to serve more than one single-family dwelling or one multifamily dwelling but
- 36 the design capacity does not exceed three thousand five hundred gallons of sewage volume per 37 day.

#### 1 F.17.110.170 Commission or planning commission.

2 "Commission" or "planning commission" means the Kitsap County planning commission.

#### 3 F.17.110.171 Comprehensive plan.

- 4 "Comprehensive plan" means the principles, objectives, and policies to guide growth and
- 5 development, as required under Chapter 36.70A RCW. The Kitsap County Comprehensive Plan
- 6 coordinates and provides policy direction for county programs and services, and establishes
- 7 urban/rural boundaries.

#### 8 F.17.110.175 Conditional use.

- 9 "Conditional use" means an activity specified by this title as a principal or an accessory use that
- 10 may be approved or denied based upon consistency with specific criteria (Chapters 17.540 and/or
- 11 17.550). Approval of a conditional use is subject to certain conditions. Conditional uses reviewed
- 12 by the planning department are administrative (ACUP); those reviewed by the hearing examiner
- 13 (C) require a public hearing.

#### 14 F.17.110.177 Conference center.

- 15 "Conference center" means a building or group of buildings with overnight accommodations and
- 16 meeting space, primarily intended for conferences, meetings, and retreats. Conference centers
- 17 may include facilities such as dining and banquet rooms, recreation rooms and other amenities.

#### 18 F.17.110.180 Congregate care facility.

- 19 "Congregate care facility" means any building in which people live in individual housing units
- 20 which provide for independent living while providing common living areas and limited services
- 21 such as health care, meals and housekeeping.

#### 22 **F.17.110.185** Contiguous.

23 "Contiguous" means the same as "abutting."

#### 24 F.17.110.190 Convalescent, nursing or rest home.

- 25 "Convalescent, nursing or rest home" means any building or premises in or on which sick,
- 26 injured, or infirm persons are housed, for a period in excess of twenty-four consecutive hours
- and furnished with meals and nursing care for hire.

#### 28 F.17.110.195 Contractor's storage yard.

- 29 "Contractor's storage yard" means a place where heavy equipment, vehicles, construction
- 30 equipment or any material commonly used in the erection of any structure, is stored or
- 31 accumulated. Sites that involve current construction of projects with active permits involving the
- 32 materials on site shall not be considered a contractor's storage yard.

#### 33 F.17.110.196 Cottage housing development.

- 34 "Cottage housing development" means a tract of land under single ownership or unified control
- 35 developed with four or more detached living structures sharing any of the following: common
- 36 kitchen and sanitation facilities, common area/courtyard and/or parking area.

#### 37 **F.17.110.197** County engineer.

- 38 "County engineer" means the director of the department of public works or a duly authorized
- designee as defined in RCW 36.75.010.

#### 1 F.17.110.199 Custom art and craft stores.

- 2 "Custom art and craft stores" shall mean a business in which finished, personal or household
- 3 items are produced and/or sold. Examples include, but are not limited to: pottery and candle
- 4 making; leather work; jewelry making; creation of sculpture or other artwork.

#### 5 F.17.110.200 Dav-care center.

- 6 "Day-care center" means a primary dwelling in which seven or more individuals, or a building
- 7 other than a primary dwelling in which any number of individuals, are cared for during some
- 8 portion of a twenty-four-hour period.

#### 9 F.17.110.205 Day-care center, family.

- 10 "Day-care center, family" means an owner- or manager-occupied primary dwelling and premises
- 11 in and on which not more than six individuals are cared for during some portion of a twenty-
- 12 four-hour period.

#### 13 F.17.110.210 Density.

14 "Density" means a ratio comparing the number of dwelling units with land area.

#### 15 F.17.110.212 Density, maximum.

- "Density, maximum" means the largest number of dwelling units that shall be developed on a 16
- property(s) within a specific zone based upon the gross acreage of the property(s). In 17
- 18 circumstances involving state or federal bald eagle habitat regulations, the calculation of
- 19 maximum density may be affected.

#### 20 F.17.110.213 Density, minimum.

- 21 "Density, minimum," unless otherwise specified by Section 17.420.060, means the fewest
- 22 number of dwelling units that shall be developed on a property(s) within a specific zone based 23
- upon the net developable acreage of the property(s).

#### 24 F.17.110.215 Department.

25 "Department" means the Kitsap County department of community development.

#### 26 F.17.110.220 Development.

- 27 "Development" means any manmade change to improved or unimproved real estate, including
- 28 but not limited to buildings or other structures, mining, dredging, filling, grading, paving,
- 29 excavation, or drilling operations and other land-disturbing activities.

#### 30 **F.17.110.222** Development rights.

- "Development rights" means the residential building rights permitted to a lot or parcel within a 31
- 32 sending area, as defined in this chapter, based on the gross density, established pursuant to the
- 33 Kitsap County zoning map and this title, and measured in base dwelling units per developable
- 34 acre.

#### 35 F.17.110.223 (Repealed)\*

- 36 \* Former Section 7.110.223, "Directional panel antenna," was repealed by Ordinance 570
- (2019). Subsection 7(5) (App. E) (part) of Ordinance 534 (2016) was formerly codified in this 37
- 38 section.

#### 1 **F.17.110.225** Director.

- 2 "Director" means the director of the Kitsap County department of community development or a
- 3 duly authorized designee.

#### 4 F.17.110.227 Distributed antenna systems.

- 5 "Distributed antenna systems" means network of spatially separated antenna sites connected to a
- 6 common source that provides wireless service within a geographic area or structure.

#### 7 F.17.110.228 Drinking establishments.

- 8 "Drinking establishments" means a business primarily engaged in the retail sale of alcoholic
- 9 beverages for consumption on the premises, including night clubs, bars, and taverns. It shall not
- 10 mean premises primarily engaged in the retail sale of food for consumption on the premises,
- 11 where the sale of alcoholic beverages is clearly accessory and incidental (e.g., comprises less
- 12 than twenty percent of the gross receipts). This definition excludes brew pubs.

#### 13 **F.17.110.240** Dwelling, single-family attached.

- 14 "Dwelling, single-family attached" or "attached single-family dwelling" means a single dwelling
- 15 unit designed for occupancy by not more than one family and separated from adjacent units by
- 16 one or more common vertical walls where each dwelling includes adjacent dwelling-specific
- 17 yard area within its ownership.

#### 18 F.17.110.242 Dwelling, single-family detached.

- 19 "Dwelling, single-family detached" or "detached single-family dwelling" means a single
- 20 dwelling unit designed for occupancy by not more than one family that is physically separated
- 21 from any other dwelling unit.

#### 22 **F.17.110.245** Dwelling, duplex.

- 23 "Dwelling, duplex," means a building containing two dwelling units and designed for occupancy
- by not more than two families. A duplex may not be considered a primary residence for the
- 25 purposes of constructing an accessory dwelling unit or accessory living quarters.

### 26 F.17.110.250 Dwelling, multiple-family.

- 27 "Dwelling, multiple-family" means a building or portion thereof containing three or more
- 28 dwelling units and designed for occupancy by three or more families.

#### 29 **F.17.110.255 Dwelling unit.**

- 30 "Dwelling unit" means a single unit providing complete, independent living facilities for one or
- 31 more persons, including permanent provisions for living, sleeping, eating, cooking and
- 32 sanitation. A recreational vehicle is not considered a dwelling unit.

#### 33 F.17.110.257 Emergency service communications.

- 34 "Emergency service communications" means any police, fire, emergency, and/or medical
- 35 wireless communication of radio frequency (RF) signals through electromagnetic energy.

#### 36 **F.17.110.260 Employees.**

37 "Employees" means all persons, including proprietors, working on the premises.

### 38 **F.17.110.265 Exotic animal.**

39 "Exotic animal" means:

- 1 A. Any species of animal whose venom is commonly known to be capable of inflicting serious
- 2 physical harm or death to human beings, livestock, dogs or cats.
- 3 B. Nonhuman primates including prosimians.
- 4 C. All members of the Ursidae family (e.g., bears).
- 5 D. Nondomesticated members of the Felidae family (e.g., cats).
- 6 E. Nondomesticated members of the Canidae family (e.g., dogs) and their hybrids, including 7 wolves, coyotes and foxes.
- 8 F. All members of the crocodilian order (e.g., alligators, crocodiles, caiman and gavials).
- 9 G. All members of the Melinae, Mellivorinae and Taxideinae subfamilies (e.g., badgers).

#### 10 **F.17.110.270 Family.**

- 11 "Family" means two or more persons customarily living together as a single housekeeping unit
- 12 and using common cooking facilities, as distinguished from a group occupying a hotel, club,
- 13 boarding or lodging house, or other group of unrelated individuals.

#### 14 **F.17.110.272** Fitness center.

- 15 "Fitness center" means a place of business with equipment and facilities for exercising and
- 16 improving physical fitness. Examples include health clubs, boxing gyms and micro-gyms.

### 17 F.17.110.275 Fence, sight-obscuring.

- 18 "Fence, sight-obscuring" or "sight-obscuring fence" means a fence or combination of fence and
- 19 planting arranged in such a way as to screen areas from view.

### 20 F.17.110.280 Forestry.

21 "Forestry" means the use of land for producing and caring for a forest, including the harvesting22 of timber.

### 23 **F.17.110.285 Foster home.**

- 24 "Foster home" means a dwelling unit in which a full-time resident provides care and supervision
- 25 on a full-time basis to not more than six children or to not more than three expectant mothers.

### 26 **F.17.110.290 Frontage.**

- 27 "Frontage" means the actual length of the front property line abutting a street or alley (if no
- street frontage), or length of the property line of a flag lot that most closely parallels the street in which it receives access.

### 30 F.17.110.295 Garage, private.

- 31 "Garage, private" means an accessory building or part of a main building intended primarily for
- 32 the storage of motor vehicles owned or used by occupants of the main building.

### 33 F.17.110.301 General merchandise stores.

- 34 "General merchandise stores" means stores that sell a wide variety of grocery and nongrocery
- 35 items, including, but not limited to: fresh foods; packaged foods for preparation and consumption
- 36 in the home; household supplies; consumer electronics; hardware; apparel; and sporting goods.

#### 1 F.17.110.302 General office and management services.

- 2 "General office and management services" means the offices of real estate agencies, advertising
- 3 agencies, mailing services and postal substations, employment agencies, insurance agencies,
- 4 management and consulting firms, accountants, attorneys, security brokers, architects, surveyors,
- 5 tax preparation services, computer software development, and other similar business services.
- 6 This term also includes the administrative offices for businesses whose primary activity may be a
- 7 nonoffice use conducted elsewhere. This definition excludes engineering and construction firms
- 8 and financial, banking, mortgage and title institutions.

#### 9 **F.17.110.303** Golf course.

- 10 "Golf course" means an area designed and used for playing golf, including all accessory uses
- 11 incidental to the operation of the facility, including driving ranges.

#### 12 **F.17.110.305 Grade.**

- 13 "Grade" means the average point of elevation of the finished surface of the ground within five
- 14 feet of a building or structure.

#### 15 F.17.110.310 Green storm water infrastructure.

- 16 "Green storm water infrastructure" (GSI) means and is also known as low impact development
- 17 (LID). Refer to the definition for "low impact development," which is the preferred term used by
- 18 the county.

#### 19 F.17.110.311 Green storm water solutions.

- 20 "Green storm water solutions" (GSS) means and is also known as low impact development
- 21 (LID). Refer to the definition for "low impact development," which is the preferred term used by
- the county.

#### 23 F.17.110.315 Gross floor area.

- 24 "Gross floor area" means the sum of horizontal areas of floors of a building when measured from
- 25 the exterior faces of exterior walls or, if appropriate, from the center line of dividing walls. Gross
- 26 floor area generally excludes vent shafts, covered walkways, porches, and similar areas.
- 27 However, gross floor area shall include decks, or porches when covered by a roof or portion of
- the floor above.

#### 29 **F.17.110.317** Guest house.

- 30 "Guest house" means living quarters in an accessory building for the use of the occupant,
- 31 persons employed on the premises, or for temporary use by guests of the occupant. Such quarters
- 32 have no kitchen facilities and are not otherwise used as a separate dwelling unit.

#### 33 **F.17.110.319** Habitable area.

- 34 "Habitable area" means the entire area of a dwelling unit or living quarters used for living,
- sleeping, eating and/or cooking. Storage areas and garages are excluded from calculations ofhabitable area.

#### 37 **F.17.110.320** Habitable floor.

- 38 "Habitable floor" means any floor usable for living purposes including working, sleeping, eating,
- 39 cooking, or recreating uses, or any combination of these uses. A floor used only for storage
- 40 purposes is not a "habitable floor."

#### 1 **F.17.110.321** Hardscaping.

2 "Hardscaping" means the placement of nonplant elements such as fountains, patios, decks, street
 3 furniture, and ornamental concrete or stonework areas.

#### 4 **F.17.110.322** Hard surface.

5 "Hard surface" means an impervious surface, a permeable pavement, or a vegetated roof.

#### 6 F.17.110.325 Hearing examiner.

- 7 "Hearing examiner" means a person appointed to hear or review certain land use applications
- 8 and appeals pursuant to Title 21, Land Use and Development Procedures.

#### 9 F.17.110.330 Heavy equipment.

- 10 "Heavy equipment" means, but shall not be limited to, self-powered, self-propelled or towed
- 11 mechanical devices, equipment and vehicles of the nature customarily used for commercial
- 12 purposes such as tandem axle trucks, graders, backhoes, tractor trailers, cranes and lifts but
- 13 excluding automobiles, recreational vehicles, boats and their trailers and equipment used for
- 14 agricultural purposes.

#### 15 F.17.110.335 High-risk secured facility.

- 16 "High-risk secured facility" means a facility that provides court-ordered housing, supervision
- 17 and twenty-four-hour security, and coordinates treatment services for persons who are found by
- 18 the court to be a "sexually violent predator" or pose a likelihood of serious harm to others as
- 19 defined in RCW 71.05.020 and are civilly committed to a less restrictive alternative as defined in
- 20 state law. Such facilities accommodate two or more persons placed by the court plus treatment
- 21 and support staff. A high-risk secured facility does not include:
- A. Secure community transition facilities proposed under the authority of, and consistent with,
   the provisions of Chapter 71.09 RCW; or
- B. Nursing homes, assisted living facilities, or adult family homes that become licensed as enhanced services facilities as defined in RCW 70.97.060(4).

#### 26 F.17.110.340 High capacity transit station area.

- 27 "High capacity transit station areas" include only those portions of urban growth areas within:
- 28 A. One-half mile of the following public ferry terminals:
- 1. Kingston Washington State Ferry and Kitsap Transit Fast Ferry (see boundary in Chapter
   17.700, Appendix E1).

#### 31 **F.17.110.345** Home business.

- 32 "Home business" means a commercial or industrial use (excluding retail) conducted within a
- 33 dwelling, which use is clearly secondary to the use of the dwelling for residential purposes.

#### 34 **F.17.110.350** Home day-care.

35 "Home day-care" means the same as "day-care, family."

#### 1 F.17.110.355 Home owners' association.

- 2 "Home owners' association" means a nonprofit organization as defined by the state of
- 3 Washington operating under recorded land agreements established through which the following 4 take place:
- 5 A. Each person owning or purchasing a lot in a planned unit or other described land area is 6 automatically a member by such ownership or purchase;
- 7 B. Each lot may be automatically subject to a charge for a proportionate share of the expenses
- 8 for the organization's activities, including but not limited to maintaining a common property,
- 9 such as streets, walkways, recreational facilities, or grounds policing; and
- 10 C. Construction and maintenance responsibilities for any undivided property are identified andassigned.

#### 12 **F.17.110.360 Hospital.**

- 13 "Hospital" means any institution, place, building, or agency which maintains and operates
- 14 organized facilities for the diagnosis, care, and treatment of human illness, including
- 15 convalescence and also including care during and after pregnancy; or which maintains and
- 16 operates organized facilities for any such purpose, and to which persons may be admitted for
- 17 overnight stay or for a longer period. This definition excludes clinics.

#### 18 **F.17.110.365 Hotel/motel.**

- 19 "Hotel/motel" means a building in which lodging is provided and offered to the public for
- 20 compensation and which is open to transient guests. This definition excludes bed and breakfast21 houses.

#### 22 F.17.110.366 Immediate vicinity.

- 23 "Immediate vicinity" means an area to include all lots, parcels, tracts, roadways or other
- 24 property(s) within a four-hundred-foot radius of a subject property.

#### 25 F.17.110.367 Impervious surface.

- 26 "Impervious surface" means a nonvegetated surface area that either prevents or retards the entry
- 27 of water into the soil mantle as under natural conditions prior to development or causes water to
- run off the surface in greater quantities or at an increased rate of flow from the flow present
- 29 under natural conditions prior to development. Common impervious surfaces include, but are not
- 30 limited to, rooftops, walkways, patios, driveways, parking lots or storage areas, concrete or
- 31 asphalt paving, gravel roads, packed earthen materials, and oiled, macadam or other surfaces that
- 32 similarly impede the natural infiltration of storm water. Open, uncovered retention/detention
- 33 facilities shall not be considered as impervious surfaces for the purposes of determining whether
- 34 the thresholds for application of minimum requirements are exceeded. Open, uncovered
- 35 retention/detention facilities shall be considered impervious surfaces for purposes of runoff
- 36 modeling.

#### 37 F.17.110.368 Infill development.

- 38 "Infill development" means the construction of housing or other uses on vacant or underutilized
- 39 properties bordered on a minimum of two sides by existing development which is consistent with
- 40 the current density and zoning of the area.

#### 1 **F.17.110.369** Junk motor vehicle.

- 2 "Junk motor vehicle" means a motor vehicle meeting at least three of the following
- 3 requirements:
- 4 (a) Is three years old or older;
- 5 (b) Is extensively damaged, such damage including, but not limited to, any of the following: a
- 6 buildup of debris that obstructs use, broken window or windshield; missing wheels, tires,
- 7 tail/headlights, or bumpers; missing or nonfunctional motor or transmission; or body damage;
- 8 (c) Is apparently inoperable; or
- 9 (d) Has an approximate fair market value equal only to the approximate value of the scrap in it.
- 10 "Junk motor vehicle" does not include a vehicle or part thereof that is completely enclosed
- 11 within a building in a lawful manner where it is not visible from the street or other public or
- 12 private property, or a vehicle or part thereof that is stored or parked in a lawful manner on
- 13 private property in connection with the business of a licensed dismantler or licensed vehicle
- 14 dealer and is fenced according to the requirements of RCW 46.80.130.

#### 15 **F.17.110.370** Junk yard.

- 16 "Junk yard" means a place where waste or scrap materials are stored, bought, sold, accumulated,
- 17 exchanged, baled, packaged, disassembled or handled including, but not limited to, scrap metals,
- 18 paper, rags, tires, and bottles, and such worn out or discarded material, excluding approved
- 19 recycling centers.

#### 20 F.17.110.375 Kennel.

- 21 "Kennel" means any place or entity where five or more cats or dogs are boarded for the primary
- 22 purpose of compensation, or where pets are housed for resale, such as pet shops, but not
- 23 including a veterinary hospital where boarding is incidental to treatment.

#### 24 F.17.110.380 Kennel, hobby.

- 25 "Hobby kennel" means any indoor or outdoor facility where cats and/or dogs are routinely
- 26 housed or maintained by or for any person or entity that is not an animal welfare organization
- and that desires to breed or maintain five or more spayed or neutered adult cats and/or five or
- 28 more spayed or neutered adult dogs at the same location or residence, for primarily
- 29 noncommercial purposes.

### 30 **F.17.110.390** Landscaping.

- 31 "Landscaping" means the placement, preservation, or replacement of trees, grass, shrubs, plants,
- 32 flowers, and other vegetative materials in accordance with an approved landscaping plan meeting
- adopted landscaping plan, design, and installation standards. Artificial plants, shrubs, bushes,
- 34 flowers, and materials in movable containers shall not be considered "landscaping" for purposes
- of this title. Vegetation planted as part of LID BMPs shall be considered "landscaping" for
- 36 purposes of this title where all landscape requirements in Title 17 are met.

#### 37 F.17.110.392 Large on-site sewage system (LOSS).

- 38 "Large on-site sewage system (LOSS)" means an on-site sewage system (OSS) that consists of
- 39 an integrated system of components, located on or nearby the property it serves, that conveys,

- 1 stores, treats, and provides subsurface soil treatment and disposal of domestic sewage with
- 2 design flows of at least three thousand five hundred gallons of sewage volume per day up to and
- 3 including one hundred thousand gallons of sewage volume per day.

#### 4 F.17.110.393 Lattice support structure.

- 5 "Lattice support structure" means a self-supporting three- or four-sided, open, metal frame
- 6 structure used to support telecommunication equipment.

#### 7 F.17.110.395 Livestock.

- 8 "Livestock" means horses, bovine, sheep, goats, swine, reindeer, donkeys, mules, llamas and any
- 9 other hoofed animal, large and small (small being one hundred fifty pounds or less).

#### 10 **F.17.110.396 Loading space.**

"Loading space" means a space for temporary parking of a vehicle while loading and unloadingcargo or passengers.

#### 13 **F.17.110.400 Lot.**

- 14 "Lot" means platted or unplatted parcel of land which meets the minimum area, setbacks and
- widths required by this title for occupancy by a principal use and meets the access requirementsof this title.

#### 17 **F.17.110.405** Lot area.

- 18 "Lot area" means the horizontal area within the boundary lines of a lot excluding public and
- 19 private streets, tidelands, shorelands and the panhandle of a flag lot if the panhandle is less than
- 20 thirty feet in width. Areas consisting of only these exceptions are not considered lots. Further,
- 21 rural lots shall be considered five acres if the lot is one-one-hundred-twenty-eighth of a section,
- 22 ten acres if the lot is one-sixty-fourth of a section, and twenty acres if the lot is one-thirty-second
- 23 of a section.

### 24 **F.17.110.410** Lot, corner.

- 25 "Lot, corner" or "corner lot" means a lot abutting upon two or more streets at their intersection,
- 26 or upon two parts of the same street; such street or parts of the same street forming an interior
- angle of less than one hundred thirty degrees within the lot lines.

### 28 **F.17.110.412** Lot, interior.

29 "Lot, interior" or "interior lot" means a lot or parcel of land other than a corner lot which does30 not abut a public street.

### 31 **F.17.110.415** Lot coverage.

32 "Lot coverage" means that percentage of the total lot area covered by buildings.

### 33 **F.17.110.420** Lot depth.

- 34 "Lot depth" means the horizontal distance between the midpoint of the front and opposite,
- usually, the rear lot line. In the case of a corner lot, the depth shall be the length of its longestfront lot line.

### 37 **F.17.110.430** Lot line.

- 38 "Lot line" means any line bounding a lot as herein defined. Lot lines for unusual lot
- 39 configurations may be determined by the director.

#### 1 **F.17.110.435** Lot line, front.

- 2 "Lot line, front" or "front lot line" means that boundary of a lot which is along a street or
- 3 approved private road or easement, or, for a flag lot, approximately parallel to a street or
- 4 approved private road or easement; and thus generally where access is from.

#### 5 **F.17.110.440** Lot line, rear.

- 6 "Lot line, rear" or "rear lot line" means that boundary of a lot which is most distant from the
- 7 front lot line; or the ordinary high water mark on waterfront property.

#### 8 F.17.110.445 Lot line, side.

9 "Lot line, side" or "side lot line" means any boundary of a lot which is not a front or rear lot line.

#### 10 **F.17.110.450** Lot of record.

- 11 "Lot of record" means a lot which was created in accordance with the laws and regulations in
- 12 effect at the time it was created and is shown on the records of the county assessor or county
- 13 auditor.

#### 14 **F.17.110.455** Lot, through.

"Lot, through" or "through lot" means an interior lot having frontage on two streets and/orhighways.

#### 17 **F.17.110.460** Lot width.

18 "Lot width" means the average horizontal distance between the side lot lines.

#### 19 **F.17.110.461** Low impact development.

- 20 "Low impact development" (LID) means a storm water and land use management strategy that
- 21 strives to mimic pre-disturbance hydrologic processes of infiltration, filtration, storage,
- 22 evaporation and transpiration by emphasizing conservation, use of on-site natural features, site
- 23 planning, and distributed storm water management practices that are integrated into a project
- 24 design. LID is also known as green storm water infrastructure or green storm water solutions.
- LID is the preferred term used by the county.

#### 26 F.17.110.462 Low impact development best management practices.

- 27 "Low impact development best management practices" (LID BMPs) means distributed storm
- 28 water management practices, integrated into a project design, that emphasize pre-disturbance
- 29 hydrologic processes of infiltration, filtration, storage, evaporation and transpiration. LID BMPs
- 30 include, but are not limited to, bioretention, rain gardens, permeable pavements, roof downspout
- 31 controls, dispersion, soil quality and depth, minimum excavation foundations, vegetated roofs,
- 32 and water reuse.

### 33 F.17.110.463 (Repealed)\*

- <sup>34</sup> \* Former Section 17.110.463, "Macro antenna array," was repealed by Ordinance 570 (2019).
- 35 Subsection 23 of Ordinance 540 (2016) and § 7(5) (App. E) (part) of Ordinance 534 (2016) were
- 36 formerly codified in this section.

### 37 **F.17.110.465 Maintain.**

- 38 "Maintain" means to cause or allow to continue in existence. When the context indicates, the
- 39 word means to preserve and care for a structure, improve or condition an area to such an extent

- 1 that it remains attractive, safe, presentable, and carry out the purpose for which it was installed,
- 2 constructed, or required.

#### 3 F.17.110.470 Manufactured home.

- 4 "Manufactured home" means a single-family dwelling constructed after June 15, 1976, and built
- 5 according to the Department of Housing and Urban Development Manufactured Home
- 6 Construction and Safety Standards Act. A manufactured home is built on a permanent chassis.

#### 7 F.17.110.473 Manufacturing and fabrication.

- 8 "Manufacturing and fabrication" means the transformation of materials or substances into new
- 9 products, including construction and assembling of component parts, and the blending of
- 10 materials such as lubricating oils, plastics, resins or liquors.
- 11 A. Light: Light manufacturing and fabrication is characterized by the use being contained
- 12 within buildings, and materials or equipment used in production not being stored outside. Light
- 13 manufacturing and fabrication activities do not generate external emissions such as smoke, odor,
- 14 noise, vibrations or other nuisances outside the building. This definition may include, but is not
- 15 limited to, manufacture and fabrication of electronic components, software, office products,
- 16 furniture, glass products, and other manufacturing and fabrication uses as determined by the
- 17 reviewing official.
- 18 B. Medium: Medium manufacturing and fabrication is characterized by need for only very
- 19 limited areas of outdoor storage and may create minor external environmental impacts during the
- 20 conduct of operations but most impacts are contained on site. This definition may include, but is
- 21 not limited to, manufacture and fabrication of paints, printing ink, leather goods, and other
- 22 manufacturing and fabrication uses as determined by the reviewing official.
- 23 C. Heavy: Heavy manufacturing and fabrication uses are often characterized by the need for
- 24 large outdoor areas in which to conduct operations, and typically results in environmental
- 25 impacts beyond their own sites. This definition may include, but is not limited to, manufacture
- and fabrication of automotive vehicles and their parts, cement, brick, lime, gypsum, asphalt, and
- 27 other manufacturing and fabrication uses as determined by the reviewing official. This definition
- 28 excludes manufacture and fabrication of hazardous materials.
- 29 D. Hazardous: Hazardous manufacturing and fabrication uses are those engaged in the
- 30 manufacture or fabrication of materials that are flammable, explosive, or present hazards to the
- 31 public health, safety, and welfare, including all substances and materials defined as hazardous
- 32 materials, hazardous substances, or hazardous waste.

# 33 **F.17.110.475 Marina**.

- 34 "Marina" means a public or private facility which for compensation provides moorage or wet or
- 35 dry storage for watercraft and may offer marine-related sales and services.

# 36 **F.17.110.477 Master plan.**

- 37 "Master plan" means a large-scale development plan to guide the long-term physical
- 38 development of a particular area. Such a plan shall be prepared and approved pursuant to Chapter
- 39 17.440.

#### 1 **F.17.110.480** (Repealed)\*

- 2 \* Former Section 17.110.480, "Micro antenna array," was repealed by Ordinance 570 (2019).
- 3 Subsection 7(5) (App. E) (part) of Ordinance 534 (2016) was formerly codified in this section.

#### 4 F.17.110.483 (Repealed)\*

- 5 \* Former Section 17.110.483, "Mini antenna array," was repealed by Ordinance 570 (2019).
- 6 Subsection 7(5) (App. E) (part) of Ordinance 534 (2016) was formerly codified in this section.

#### 7 F.17.110.484 Minimum functional height.

- 8 "Minimum functional height" means the shortest height at which a proposed wireless
- 9 communications facility can perform its intended function, including communications and
- 10 collocation. Minimum functional height is measured vertically from the ground level to the
- 11 highest point on the structure, including antennas and subsequent alterations.

#### 12 F.17.110.485 Mixed use development.

- 13 "Mixed use development" means the development of a site or building with a combination of
- 14 residential and nonresidential uses in a single or physically integrated group of buildings.

#### 15 **F.17.110.490** Mobile home.

- 16 "Mobile home" means a factory-built single-family dwelling constructed prior to June 15, 1976,
- 17 to standards other than the Department of Housing and Urban Development Manufactured Home
- 18 Construction and Safety Standards Act.

#### 19 **F.17.110.493** Mobile home park.

- 20 "Mobile home park" means a tract of land developed or operated as a unit with individual leased
- 21 sites and facilities to accommodate two or more mobile homes or manufactured homes.

### 22 **F.17.110.494 Modification.**

- 23 "Modification" means any change made to an existing wireless communications facility
- 24 (facility). A modification constitutes a substantial change if (1) the change to the facility meets
- 25 the definition of "substantial change" herein provided; (2) the change would defeat the existing
- concealment elements of the facility; or (3) the change does not comply with pre-existing
- 27 conditions associated with the prior approval of construction or modification of the facility.

### 28 **F.17.110.503 Monopole.**

- 29 "Monopole" means a wireless communications facility that consists of a single pole structure
- designed and erected on the ground or on top of a structure to support communications antennas
   and connecting appurtenances.

### 32 F.17.110.504 Movie/performance theater.

- 33 "Movie/performance theater" means a facility for showing films and performance art, including
- 34 accessory retail sales of food and beverages. This definition excludes adult entertainment uses.

### 35 F.17.110.505 Native growth protection easement.

- 36 "Native growth protection easement" means a protected corridor vegetated with native trees,
- 37 shrubs and groundcover that connects critical areas or permanently preserved natural areas
- 38 within or adjacent to and across the project site.

#### 1 F.17.110.506 Native vegetation.

- 2 "Native vegetation" means vegetation comprised of plant species, other than noxious weeds, that
- 3 are indigenous to the coastal region of the Pacific Northwest and which reasonably could have
- 4 been expected to naturally occur on the site. The Native Plant Listing for Kitsap County may be
- 5 obtained from the department of community development.

#### 6 F.17.110.507 Net developable area.

- 7 "Net developable area" means the site area after subtracting all rights-of-way, critical areas
- 8 (including bald eagle habitat regulations) and their buffers, storm water controls, recreational
- 9 facilities, public facilities, community drainfields or other area-wide sanitary sewer facilities, and
- 10 open space.

#### 11 F.17.110.508 Nonconforming lot.

- 12 "Nonconforming lot" means a lot was lawfully created but does not conform to the lot
- 13 requirements of the zone in which it was located as established by this title or other ordinances or
- 14 amendments thereto.

#### 15 F.17.110.510 Nonconforming use, nonconforming structure or nonconforming use of

- 16 structure.
- 17 "Nonconforming use, nonconforming structure or nonconforming use of structure" means,
- respectively, a use of land, a structure or use of a structure which was lawfully established or 18
- 19 built and which has been lawfully continued but which does not conform to the regulations
- 20 established by this title or amendments thereto.

#### 21 F.17.110.512 Nonmotorized recreational rentals.

- 22 "Nonmotorized recreational rentals" means any form of transportation that provides personal or
- 23 goods mobility by methods other than a motor.

#### 24 F.17.110.515 Nuisance.

25 "Nuisance" means, in addition to those definitions contained in Chapters 7.48 and 9.66 RCW, as 26 amended, any violation of this title shall constitute a nuisance, per se.

#### 27 F.17.110.520 Nurserv, retail.

- 28 "Nursery, retail" means an establishment where trees, shrubs and other plant materials are
- 29 grown, propagated and/or stored for purpose of sale directly to the public.

#### 30 F.17.110.525 Nursery, wholesale.

- 31 "Nursery, wholesale" or "wholesale nursery" means an establishment where trees, shrubs or
- 32 other plants are propagated on the property and/or continuously grown to a larger size for a
- 33 period no less than one complete growing season and that is not open to the public on a regular
- 34 basis. Temporary outdoor stands for the periodic and occasional sale of plants which are grown
- 35 on the premises shall not disgualify an establishment for definition as a wholesale nursery. No
- 36 bark, mulch, fertilizer or other similar landscape supply may be sold.

#### 37 F.17.110.530 Nursing or rest home.

38 See Section 17.110.190, Convalescent, nursing or rest home.

#### 1 **F.17.110.535** Open space.

- 2 "Open space" shall mean land used for outdoor active or passive recreational purposes or for
- 3 critical area or resource land protection, including structures incidental to these open space uses,
- 4 including associated critical area buffers, but excluding land occupied by dwellings or hard
- 5 surfaces not related to the open space uses and yards required by this title for such dwellings or
- 6 hard surfaces. Open space may be used for native vegetation, drought-tolerant vegetation, and
- 7 vegetated LID facilities. "Open space" is further divided into the following categories:
- A. "Common open space" shall mean space that may be used by all occupants of a
  development complex or, if publicly dedicated, by the general public;
- 10 B. "Active recreational open space" shall mean space that is intended to create opportunities
- 11 for recreational activity. Active recreational open space may be occupied by recreational
- 12 facilities such as ball fields, playground equipment, trails (pedestrian, bicycle, equestrian or
- 13 multi-modal), swimming pools, and game courts or sculptures, fountains, pools, benches or other
- 14 outdoor furnishings;
- 15 C. "Passive open space" shall mean all common open space not meeting the definition of
- active recreational open space, including, but not limited to, critical areas and their associated
   buffers;
- 18 D. "Permanent open space" means an area that is permanently reserved as open space and
- 19 remains in native vegetation unless approved for forestry, passive recreational or access uses; 20 and
- E. "Recreational open space" means an area that shall be improved and maintained for its
- 22 intended use. Exterior as well as interior areas can constitute recreational open space. Examples
- 23 of usable recreational space include swimming pools, community buildings, interior gyms, picnic
- 24 areas, tennis courts, community gardens, improved playgrounds, paths and passive seating areas.

### 25 F.17.110.540 Ordinary high water mark.

- 26 "Ordinary high water mark" means that mark that will be found by examining the bed and banks
- and ascertaining where the presence and action of waters are so common and usual, and so longcontinued in all ordinary years, as to mark upon the soil a character distinct from that of the
- continued in all ordinary years, as to mark upon the soil a character distinct from that of the
  abutting upland, in respect to vegetation as that condition exists on June 1, 1971, as it may
- 30 naturally change thereafter, or as it may change thereafter in accordance with permits issued by a
- 31 local government or the department; provided, that in any area where the ordinary high water
- mark cannot be found, the ordinary high water mark adjoining salt water shall be the line of
- mean higher high and the ordinary high water mark adjoining fresh water shall be the line of
- 34 mean high water.

### 35 F.17.110.545 Owner.

- 36 "Owner" means the owner of record of real property or person purchasing a piece of property
- 37 under contract. For the purposes of this title, in terms of violations and binding agreements
- 38 between the county and the owner, "owner" shall also mean a leaseholder, tenant, or other person
- in possession or control of the premises or property at the time of agreement, violations of
- 40 agreement, or the provisions of this title. For the purpose of processing an application for a land
- 41 use approval or permit under this title, where such application or permit must be filed by an

- 1 owner, the term "owner" also includes a governmental entity contemplating acquisition of a
- 2 parcel for a use which would require such permit or approval.

#### 3 F.17.110.547 (Repealed)\*

- 4 \* Former Section 17.110.547, "Parabolic antenna," was repealed by Ordinance 570 (2019).
- 5 Subsection 7(5) (App. E) (part) of Ordinance 534 (2016) was formerly codified in this section.

#### 6 **F.17.110.548 Parcel.**

7 "Parcel" means platted or unplatted portions of land carrying an assessor's tax account number.
8 Parcels may be, but are not necessarily, legal lots.

#### 9 F.17.110.550 Park.

- 10 "Park" means public or private areas of land, with or without buildings, intended for outdoor
- 11 active or passive recreational uses including, but not limited to, arboretums, horticultural gardens 12 and nature preserves.

#### 13 **F.17.110.555** Parking area, public.

- 14 "Parking area, public" or "public parking area" means an open area other than a street or other
- 15 public way, used for the parking of automobiles and available to the public whether for a fee,
- 16 free of charge, or as an accommodation for clients or customers.

#### 17 **F.17.110.560** Parking space.

- 18 "Parking space" means a permanently surfaced and marked area not less than nine feet wide and
- 19 twenty feet long, excluding paved area necessary for access, for the parking of a motor vehicle.

#### 20 F.17.110.565 Parking space, barrier free.

- 21 "Parking space, barrier free" or "barrier free parking space" means a parking space conforming
- with Chapter 51.30 WAC.

#### 23 F.17.110.567 Parking space, compact.

- 24 "Parking space, compact" or "compact parking space" means a permanently surfaced and
- 25 marked area not less than eight feet wide and eighteen feet long, excluding paved area necessary 26 for access, for the parking of a compact motor vehicle.

#### 27 F.17.110.568 Pedestrian-oriented facade.

- 28 "Pedestrian-oriented facade" means the ground floor frontage of a building design, which offers
- an interesting appearance to attract pedestrian interest in the locality and encourages pedestrian
- 30 access.

#### 31 F.17.110.569 Pedestrian-oriented space/plaza.

- 32 "Pedestrian-oriented space/plaza" means the area between a building and a public street or
- 33 pedestrian path that promotes visual and pedestrian access onto the site and that provides
- 34 amenities and landscaping to enhance the public's use of the space for passive activities, such as
- 35 resting, reading, picnicking, and window shopping. The area should be visible from the public
- 36 right-of-way and accessible to pedestrians, including those with handicaps.

#### 1 F.17.110.570 Pedestrian-friendly street.

- 2 "Pedestrian-friendly street" means any street designed for safe use by both pedestrians and
- 3 vehicles. A pedestrian-friendly street includes sidewalks or walkways, landscaping, lighting, and
- 4 other street amenities benefiting pedestrians.

# 5 F.17.110.571 Pedestrian walkways.

- 6 "Pedestrian walkways" means formal standardized public walkways and informal paths worked
- 7 into a site's landscape design that provide a means for pedestrians to travel through the
- 8 community along street sidewalks or other public routes.

# 9 F.17.110.572 Performance based development (PBD).

- 10 "Performance based development" (or "PBD") means a property development characterized by
- 11 comprehensive planning of the total project, though it may contain a variety of individual lots
- 12 and/or uses. Typically, such a project may include clustering of structures and preservation of
- 13 open space with a number of flexible and customized design features specific to the natural
- 14 features of the property and the uses sought to be implemented. Specific lot area, dimension and
- 15 setback requirements may be reduced or deleted in order to allow flexibility and innovation in
- 16 building design or placement, to facilitate allowed densities and to increase open space, critical
- 17 areas protection and similar components of the project.

# 18 F.17.110.575 Perimeter setback.

- 19 "Perimeter setback" means in a performance based development (PBD), the horizontal distance
- 20 between a building line and the exterior boundary of the PBD.

# 21 F.17.110.576 Permeable pavement.

- 22 "Permeable pavement" means pervious concrete, porous asphalt, permeable pavers or other
- 23 forms of pervious or porous paving material intended to allow passage of water through the
- 24 pavement section. It is a hard surface, as defined herein, and often includes an aggregate base
- 25 that provides structural support and acts as a storm water reservoir.

# 26 **F.17.110.577** Permitted use.

- 27 "Permitted use" means a land use allowed outright in a certain zone without a public hearing or
- 28 conditional use permit; provided, such use is developed in accordance with the requirements of
- 29 the zone and general conditions of this title, and all applicable provisions elsewhere in the county
- 30 code.

# 31 **F.17.110.580** Person.

- 32 "Person" means an individual, partnership, corporation, association, organization, cooperative,
- tribe, public or municipal corporation, or agency of the state or local governmental unit howeverdesignated.

# 35 F.17.110.585 Pet.

- 36 "Pet" means any animal less than one hundred fifty pounds in weight, other than exotic animals,
- 37 kept for companionship, recreation or other nonagricultural purposes.

# 38 F.17.110.590 Pet, nontraditional.

- 39 "Pet, nontraditional" or "nontraditional pet" means any pet other than a dog, cat, fish or
- 40 nonraptor bird.

#### 1 **F.17.110.591** Pharmacies.

- 2 "Pharmacies" shall mean businesses primarily engaged in the sale of prescription and over-the-
- 3 counter drugs, vitamins, first-aid supplies, and other health-related products. Pharmacies that
- 4 also sell a wide variety of other types of merchandise, such as beauty products, camera
- 5 equipment, small consumer electronics, gift wares, housewares, and/or cleaning supplies are
- 6 considered "general merchandise stores."

#### 7 **F.17.110.595** Pier.

8 "Pier" means a fixed structure built over tidelands or shorelands used as a landing for marine or 9 recreational purposes.

#### 10 F.17.110.600 Places of worship.

11 "Places of worship" means a permanently located building primarily used for religious worship.

#### 12 F.17.110.610 Planning commission.

13 "Planning commission" means the Kitsap County planning commission.

#### 14 **F.17.110.615** Porch.

"Porch" means a covered attached structure providing a single entrance to a building, which maybe either open or enclosed up to one third.

#### 17 **F.17.110.620** Portable sign.

- 18 "Portable sign" means a sign which has no permanent attachment to a building or the ground
- 19 which include, but is not limited to, A-frame, pole attachment, banners and reader board signs.

#### 20 F.17.110.625 Premises.

21 "Premises" means a tract or parcel of land with or without habitable buildings.

#### 22 F.17.110.630 Private airport or heliport.

- 23 "Private airport or heliport" means any runway, landing area or other facility designed and used
- by individual property owners for private aircraft for the purposes of landing and taking off,
- 25 including associated facilities, such as hangars and taxiways.

#### 26 **F.17.110.635** Prohibited use.

- 27 "Prohibited use" means any use which is not expressly allowed and does not meet the criteria 28 under Section 17 100 040
- 28 under Section 17.100.040.

#### 29 F.17.110.637 Project permit or project permit application.

- 30 "Project permit" or "project permit application" means any land use or environmental permit or
- 31 license required from Kitsap County for a project action, including, but not limited to, building
- 32 permits, subdivisions, binding site plans, performance based developments, conditional uses,
- 33 shoreline substantial development permits, permits or approvals required by critical area
- 34 ordinances, and site-specific rezones authorized by the Kitsap County Comprehensive Plan
- 35 (Plan) or a subarea plan, but excluding the adoption or amendment of the Plan, a subarea plan, or
- 36 development regulations.

#### 37 F.17.110.640 Public facilities.

- 38 "Public facilities" means streets, roads, highways, sidewalks, street and road lighting systems,
- 39 traffic signals, domestic water systems, storm and sanitary sewer systems, waste handling

- 1 facilities designated as public facilities in the comprehensive solid waste management plan,
- 2 parks and recreational facilities, schools, public works storage facilities and road sheds, and
- 3 utilities such as power, phone and cable television.

# 4 F.17.110.641 Public sewer system.

- 5 "Public sewer system" means a sewerage system which is:
- 6 A. Owned, operated and maintained by a city, town, county, or other municipal corporation
- 7 such as a water, sewer, or water-sewer district; public utility district; port district; or federal,
- 8 state, local agency or department thereof, or a person regulated by the utilities and transportation
- 9 commission; and
- 10 B. Consisting of a collection system and necessary trunks, pumping facilities and a means of
- final treatment and disposal of sewage located on public property, dedicated easements, or within rights-of-way; and
- C. Approved by or under permit from the Department of Ecology, the Department of Health orthe local health officer; and
- 15 D. Located within a UGA or LAMIRD, or otherwise approved pursuant to RCW
- 16 36.70A.110(4).

# 17 **F.17.110.643** Race track, major.

- 18 "Race track, major" means a public or private facility developed for the purpose of operating
- 19 and/or competitive racing of automobiles, motorcycles or similar vehicles. The facility may
- 20 allow for up to six thousand spectators and may contain an oval, drag strip, road track and/or
- 21 other course. Accessory uses may include the sale of concessions and souvenirs, a recreational
- 22 vehicle camping park, community events and/or vehicle safety training.

# 23 **F.17.110.644** Race track, minor.

- 24 "Race track, minor" means a public or privately owned course designed for the operating and/or
- 25 racing of automobiles, motorcycles, all-terrain vehicles or similar vehicles along a defined route
- that may include straightaways, curves, jumps and/or other features.

# 27 F.17.110.645 Receiving areas and parcels.

- 28 "Receiving areas and parcels" means areas within an urban growth area that are designated on
- 29 the Kitsap County zoning map or by further action of the board of county commissioners, that
- 30 may be eligible for additional residential development through the transfer of development
- 31 rights.

# 32 F.17.110.646 Recreational amenity, active.

- 33 A "recreational amenity, active" means an area within a development intended for use by the
- 34 residents, employees or patrons of the development for leisure activities. Such facilities may
- 35 include, but are not limited to, multi-generational play and stretching equipment, a paved sports
- 36 court, children's play equipment, exercise fitness trail, community garden or gathering area with
- 37 water service or similar facility.

#### 1 **F.17.110.647** Recreational facility.

- 2 "Recreational facility" means a place designed and equipped for the conduct of sports and
- 3 leisure-time activities. Examples include athletic fields, batting cages, amusement parks, picnic
- 4 areas, campgrounds, swimming pools, driving ranges, skating rinks and similar uses. Public
- 5 recreational facilities are those owned by a government entity.

## 6 F.17.110.650 Recreational vehicle.

- 7 "Recreational vehicle" means a vehicle such as a motor home, travel trailer, truck and/or camper
- 8 combination or camp trailer which is designed for temporary human habitation for recreational
- 9 or emergency purposes and which may be moved on public highways without any special permit
- 10 for long, wide or heavy loads.

# 11 F.17.110.655 Recreational vehicle camping park.

- 12 "Recreational vehicle camping park" means a tract of land under single ownership or unified
- 13 control developed with individual sites for rent and containing roads and utilities to
- 14 accommodate recreational vehicles or tent campers for vacation or other similar transient, short-
- 15 stay purposes.

# 16 F.17.110.656 Related equipment.

- 17 "Related equipment" means any piece of equipment related to, incidental to, or necessary for the
- 18 operation of a nontower wireless communication facility (facility) or tower-based facility. By
- 19 way of illustration, not limitation, related equipment includes generators.

# 20 F.17.110.660 Residential care facility.

- 21 "Residential care facility" means a facility that provides daily care, adult day health and/or
- 22 primary residences for functionally disabled person(s) who are in need of personal care, room
- and board, and medical care. Such a facility serves at least five, but not more than twenty-fivepeople.

# 25 F.17.110.662 Restaurant.

- 26 "Restaurant" means an establishment where food and/or beverages are served to customers for
- compensation.

# 28 F.17.110.663 Restaurant, high-turnover.

- 29 "High-turnover restaurant" means retail establishments providing food and/or beverages for sale,
- 30 and which are distinguished by one or more of the following:
- 31 A. Use of disposable food containers and utensils;
- 32 B. Self-service is available;
- 33 C. The principal business is take-out foods and beverages;
- 34 D. Drive-in service is available.

# 35 **F.17.110.665 Rezone.**

- 36 "Rezone" means a change in the zoning classification on the Kitsap County zoning map that
- 37 affects one parcel or a small group of contiguous parcels, a section, or sections of Kitsap County
- 38 consistent with Chapter 17.450.

#### 1 **F.17.110.666 Rural character.**

- 2 "Rural character" means the patterns of land use and development that are consistent with the3 following:
- 4 A. Open space, the natural landscape, and vegetation predominate over the built environment;
- 5 B. Traditional rural lifestyles, rural-based economies, and opportunities to both live and work 6 in rural areas;
- 7 C. Visual landscapes that are traditionally found in rural areas and communities;
- 8 D. Compatible with the use of the land by wildlife and for fish and wildlife habitat;
- 9 E. Reduces the inappropriate conversion of undeveloped land into low-density development;
- 10 F. Protects natural surface water flows and ground water and surface water recharge and
- 11 discharge areas; and
- 12 G. Meets the requirements of RCW 36.70A.030(15).

#### 13 **F.17.110.667 Rural cluster.**

- 14 "Rural cluster" means site development that avoids sensitive areas while preserving forested
- 15 land, steep slopes, wetlands, prairies and other ecologically or visually valuable landscape
- 16 features while still obtaining residential density. Typically a percentage of a site area is preserved
- 17 in its existing natural or farmed state, with individual house lots occupying the remaining
- 18 acreage.

# 19 F.17.110.668 Rural wooded incentive program development.

- 20 "Rural wooded incentive program development" means a development within the area
- 21 designated "rural wooded" on the Kitsap County Comprehensive Plan land use map that has
- 22 utilized the clustering provisions of this title and for which final approval has been granted by the
- 23 board of county commissioners.

# 24 **F.17.110.669** Sending areas and parcels.

- 25 "Sending areas and parcels" means undeveloped or partially developed lot(s) or parcel(s) located
- 26 within a sending area, designated on the Kitsap County zoning map or by further action of the
- 27 board of county commissioners, that are appropriate to transfer development rights.

# 28 F.17.110.671 Setback.

- 29 "Setback" means the horizontal distance from a property line to the nearest vertical wall or other
- 30 element of a building or structure.

# 31 F.17.110.673 Shipping container.

- 32 "Shipping container" means any repository greater than twenty-five feet in length traditionally
- 33 commonly used for the interstate or international transport of goods.

# 34 F.17.110.675 Sign.

- 35 "Sign" means a collection of letters, numbers or symbols which calls attention to a business,
- 36 product, activity, person or service. Balloons or balloon type devices in excess of five cubic feet,

- 1 or flown more than twenty feet in elevation measured from grade, or taller than twenty feet in
- 2 height measured from mean grade are considered signs for the purposes of this title.

# 3 **F.17.110.680** Sign permit.

- 4 "Sign permit" means a permit which authorizes the placement or alteration of a sign on a
- 5 particular parcel of property or building.

# 6 F.17.110.683 Site.

7 "Site" means the spatial location of an actual or planned development. A site may contain8 multiple lots or parcels, excluding public right-of-way.

# 9 **F.17.110.685** Site plan.

- 10 "Site plan" means a plan prepared to scale, showing accurately and with complete dimensions,
- 11 all proposed and existing buildings, landscaping, open space, structures and features on abutting
- 12 properties, and parking proposed for a specific parcel of land; including the specific requirements
- 13 listed in the preapplication meeting summary and/or application.

# 14 F.17.110.686 Site-specific amendment.

- 15 "Site-specific amendment" means an amendment to the Comprehensive Plan and/or zoning map
- 16 that affects one or a small group of contiguous parcels. A site-specific amendment most
- 17 frequently affects only the land use designation and/or zoning classification and not the text of
- 18 the Comprehensive Plan or a development regulation.

# 19 **F.17.110.687** Stealth technology.

- 20 "Stealth technology" means the camouflaging methods applied to wireless communication
- 21 facilities (facilities) to render them more visually appealing and to blend the proposed facility
- 22 into the existing structure or visual backdrop in such a manner to render it minimally visible to
- 23 the casual observer. Such methods include, but are not limited to, architecturally screened roof-
- 24 mounted antennas, building-mounted antennas painted to match the existing structure and
- 25 facilities constructed to resemble trees, shrubs, light poles, flag poles, chimneys, church crosses,
- 26 clock towers, gas station signs, statues, or rocks as appropriate to the surrounding environment.

# 27 F.17.110.688 Storage, hazardous materials.

- 28 "Storage, hazardous materials" means the storage of materials produced on site or brought from
- another site that are flammable, explosive, or present hazards to the public health, safety, and
- 30 welfare, including all substances and materials defined as hazardous materials, hazardous
- 31 substances, or hazardous waste.

# 32 F.17.110.689 Storage, self-service.

- 33 "Storage, self-service" means a building or group of buildings consisting of individual, self-
- 34 contained units leased to individuals, organizations, or businesses for self-service storage of
- personal property. This definition excludes indoor storage, outdoor storage, vehicle and
   equipment storage, and hazardous materials storage.

# 37 **F.17.110.690** Storage, vehicles and equipment.

- 38 "Storage, vehicles and equipment" means an indoor or outdoor area for parking or holding of
- 39 motor vehicles and boats or wheeled equipment for more than seventy-two hours. This definition
- 40 excludes automotive sales and rentals, automotive service and repair shops, and auto wrecking
- 41 yards.

## 1 **F.17.110.691** Storage, indoor.

- 2 "Storage, indoor" means storage of goods and/or materials located within a building. The
- 3 definition excludes hazardous materials storage, self-service storage, outdoor storage, and
- 4 vehicle storage.

#### 5 **F.17.110.692** Storage, outdoor.

- 6 "Storage, outdoor" means outdoor storage of products, supplies, and equipment. This definition
- 7 excludes hazardous materials storage, self-service storage, indoor storage, and vehicle storage.

## 8 F.17.110.693 Storage container.

- 9 "Storage container" means any repository twenty-five feet or less in length commonly used for
- 10 the transit and short-term storage of residential belongings.

# 11 **F.17.110.695 Street.**

- 12 "Street" means all roads, streets, highways, roadways, freeways, easements, and public rights-of-
- 13 way used for or designed for vehicular access or use including private roads serving or intended
- 14 to serve five or more lots. Streets may also include provisions for public utilities, pedestrian
- 15 walkways, cut and fill slopes, vegetation, and storm drainage facilities.

#### 16 **F.17.110.697** Streetscape.

- 17 "Streetscape" means the visual and functional supporting elements of a roadway design that
- 18 provide aesthetic interest and comfort to the pedestrian. Street amenities serve to define the
- 19 public space of a sidewalk as well as the adjacent roadway corridor. Pedestrian amenities include
- 20 pedestrian-oriented plazas, furniture, lighting, and art.

# 21 F.17.110.700 Structural alteration.

- 22 "Structural alteration" means any change or a repair of the supporting members of a building or
- structure and may be subject to the provisions of Chapter 17.570.

# 24 **F.17.110.705** Structure.

25 "Structure" means that which is built or constructed.

# 26 **F.17.110.706 Subarea plan.**

- 27 "Subarea plan" means a detailed, local land use plan which is a subcomponent of the Kitsap
- 28 County Comprehensive Plan. A subarea plan contains specific policies, guidelines, and criteria
- 29 for a specific geographic area of Kitsap County.

# 30 F.17.110.707 (Repealed)\*

- \* Former Section 17.110.707, "Support structure," was repealed by Ordinance 570 (2019).
- 32 Subsection 7(5) (App. E) (part) of Ordinance 534 (2016) was formerly codified in this section.

# 33 F.17.110.708 Substantially change.

- 34 "Substantially change" or "substantial change" means a modification to an existing wireless
- communications facility (facility) that changes the physical dimensions of the tower or basestation in any of the following ways:
- 37 A. Height.
- For tower-based facilities outside the public right-of-way (ROW), the modification
   increases the height of the tower by more than ten percent, or by the height of one additional

- antenna array with separation from the nearest existing antenna, not to exceed twenty feet,
   whichever is greater.
- 3 2. For tower-based facilities within the ROW and any base station, the modification
  4 increases the height of the facility by more than ten percent or ten feet, whichever is greater.

5 3. Changes in height shall be measured from the original support structure in cases where 6 deployments are or will be separated horizontally, such as on rooftops. In all other 7 circumstances, changes in height shall be measured from the original height of the facility 8 plus any modification approved prior to the passage of the federal Spectrum Act (February 9 22, 2012).

10 B. Width.

For tower-based facilities outside the ROW, the modification adds an appurtenance to
 the body of the tower that protrudes from the edge of the tower by more than twenty feet, or
 more than the width of the tower structure at the level of the appurtenance, whichever is
 greater.

- 152. For tower-based facilities within the ROW and any base station, the appurtenanceprotrudes from the edge of the structure by more than six feet.
- 17 C. Equipment Cabinets.

For any facility or base station outside the ROW, the modification involves installation
 of more than the standard number of new equipment cabinets for the technology involved,
 not to exceed four cabinets.

- 2. For any facility or base station within the ROW, the modification involves installation of
  any new equipment cabinets on the ground if there are no preexisting ground cabinets
  associated with the structure, or involves the installation of ground cabinets that are more
  than ten percent larger in height or overall volume than any other ground cabinets associated
  with the structure.
- 26 D. Excavation.

For any facility or base station, the modification entails any excavation or deployment
 outside the current site. As used herein, for tower-based facilities outside the ROW, "site"
 shall mean the boundaries of the leased area including utility easements; for all other
 facilities, "site" shall mean that area adjacent to the structure and within which related
 equipment already exists.

- 32 E. Stealth Technology.
- 33 1. For any facility or base station, the modification would defeat any concealment element.
- 34 F. Prior Conditions of Approval.
- Except as set forth above, the modification does not comply with conditions of approval
   for the initial construction or any prior modification.

## 1 **F.17.110.710** Temporary sign.

- 2 "Temporary sign" means a sign or balloons intended for use which shall not be displayed for
- 3 more than fourteen consecutive days and twice in a calendar year, which shall include, but is not
- 4 limited to, portable signs, banners, A-boards and pennants.

## 5 F.17.110.715 Temporary structure.

- 6 "Temporary structure" means a structure which does not have or is not required by the Uniform
- 7 Building Code to have a permanent attachment to the ground. Temporary structures are subject
- 8 to building permits.

# 9 **F.17.110.720** Temporary use.

10 "Temporary use" means a use which may occur on a lot on a seasonal basis or for a prescribed 11 period of time which usually would not exceed one year's duration.

# 12 **F.17.110.721** Tower.

- 13 "Tower" means any structure built for the sole or primary purpose of supporting one or more
- 14 antennas and related equipment, including but not limited to self-supporting lattice towers, guy

15 towers and monopoles. This does not include small wireless facilities as defined in Section

16 17.110.770(A).

# 17 **F.17.110.724** Tower, guy-wired.

- 18 "Tower, guy-wired" means a tower supported by a tensioned cable designed to add stability to a
- 19 free-standing structure.

# 20 F.17.110.725 Tract.

- 21 "Tract" means land reserved for specified uses including, but not limited to, reserve development
- 22 tracts, recreation, open space, critical areas, storm water facilities, utilities and access tracts.
- 23 Tracts are not considered lots.

# 24 F.17.110.728 Urban level of sanitary sewer service.

- 25 "Urban level of sanitary sewer service" means those forms of wastewater service provision
- 26 within urban growth areas that serve urban levels of development, including, but not limited to,
- 27 connections to public sewer systems, membrane biofiltration reactor systems, large on-site septic
- systems (LOSS), community sewage disposal systems, and existing properly functioning on-site
- 29 septic systems.

# 30 F.17.110.730 Use.

"Use" means the nature of occupancy, type of activity or character and form of improvements towhich land is devoted.

# 33 F.17.110.738 Vacation rental.

- 34 "Vacation rental" means a dwelling unit used by any person or group of persons, other than the
- 35 owner, which is occupied through payment to the owner for a period of less than thirty calendar
- 36 days, counting portions of days as full days.

# 37 F.17.110.739 Vegetation-based low impact development best management practices.

- 38 "Vegetation-based low impact development best management practices" (LID BMPs) means
- 39 distributed storm water management practices, integrated into a project design, that emphasize
- 40 pre-disturbance hydrologic processes of infiltration, filtration, storage, evaporation and

- 1 transpiration. Vegetation-based LID BMPs are a subset of LID BMPs and include, but are not
- 2 limited to, bioretention, rain gardens, and vegetated roofs.

# 3 F.17.110.740 Veterinary clinic.

4 "Veterinary clinic" means the same as "animal hospital."

# 5 F.17.110.745 Water-dependent use.

- 6 "Water-dependent use" means a use or portion of a use which requires direct contact with the
- 7 water and cannot exist at a nonwater location due to the intrinsic nature of its operations.
- 8 Examples of water-dependent uses may include ship cargo terminal loading areas, ferry and
- 9 passenger terminals, barge loading facilities, ship building and dry docking marinas, aquaculture
- 10 and float plane facilities.

# 11 **F.17.110.750** Water-enjoyment use.

- 12 "Water-enjoyment use" means a recreational use, or other use facilitating public access to the
- 13 shoreline as a primary characteristic of the use; or a use that provides for recreational use or
- 14 aesthetic enjoyment of the shoreline for a substantial number of people as a general character of
- 15 the use and which through the location, design, and operation assure the public's ability to enjoy
- 16 the physical and aesthetic qualities of the shoreline. In order to qualify as a water-enjoyment use,
- 17 the use must be open to the public and the shoreline space of the project must be devoted to
- 18 provisions that accommodate public shoreline enjoyment. Examples may include parks, piers,
- 19 museums, restaurants, education/scientific reserves, resorts and mixed use projects.

# 20 F.17.110.755 Water-oriented use.

- 21 "Water-oriented use" means any combination of water-dependent, water-related and/or water-
- enjoyment uses and serves as an all encompassing definition for priority uses under the ShorelineManagement Act (SMA).

# 24 **F.17.110.760** Water-related use.

- 25 "Water-related use" means a use or a portion of a use which is not intrinsically dependent on a
- 26 waterfront location but whose operation cannot occur economically without a waterfront
- 27 location. Examples may include warehousing of goods transported by water, seafood processing
- 28 plants, hydroelectric generating plants, gravel storage when transported by barge, oil refineries
- 29 where transport is by tanker and log storage.

# 30 **F.17.110.763 Wildlife shelter.**

- 31 "Wildlife shelter" means a place where nondomesticated animals are given medical or surgical
- 32 treatment and are cared for during the time of such treatment and until they are ready for release
- 33 back into the wild. A wildlife shelter generally includes a combination of structures and outdoor
- 34 enclosures.

# 35 **F.17.110.764 Wireless.**

- 36 "Wireless" means transmissions through the airwaves including, but not limited to, infrared line
- 37 of sight, cellular, broadband personal communication service, microwave, satellite, or radio
- 38 signals.

#### 1 **F.17.110.765** (Repealed)\*

2 \* Former Section 17.110.765, "Wireless communication antenna array," was repealed by

3 Ordinance 570 (2019). Subsection 7(5) (App. E) (part) of Ordinance 534 (2016) was formerly

4 codified in this section.

#### 5 **F.17.110.770** Wireless communication facility.

6 "Wireless communication facility" means the antennas, nodes, control boxes, towers, poles,

7 conduits, ducts, pedestals, electronics and other related equipment used for the purpose of

8 transmitting, receiving, distributing, providing, or accommodating wireless communications

- 9 services.
- 10 A. A "small wireless facility" means a facility that meets each of the following conditions:
- 11 1. The facility:
- a. Is mounted on a structure fifty feet or less in height, with the height including anyantennas; or
- b. Is mounted on a structure no more than ten percent taller than other adjacentstructures; or
- c. Does not extend an existing structure on which it is to be located to a height of more
  than fifty feet or by more than ten percent, whichever is greater;
- 18 2. Each antenna associated with the facility, excluding associated antenna equipment, is no
   19 more than three cubic feet in volume; and
- All other wireless equipment associated with the structure, including the wireless
   equipment associated with the antenna and any pre-existing associated equipment on the
   structure, is no more than twenty-eight cubic feet in volume; and
- 4. The facility is not required to be registered with the FCC under 47 CFR Part 17; and
- 5. The facility does not result in human exposure to radio frequency radiation in excess of
  the applicable FCC safety standards in 47 CFR 1.1307(b).

B. A "nontower wireless facility" means a facility that is not a small wireless facility and does
not involve, as part of the initial installation or construction, a wireless support structure. The
term includes antennas, data collection units, and related equipment, but shall not include any
wireless support structure. Except as allowed for small wireless facilities, the need to construct a
wireless support structure will transform the nontower facility into a tower-based facility.

C. A "tower-based wireless facility" means a facility installed or constructed with a tower as defined in Section 17.110.721. Unless a DAS hub facility meets the definition of a small wireless

33 facility, the DAS hub shall be considered a tower-based facility.

# 34 F.17.110.775 Wireless communication support structure.

35 "Wireless communication support structure" means a freestanding structure, such as a tower-

- 36 based wireless communication facility, or any other support structure that could (or does) support
- 37 the placement or installation of a facility.

#### 1 **F.17.110.780** (Repealed)

- 2 \* Former Section 17.110.780, "Whip antenna," was repealed by Ordinance 570 (2019).
- 3 Subsection 7(5) (App. E) (part) of Ordinance 534 (2016) was formerly codified in this section.

#### 4 F.17.110.783 Wrecking yard.

- 5 "Wrecking yard" means a place where damaged, inoperable or obsolete machinery such as cars,
- 6 trucks and trailers, or parts thereof, are stored, bought, sold, accumulated, exchanged,
- 7 disassembled or handled.

#### 8 **F.17.110.785 Yard.**

- 9 "Yard" means any area on the same lot with a building or a structure, which area is unoccupied
- 10 and unobstructed by any structure from the ground upward to the sky.

#### 11 **F.17.110.790** Yard, front.

"Yard, front" or "front yard" means an area extending the full width of the lot between a buildingand the front (or roadway) lot line, except as specified elsewhere in this title.

#### 14 **F.17.110.795** Yard, rear.

- 15 "Yard, rear" or "rear yard" means an open space area extending the full width of the lot between
- 16 a building and the rear lot line, unoccupied and unobstructed from the ground upward, except as
- 17 specified elsewhere in this title.

#### 18 **F.17.110.800** Yard, side.

- 19 "Yard, side" or "side yard" means an area extending from the front yard to the rear yard between
- 20 a building and the nearest side lot line, unoccupied and unobstructed from the ground upward,
- 21 except as specified elsewhere in this title.

#### 22 **F.17.110.805 Zone.**

- 23 "Zone" means a section or sections of Kitsap County within which the standards governing the24 use of land, buildings, and premises are uniform, which is provided for in Chapter 17.120.
- 25

# Chapter F.17.410

# 26

# ALLOWED USES

- 27 Sections:
- 28 F.17.410.010 Categories of uses established.
- 29 F.17.410.020 Establishment of zoning use tables.
- 30 F.17.410.030 Interpretation of tables.
- 31 F.17.410.040 Zoning use tables.
- 32 F.17.410.042 Rural, resource, and urban residential zones use table.
- 33 F.17.410.044 Commercial, industrial, parks, and public facility zones use table.
- 34 F.17.410.046 Limited areas of more intensive rural development (LAMIRD) zones use table.
- 35 F.17.410.050 Footnotes for zoning use tables.
- 36 F.17.410.060 Provisions applying to special uses.

#### 1 F.17.410.010 Categories of uses established.

- 2 This chapter establishes permitted, conditional, and prohibited uses, by zone, for all properties
- 3 within Kitsap County. All uses in a given zone are one of four types:
- A. Permitted Use. Land uses allowed outright within a zone and subject to provisions within5 Kitsap County Code.
- 6 B. Administrative Conditional Use. Land uses which may be permitted within a zoning
- designation following review by the director to establish conditions mitigating impacts of the useand to ensure compatibility with other uses in the designation.
- 9 C. Hearing Examiner Conditional Use. Land uses with special characteristics that may not
- 10 generally be appropriate within a zoning designation, but may be permitted subject to review by
- 11 the hearing examiner to establish conditions to protect public health, safety and welfare.
- 12 D. Prohibited Use. Land uses specifically enumerated as prohibited within a zone.

#### 13 F.17.410.020 Establishment of zoning use tables.

- 14 The tables in Sections F.17.410.042 through F.17.410.046 establish allowed uses in the various
- 15 zoning designations and whether the use is allowed as "Permitted," "Administrative Conditional
- 16 Use," or "Hearing Examiner Conditional Use." Uses with approval processes that will be
- 17 determined at a future date are identified as "Reserved." The zone is located at the top of the
- 18 table and the specific use is located on the far left of the vertical column of these tables.

# 19 **F.17.410.030** Interpretation of tables.

- 20 A. Legend. The following letters have the following meanings when they appear in the box at
- 21 the intersection of the column and the row:

Р	Permitted Use
ACUP	Administrative Conditional Use Permit
С	Hearing Examiner Conditional Use Permit
PBD	Performance Based Development
	Prohibited Use
R	Reserved

22

- 23 B. Additional Use-Related Conditions. The small numbers (subscript) in a cell indicate
- 24 additional requirements or detailed information for uses in specific zones. Those additional
- requirements can be found in the table footnotes in Section F.17.410.050. All applicable
- 26 requirements shall govern a use whether specifically identified in this chapter or not.

C. Unclassified Uses. Except as provided in Section F.17.100.040, Allowed uses, if a use is not
 listed in the use column, the use is prohibited in that designation.

#### 1 **F.17.410.040** Zoning use tables.

- 2 There are three separate tables addressing the following general land use categories and zones:
- 3 A. Section F.17.410.042, Rural, Resource, and Urban Residential Zones Use Table.
- 4 1. Rural residential (RR).
- 5 3. Rural wooded (RW).
- 6 C. Section F.17.410.046, Limited Areas of More Intensive Rural Development (LAMIRD)
  7 Zones Use Table.
- 8 7. Port Gamble rural historic town commercial (RHTC).
- 9 8. Port Gamble rural historic town residential (RHTR).
- 10 9. Port Gamble rural historic town waterfront (RHTW).
- 11

Comprehensive Plan Land Use Designation		Rural Residential	Rural Wooded	
	Zoning Classification	RR	RW	
-	Categorical Use	(101)	(101)	
RES	SIDENTIAL USES			
100	Accessory dwelling units (1)	C	С	
102	Accessory living quarters (1)	Р	Р	
104	Accessory use or structure (1)(18)(51)	Р	Р	
106	Adult family home	ACUP P (41)	ACUP P (41)	
108	Bed and breakfast house or vacation rental	ACUP C (34)	ACUP C (34)	
109	Boarding house (102)			
110	Caretaker's dwelling			
112	Convalescent home or congregate care facility (97)			
114	Cottage housing developments			
116	Dwelling, duplex	P (3)	P (3)	
118	Dwelling, existing	Р	Р	

	Comprehensive Plan Land Use Designation	Rural Residential	Rural Wooded	
	Zoning Classification	RR	RW	
	Categorical Use	(101)	(101)	
120	Dwelling, multifamily			
122	Dwelling, single-family attached	С		
124	Dwelling, single-family detached (includes manufactured homes)	P (43)	P (43)	
126	Guest house (1)	Р	Р	
128	Home business (1)(53)	ACUP	ACUP	
130	Hotel/motel (1)(52)			
132	Mobile homes	P (43)	Р	
134	Residential care facility			
CON	MMERCIAL/BUSINESS USES			
200	Accessory use or structure (1)(51)	Р	Р	
202	Adult entertainment (1)			
204	Ambulance service			
206	Auction house			
208	Auto parts and accessory stores			
210	Automobile rentals			
212	Automobile repair and car washes			
214	Automobile service station (6)			
216	Automobile, recreational vehicle or boat sales			
218	Nonmotorized recreation rentals (95)			
220	Boat/marine supply stores			
222	Brew pubs	C (103)(106)	C (103)(106)	
224	Clinic, medical			
226	Conference center	C (12)(104)	C (12)(104)	
228	Custom art and craft stores			
230	Day-care center (14)	С		
232	Day-care center, family (14)	P		

Γ	Comprehensive Plan Land Use Designation	Rural Residential	Rural Wooded
	Zoning Classification		RW
	Categorical Use	(101)	(101)
234	Drinking establishments		
236	Engineering and construction offices		
238	Espresso stands (58)		
240	Equipment rentals		
242	Farm and garden equipment and sales		
244	Financial, banking, mortgage and title institutions		
245	Fitness center		
246	General office and management services – less than 4,000 s.f.		
248	General office and management services – 4,000 to 9,999 s.f.		
250	General office and management services – 10,000 s.f. or greater		1
252	General retail merchandise stores – less than 4,000 s.f.		
254	General retail merchandise stores – 4,000 to 9,999 s.f.		
256	General retail merchandise stores – 10,000 to 15,000 s.f.		
258	General retail merchandise stores – 15,001 to 24,999 s.f.		
260	General retail merchandise stores – 25,000 s.f. or greater		
262	Kennels or pet day-cares (1)	C (12)	C (12)
264	Kennels, hobby	Р	Р
266	Laundromats and laundry services		
268	Lumber and bulky building material sales		
270	Mobile home sales		
272	Nursery, retail	С	
274	Nursery, wholesale	Р	Р
276	Off-street private parking facilities		
278	Personal services – skin care, massage, manicures, hairdresser/barber		
280	Pet shop – retail and grooming		
282	Research laboratory		
284	Restaurants	C (12)	C (12)

	Comprehensive Plan Land Use Designation	Rural Residential	Rural Wooded	
	Zoning Classification	RR	<b>RW</b> (101)	
	Categorical Use	(101)		
		(103)(106)	(103)(106)	
286	Restaurants, high-turnover			
288	Recreational vehicle rental			
290	Temporary offices and model homes (27)	ACUP		
292	Tourism facilities, including outfitter and guide facilities	C (12) (104)	C (12) (104)	
294	Tourism facilities, including seaplane and tour boat terminals			
296	Transportation terminals			
298	Veterinary clinics/animal hospitals/wildlife shelters	C (8) PBD (8)(12) (103)	 PBD (8)(12) (103)	
REC	REATIONAL/CULTURAL USES			
300	Accessory use or structure (1)(51)	Р	Р	
302	Amusement centers			
304	Carnival or circus			
306	Club, civic or social (12)	C (12)		
308	Golf courses	C (12)		
310	Marinas			
312	Movie/performance theaters, indoor			
314	Movie/performance theaters, outdoor			
316	Museum, galleries, aquarium, historic or cultural exhibits			
318	Parks and open space	Р	Р	
320	Race track, major			
322	Race track, minor		C (12)	
324	Recreational facilities, private	C (12)	С	
326	Recreational facilities, public	ACUP	С	
328	Recreational vehicle camping parks	C (12)(46) (104)	C (12)(46) (104)	

	Comprehensive Plan Land Use Designation	Rural Residential	Rural Wooded
	Zoning Classification	RR	RW
	Categorical Use	(101)	(101)
330	Zoo		
INS	TITUTIONAL USES	-	
400	Accessory use or structure (1)(51)	Р	Р
402	Government/public structures	ACUP	
404	Hospital		
406	Places of worship (12)	C (12)	
408	Private or public schools (20)	С	
410	Public facilities and electric power and natural gas utility facilities, substations, ferry terminals, and commuter park-and- ride lots (16)	С	С
IND	USTRIAL USES		1
500	Accessory use or structure (1)(51)	Р	Р
502	Air pilot training schools		
504	Assembly and packaging operations		
506	Boat yard		
508	Cemeteries, mortuaries, and crematoriums (10)	C	С
510	Cold storage facilities		
512	Contractor's storage yard (21)	C (12)	
514	Food production, brewery or distillery	 C (12) (104)	 C (12) (104)
516	Fuel distributors		
518	Helicopter pads (13)		
520	Manufacturing and fabrication, light	C (12) (104)(105)	 C (12) (104)(105)
522	Manufacturing and fabrication, medium		
524	Manufacturing and fabrication, heavy		
526	Manufacturing and fabrication, hazardous		

	Comprehensive Plan Land Use Designation	Rural Residential	Rural Wooded
	Zoning Classification	RR	RW
	Categorical Use	(101)	(101)
528	Recycling centers		
530	Rock crushing		С
532	Slaughterhouse or animal processing		
534	Storage, hazardous materials		
536	Storage, indoor		
538	Storage, outdoor		
540	Storage, self-service		
542	Storage, vehicle and equipment (1)	(18)	
544	Top soil production, stump grinding	C (22)	
546	Transshipment facilities, including docks, wharves, marine rails, cranes, and barge facilities		
548	Uses necessary for airport operation such as runways, hangars, fuel storage facilities, control towers, etc. (13)		
550	Warehousing and distribution		
552	Wrecking yards and junk yards (1)		
RES	OURCE LAND USES		
600	Accessory use or structure (1)(51)	Р	Р
602	Aggregate extractions sites	С	С
606	Aquaculture practices	C	С
608	Forestry	Р	Р
610	Shellfish/fish hatcheries and processing facilities		

1 2

F.17.410.046	Limited areas of more intensive rural development (LAMIRD) zones use
table.	

	Comprehensive Plan Land Use Designation		TYPE I LAMIRDS		
	Zoning Classification	Rural Historic LAMIRD			
	Categorical Use	RHTC (25) (101)	RHTR (25) (101)	RHTW (25) (101)	
RES	SIDENTIAL USES				
100	Accessory dwelling units (1)	С	C		
102	Accessory living quarters (1)	С	Р	P (108)	
104	Accessory use or structure (1)(18)(51)	Р	Р	P (108)	
106	Adult family home	ACUP P (41)	ACUP P (41)	ACUP P (41)	
108	Bed and breakfast house or vacation rental	ACUP C (34)	ACUP C (34)	ACUP C (34)	
109	Boarding house (102)	ACUP (98)	ACUP (98)		
110	Caretaker's dwelling	Р		P (108)	
112	Convalescent home or congregate care facility (97)	ACUP	ACUP		
114	Cottage housing developments		ACUP	ACUP	
116	Dwelling, duplex	Р	Р		
118	Dwelling, existing	Р	Р	Р	
120	Dwelling, multifamily	ACUP	ACUP		
122	Dwelling, single-family attached	Р	Р	P (108	
124	Dwelling, single-family detached (includes manufactured homes)	P (43)	P (43)	P (108)	
126	Guest house (1)	Р	Р	P (108	
128	Home business (1)(53)	Р	Р	Р	
130	Hotel/motel	ACUP		ACUF	
132	Mobile homes				

F.17.410.046	Limited areas of more intensive rural development (LAMIRD) zones use
table.	

Comprehensive Plan Land Use Designation	TYPE I LAMIRDS			
Zoning Classification	Rural Historic LAMIRD			
Categorical Use	RHTC (25) (101)	RHTR (25) (101)	RHTW (25) (101)	
134 Residential care facility				
COMMERCIAL/BUSINESS USES				
<b>200</b> Accessory use or structure (1)(51)	Р	Р	Р	
<b>202</b> Adult entertainment (1)				
<b>204</b> Ambulance service				
<b>206</b> Auction house				
<b>208</b> Auto parts and accessory stores	P (108)			
210 Automobile rentals				
<b>212</b> Automobile repair and car washes	ACUP			
Automobile service station (6)	ACUP			
<b>216</b> Automobile, recreational vehicle or boat sales				
<b>218</b> Nonmotorized recreation rental (95)	Р		Р	
<b>220</b> Boat/marine supply stores	P (108)		P (108)	
222 Brew pubs	ACUP		ACUP	
224 Clinic, medical	ACUP		ACUP	
226 Conference center	ACUP		ACUP	
<b>228</b> Custom art and craft stores	P (108)		P (108)	
<b>230</b> Day-care center (14)	ACUP	C		
<b>232</b> Day-care center, family (14)	ACUP	C		
234 Drinking establishments	С		C	
<b>236</b> Engineering and construction offices				
<b>238</b> Espresso stands (58)	P (108)		P (108)	
240 Equipment rentals				
<b>242</b> Farm and garden equipment and sales				
<b>244</b> Financial, banking, mortgage and title institutions	P (108)			
245 Fitness center	P (108)		ACUP	

F.17.410.046	Limited areas of more intensive rural development (LAMIRD) zones use
table.	

	Comprehensive Plan Land Use Designation	ТҮР	E I LAMI	RDS		
	Zoning Classification		Rural Historic LAMIRD			
	Categorical Use	RHTC (25) (101)	RHTR (25) (101)	RHTW (25) (101)		
246	General office and management services – less than 4,000 s.f.	P (108)		P (108)		
248	General office and management services – 4,000 to 9,999 s.f.	P (38) (103) (108)		P (38) (103) (108)		
250	General office and management services – 10,000 s.f. or greater					
252	General retail merchandise stores – less than 4,000 s.f.	P (108)		P (108)		
254	General retail merchandise stores – 4,000 to 9,999 s.f.	P (103) (108)				
256	General retail merchandise stores – 10,000 to 15,000 s.f.					
258	General retail merchandise stores – 15,001 to 24,999 s.f.					
260	General retail merchandise stores – 25,000 s.f. or greater					
262	Kennels or pet day-cares (1)					
264	Kennels, hobby		Р			
266	Laundromats and laundry services	P (108)				
268	Lumber and bulky building material sales					
270	Mobile home sales					
272	Nursery, retail	P (108)				
274	Nursery, wholesale	ACUP				
276	Off-street private parking facilities	ACUP		ACUP		
278	Personal services – skin care, massage, manicures, hairdresser/barber	P (108)		P (108)		
280	Pet shop – retail and grooming	P (108)				
282	Research laboratory	ACUP		ACUP		
284	Restaurants	P (108)		P (108)		
286	Restaurants, high-turnover	P (108)		ACUP (107)		

F.17.410.046	Limited areas of more intensive rural development (LAMIRD) zones use
table.	

	Comprehensive Plan Land Use Designation	ТҮР	E I LAMI	RDS		
	Zoning Classification		Rural Historic LAMIRD			
	Categorical Use	RHTC (25) (101)	RHTR (25) (101)	RHTW (25) (101)		
288	Recreational vehicle rental					
290	Temporary offices and model homes (27)	P (108)	P (108)	P (108)		
292	Tourism facilities, including outfitter and guide facilities	P (108)		ACUP		
294	Tourism facilities, including seaplane and tour boat terminals			C		
296	Transportation terminals			C		
298	Veterinary clinics/animal hospitals/wildlife shelters	ACUP	PBD (103)			
REC	CREATIONAL/CULTURAL USES					
300	Accessory use or structure (1)(51)	Р	Р	Р		
302	Amusement centers	P (11) (108)				
304	Carnival or circus	P (11) (108)				
306	Club, civic or social (12)	ACUP	C	ACUP		
308	Golf courses					
310	Marinas			PBD		
312	Movie/performance theaters, indoor	P (108)				
314	Movie/performance theaters, outdoor	ACUP				
316	Museum, galleries, aquarium, historic or cultural exhibits	P (108)	C	P (108)		
318	Parks and open space	Р	Р	Р		
320	Race track, major					
322	Race track, minor					
324	Recreational facilities, private	ACUP	C	ACUP		
326	Recreational facilities, public	ACUP	C	ACUP		
328	Recreational vehicle camping parks					
330	Zoo					

F.17.410.046	Limited areas of more intensive rural development (LAMIRD) zones use
table.	

	Comprehensive Plan Land Use Designation	ТҮР	E I LAMI	RDS
	Zoning Classification	Rural H	Historic LA	MIRD
	Categorical Use	RHTC (25) (101)	RHTR (25) (101)	RHTW (25) (101)
INS	TITUTIONAL USES			
400	Accessory use or structure (1)(51)	Р	Р	Р
402	Government/public structures	ACUP	ACUP	ACUP
404	Hospital			
406	Places of worship (12)	ACUP	ACUP	ACUP
408	Private or public schools (20)	ACUP	ACUP	ACUP
410	Public facilities and electric power and natural gas utility facilities, substations, ferry terminals, and commuter park-and-ride lots (16)	С	С	С
IND	USTRIAL USES			-
500	Accessory use or structure (1)(51)	Р	Р	Р
502	Air pilot training schools			
504	Assembly and packaging operations			
506	Boat yard			
508	Cemeteries, mortuaries, and crematoriums (10)			
510	Cold storage facilities			
512	Contractor's storage yard (21)			
514	Food production, brewery or distillery	ACUP		ACUP
516	Fuel distributors			
518	Helicopter pads (13)			
520	Manufacturing and fabrication, light	ACUP		ACUP
522	Manufacturing and fabrication, medium			
524	Manufacturing and fabrication, heavy			
526	Manufacturing and fabrication, hazardous			
528	Recycling centers			
530	Rock crushing			

F.17.410.046	Limited areas of more intensive rural development (LAMIRD) zones use
table.	

	Comprehensive Plan Land Use Designation	TYP	E I LAMI	RDS
	Zoning Classification	Rural Historic LAMIRD		MIRD
	Categorical Use	RHTC (25) (101)	RHTR (25) (101)	RHTW (25) (101)
532	Slaughterhouse or animal processing			
534	Storage, hazardous materials			
536	Storage, indoor			
538	Storage, outdoor			
540	Storage, self-service			
542	Storage, vehicle and equipment (1)			
544	Top soil production, stump grinding			
546	Transshipment facilities, including docks, wharves, marine rails, cranes, and barge facilities			С
548	Uses necessary for airport operation such as runways, hangars, fuel storage facilities, control towers, etc. (13)			
550	Warehousing and distribution			
552	Wrecking yards and junk yards (1)			
RES	OURCE LAND USES	-		
600	Accessory use or structure (1)(51)	Р	Р	Р
602	Aggregate extractions sites			
606	Aquaculture practices			С
608	Forestry	Р	Р	Р
610	Shellfish/fish hatcheries and processing facilities			C

1 2

# F.17.410.050 Footnotes for zoning use tables.

- 3 A. Where noted on the preceding use tables, the following additional restrictions apply:
- 4

1. Where applicable subject to Section F.17.410.060, Provisions applying to special uses.

5 3. When located within urban growth areas (except UR), duplexes shall require five 6 thousand square feet of minimum lot area. Duplexes located in the UR zone or outside of 7 urban growth areas shall require double the minimum lot area required for the zone.

8 6. Where permitted, automobile service stations shall comply with the following9 provisions:

- a. Sale of merchandise shall be conducted within a building, except for items used for
   the maintenance and servicing of automotive vehicles;
- b. No automotive repairs other than incidental minor repairs or battery or tire changing
  shall be allowed;
- 5 c. The station shall not directly abut a residential zone; and
- d. All lighting shall be of such illumination, direction, and color as not to create a nuisance on adjoining property or a traffic hazard.

8 8. A veterinary clinic, animal hospital or wildlife shelter shall not be located within fifty 9 feet of a lot line in the rural protection (RP) or rural residential (RR) zones except within the 10 boundary of a town master plan approved pursuant to Section 17.360C.030. In addition, the 11 applicant may be required to provide additional measures to prevent or mitigate offensive 12 noise, odor, light and other impacts.

13 10. A cemetery, crematorium, mausoleum, or columbarium shall have its principal access
14 on a county roadway with ingress and egress so designed as to minimize traffic congestion,
15 and shall provide required off-street parking spaces. No mortuary or crematorium in
16 conjunction with a cemetery is permitted within two hundred feet of a lot in a residential
17 zone.

- 18 11. A circus, carnival, animal display, or amusement ride may be allowed through a Type I
  administrative review in all industrial zones and any commercial zones, except neighborhood
  commercial (NC), Keyport village commercial (KVC), or Manchester village commercial
  (MVC) for a term not to exceed ninety days, with a written approval of the director. The
  director may condition such approval as appropriate to the site. The director's decision may
  be appealed to the hearing examiner.
- 24 12. All buildings and activities shall be set back a minimum of fifty feet in FRL, MRO, 25 RW, RP, RR, RCO, RI or parks zones and thirty-five feet in all other zones from a side or 26 rear lot line. All such uses shall access directly to a county right-of-way determined to be 27 adequate by the county engineer except when included within the boundary of a town master 28 plan approved pursuant to Section 17.360C.030 and be able to provide access without 29 causing traffic congestion on local residential streets. Any such use shall not be materially 30 detrimental to any adjacent (existing or future) residential development due to excessive 31 traffic generation, noise, light or other circumstances. The director may increase setback, 32 buffer and landscaping standards or impose other conditions to address potential impacts.

13. Heliports for the purpose of medical emergency facilities may be permitted in certain
zones subject to a conditional use permit. All private landing strips, runways, and heliports
shall be so designed and oriented that the incidences of aircraft passing directly over
dwellings during their landing or taking off patterns are minimized. They shall be located so
that traffic shall not constitute a nuisance to neighboring uses. The proponents shall show
that adequate controls or measures will be taken to prevent offensive noise, vibrations, dust,
or bright lights.

- 14. In those zones that prohibit residential uses, family day-care centers are only allowed
  in existing residential structures. Day-care centers shall have a minimum site size of ten
  thousand square feet and shall provide and thereafter maintain outdoor play areas with a
  minimum area of seventy-five square feet per child of total capacity. A sight-obscuring fence
  of at least four feet in height shall be provided, separating the play area from abutting lots.
  Adequate off-street parking and loading space shall be provided.
- 7 16. The erection, construction, alteration, or maintenance of overhead or underground utilities by a public utility, municipality, governmental agency, or other approved party shall 8 9 be permitted in any zone; provided, that any permanent above-ground structures not located 10 within a right-of-way or easement shall be subject to the review of the director. Utility transmission and distribution lines and poles may exceed the height limits otherwise 11 provided for in this title. Water towers which exceed thirty-five feet in height, solid waste 12 13 collection, transfer and/or handling sites in any zone shall be subject to a conditional use permit. These provisions do not apply to wireless communication facilities, which are 14 15 specifically addressed in Chapter 17.530.
- 16 18. One piece of heavy equipment may be stored in any single-family zone; provided, that
  it is either enclosed within a permitted structure, or screened to the satisfaction of the
  director.
- Site plans for public schools shall include an area identified and set aside for the future
   placement of a minimum of four portable classroom units. The area set aside may not be
   counted towards meeting required landscaping or parking requirements.
- 21. Outdoor contractors' storage yards accessory to a primary residence shall be limited to
  not more than ten heavy equipment vehicles or heavy construction equipment. The use shall
  be contained outside of required setbacks within a contained yard or storage building. The
  storage yard and/or building shall be screened from adjacent properties with a screening
  buffer a minimum of twenty-five feet in width and capable of providing functional screening
  of the use. Minimum lot size shall be one hundred thousand square feet.
- 28 22. Stump grinding, soil-combining and composting in rural protection and rural
   29 residential zones must meet the following requirements:
- a. The subject property(ies) must be one hundred thousand square feet or greater in
  size;
- b. The use must take direct access from a county-maintained right-of-way;
- c. A fifty-foot natural vegetation buffer must be maintained around the perimeter of
   the property(ies) to provide adequate screening of the use from neighboring properties;
- d. The subject property(ies) must be adjacent to an industrial zone or a complementary
   public facility such as a sewage treatment plant or solid waste facility;
- e. The proposed use must mitigate noise, odor, dust and light impacts from the project;and

1	f. The use must meet all other requirements of this title.
2	25. All uses must comply with the town development objectives of Section 17.360C.020.
3	27. Subject to the temporary permit provisions of Chapter 17.105.
4 5 6 7	34. Bed and breakfast houses or vacation rentals with one to four rooms require an administrative conditional use permit; bed and breakfast houses with five or more rooms require a hearing examiner conditional use permit. Bed and breakfast houses serving meals to patrons other than overnight guests require a hearing examiner conditional use permit.
8	38. Customer service oriented uses over five thousand square feet are prohibited.
9 10 11	41. Adult family homes serving one to six residents (excluding proprietors) are permitted uses. Adult family homes serving more than six applicable residents (excluding proprietors) require an administrative conditional use permit (ACUP).
12 13 14 15	43. Where a family member is in need of special, frequent and routine care and assistance by reason of advanced age or ill health, a manufactured home or mobile home may be placed upon the same lot as a single-family dwelling for occupancy by the individual requiring or providing such special care subject to the following limitations:
16	a. Not more than two individuals shall be the recipients of special care;
17 18 19	b. No rent, fee, payment or charge in lieu thereof may be made for use of the single- family dwelling or manufactured/mobile home as between the recipients or providers of special care;
20 21	c. The manufactured/mobile home must meet the setback requirements of the zone in which it is situated;
22 23 24 25	d. A permit must be obtained from the director authorizing such special care manufactured/mobile home. Such permit shall remain in effect for one year and may, upon application, be extended for one-year periods, provided there has been compliance with the requirements of this section;
26 27	e. The manufactured/mobile home must be removed when the need for special care ceases; and
28 29	f. Placement of the manufactured/mobile home is subject to applicable health district standards for water service and sewage disposal.
30 31 32 33 34	46. Allowed only as an accessory use to a park or recreational facility greater than twenty acres in size except when included within the boundaries of a town master plan approved pursuant to Section 17.360C.030. If included within a town master plan boundary, the use shall not include more than sixty spaces per five acres. All use of recreational vehicles must be transient in nature.

- 50. The Manchester Design Standards sets forth policies and regulations for properties
   within the Manchester village commercial (MVC) zone. All developments within the MVC
   zone must be consistent with the standards found in Chapter 17.700, Appendix C4.
- 51. Storage of shipping containers is prohibited unless allowed as part of a land use permit
  and/or approval. Placement of storage containers allowed only with an approved temporary
  permit subject to the provisions of Section 17.105.090(I).
- 52. Aggregate production and processing only. Allowed only if directly connected to an
  approved surface mining permit approved by the Washington State Department of Natural
  Resources (DNR).
- Source 10
   53. Commercial or industrial uses otherwise prohibited in the zone may be allowed as a
   component of a home business subject to the requirements of Section F17.410.060(B).
- 12 58. In addition to the other standards set forth in the Kitsap County Code, espresso stands13 are subject to the following conditions:
- 14a. Drive aisles/stacking lanes shall be designed to accommodate a minimum of three15vehicles per service window/door (i.e., eight and one-half feet in width and sixty feet in16length) with direct access to the service window. The drive aisles/stacking lanes shall be17designed to prevent any vehicles from interfering with public or private roadways,18pedestrian circulation, traffic circulation, parking areas or other required development19amenities.
- b. Subject to provisions set forth in Chapter 17.490, drive aisles and parking areas
  must also be paved in urban growth areas and include, at minimum, hard compacted
  surfaces in rural areas. Such surfaces must be addressed with required drainage facilities.
  A joint parking agreement shall be required if parking cannot be accommodated on site.
- c. All structures must be permanently secured to the ground.
- d. Restroom facilities must be available for employees. Portable or temporary restroom
  facilities shall not be used to meet this requirement.
- 27 95. Allowed on all port district owned property.
- 28 97. Cottage housing is an allowed use in conjunction with congregate care facilities and
  29 shall be reviewed under the congregate care facility permit review process.
- 30 98. Number of individual boarding rooms may not exceed the maximum density for the
  31 zone or six boarding rooms, whichever is greater.
- 32 101. Transitory accommodations allowed only pursuant to Chapter 17.505.
- 33 102. Boarding houses must have health district approval prior to occupancy.
- 34 103. Allowed only within the boundary of a town master plan approved pursuant to35 Section 17.360C.030.

- 1 104. Allowed only within the boundary of a town master plan approved pursuant to
   2 Section 17.360C.030 on parcels of five acres or larger with all uses set back one hundred feet
- 3 from all parcels not included within the boundary.
- 4 105. Allowed only within the boundary of a town master plan approved pursuant to
  5 Section 17.360C.030, and where uses are limited to the manufacture of agricultural products.
- 6 106. Allowed only within the boundary of a town master plan approved pursuant to
  7 Section 17.360C.030, and where such uses are secondary to a primary agricultural or
  8 recreational use of the property and shall not exceed fifty total seats and/or five thousand
  9 square feet of gross floor area.
- 10 107. Drive-in and drive-through service is prohibited.
- 108. Notification to the Port Gamble/S'Klallam and Suquamish Tribes is required by the
   applicant prior to determination of complete application. Written proof of notification is
   required.

# 14 **F.17.410.060** Provisions applying to special uses.

15 A. In addition to other standards and requirements imposed by this title, all uses included in 16 this section shall comply with the provisions stated herein. Should a conflict arise between the

- requirements of this section and other requirements of this title, the most restrictive shall apply.
- B. Uses with Additional Restrictions. Businesses associated with a mineral resource overlay
   (MRO) designation shall not be subject to these restrictions.
- 1. Home Business. Home businesses may be allowed for commercial or industrial uses
  within residential zones subject to the following conditions:
- a. Incidental home businesses, as defined below, shall be permitted in all residential
  zones and have no permit required.
  - i. Business uses shall be incidental and secondary to the dominant residential use;
- 25
  26
  27
  27
  28
  29
  29
  29
  20
  21
  21
  22
  23
  24
  25
  25
  26
  27
  27
  27
  27
  27
  27
  27
  27
  27
  27
  27
  27
  27
  27
  27
  27
  27
  27
  27
  27
  27
  27
  27
  27
  27
  27
  27
  27
  27
  27
  27
  27
  27
  27
  27
  27
  27
  27
  27
  27
  27
  27
  27
  27
  27
  27
  27
  27
  27
  27
  27
  27
  27
  27
  27
  27
  27
  27
  27
  27
  27
  27
  27
  27
  27
  27
  27
  27
  27
  27
  27
  27
  27
  27
  27
  27
  27
  27
  27
  27
  27
  27
  27
  27
  27
  27
  27
  27
  27
  27
  27
  27
  27
  27
  27
  27
  27
  27
  27
  27
  27
  27
  27
  27
  27
  27
  27
  27
  27
  27
  27
  27
  27
  27
  27
  27
  27
  27
  27
  27
  27
  27
  27
  27
  27
  27
  27
  27
  27
  27
  27
  27
  27
  27
  27
  27
  27
  27
  27
  27
  27
  27
  27
  27
  27
  27
  27
  27
  27
  27
  27
  27
  27
  <
- 28 iii. The business shall be conducted entirely within the residence;
- 29 iv. The residence shall be occupied by the owner of the business;
- v. The business shall not infringe upon the right of the neighboring residents to
  enjoy the peaceful occupancy of their homes;
- 32 vi. No clients or customers shall visit or meet for an appointment at the residence;
- vii. No employees or independent contractors are allowed to work in the residence
  other than family members who reside in the residential dwelling;

24

1 2	viii. No activities that create noise, increase risk of fire, or in any way threaten the safety and tranquility of neighboring residents are permitted;
3 4	ix. No more than two pick-ups and/or deliveries per day are allowed, not including normal U.S. mail;
5 6	x. The business shall not occupy more than twenty-five percent of the gross floor area of the residence; and
7 8	xi. No signs to advertise the business/occupation shall be allowed on the premises (except attached to mailbox not to exceed one square foot).
9 10 11	b. Minor home businesses, as defined below, shall be permitted in all residential zones subject to approval by the director. Said approval is not transferable to any individual, future property owner or location.
12	i. Business uses shall be incidental and secondary to the dominant residential use;
13 14 15	ii. The residential character of the building shall be maintained and the business shall be conducted in such a manner as not to give an outside appearance of a business;
16	iii. The residence shall be occupied by the owner of the business;
17 18	iv. The business shall occupy no more than thirty percent of the gross floor area of the residence;
19 20	v. The business shall not infringe upon the right of the neighboring residents to enjoy the peaceful occupancy of their homes;
21 22	vi. No more than two employees, including proprietors (or independent contractors), are allowed;
23 24	vii. Nonilluminated signs not exceeding four square feet are permitted, subject to a sign permit approved by the director;
25	viii. No outside storage shall be allowed; and
26 27	ix. In order to assure compatibility with the dominant residential purpose, the director may require:
28	(a) Patronage by appointment.
29	(b) Additional off-street parking.
30	(c) Other reasonable conditions.
31 32 33	c. Moderate home businesses, as defined below, shall be permitted in RW, RP, and RR zones subject to approval by the director. Said approval is not transferable to any individual, future property owner or location.

1	i. Business uses shall be incidental and secondary to the dominant residential use;
2 3 4	ii. The residential character of the building shall be maintained and the business shall be conducted in such a manner as to moderate any outside appearance of a business;
5	iii. The residence shall be occupied by the owner of the business;
6 7	iv. The business shall not infringe upon the right of the neighboring residents to enjoy the peaceful occupancy of their homes;
8	v. No more than five employees (or independent contractors) are allowed;
9 10	vi. Nonilluminated signs not exceeding four square feet are permitted, subject to a sign permit approved by the director; and
11 12	vii. In order to ensure compatibility with the dominant residential purpose, the director may require:
13	(a) Patronage by appointment.
14	(b) Additional off-street parking.
15	(c) Screening of outside storage.
16 17	(d) A conditional use permit (required for engine or vehicle repair or servicing).
18	(e) Other reasonable conditions.
19 20	2. Pets and Exotic Animals. Pets, nontraditional pets and exotic animals are subject to the following conditions:
21 22 23	a. Pets which are kept inside of a primary structure as household pets in aquariums, terrariums, cages or similar containers shall not be limited in number by this section. Other pets, excluding cats, which are kept indoors shall be limited to five;
24 25 26 27 28 29	b. Pets which are kept outside of the primary structure shall be limited to three per household on lots less than twenty thousand square feet in area, only one of which may be a nontraditional pet; five per household on lots of twenty thousand to thirty-five thousand square feet, only two of which may be nontraditional pets; with an additional two pets per acre of site area over thirty-five thousand square feet up to a limit of twenty; and
30 31 32 33	c. No feeding area or structure used to house, confine or feed pets shall be located closer than the minimum yard setbacks for the zone in which they are located. No feeding area or structure used to house, confine or feed nontraditional pets or exotic animals shall be located closer than fifty feet from any residence on adjacent property.

1 2 3	3. Accessory Dwelling Unit (ADU). In order to encourage the provision of affordable and independent housing for a variety of households, an accessory dwelling unit may be located in residential zones, subject to the following criteria:
4 5	a. An ADU shall be allowed as a permitted use in those areas contained within an urban growth boundary;
6 7	b. An ADU shall be subject to a conditional use permit in those areas outside an urban growth boundary;
8	c. Only one ADU shall be allowed per lot;
9	d. Owner of the property must reside in either the primary residence or the ADU;
10 11 12	e. The ADU shall not exceed fifty percent of the square footage of the habitable area of primary residence or nine hundred square feet, whichever is smaller. Dimensions are determined by exterior measurements;
13 14	f. The ADU shall be located within one hundred fifty feet of the primary residence or shall be the conversion of an existing detached structure (e.g., garage);
15	g. The ADU shall be designed to maintain the appearance of the primary residence;
16	h. All setback requirements for the zone in which the ADU is located shall apply;
17 18	i. The ADU shall meet the applicable health district standards for water and sewage disposal;
19	j. No mobile homes or recreational vehicles shall be allowed as an ADU;
20 21	k. An ADU shall use the same side-street entrance as the primary residence and shall provide additional off-street parking; and
22	l. An ADU is not permitted on the same lot where an accessory living quarters exists.
23	m. Existing, Unpermitted Accessory Dwelling Units.
24 25	i. Applicability. The provisions of this subsection shall only apply to property and property owners who can establish all of the following criteria:
26	(a) The parcel is within the unincorporated area of Kitsap County;
27 28 29	(b) An accessory dwelling unit (ADU), as defined in Section F.17.110.020, or similar dwelling previously defined as an accessory living quarters (ALQ) or an accessory rental unit (ARU) is located on the parcel;
30 31	(c) The accessory dwelling has not received any prior review and/or approval by Kitsap County;
32 33	(d) The property owner did not construct or cause to have the accessory dwelling constructed;

1 2	(e) The property owner did not own the property when the accessory dwelling was constructed;
3 4 5 6 7	(f) The property owner exercised due diligence when purchasing the property with the existing accessory dwelling to discover whether or not the accessory dwelling was approved when purchasing the property. Due diligence is presumed to have occurred if the property owner can document the following conditions:
8 9	(i) That county tax records or parcel records contain no inquiry or other notice that the ADU was unpermitted; and
10 11 12	(ii) That the current owner requested and obtained a title report with no exceptions, restrictions, enforcement actions, permitting or similar issues pertinent to the ADU; and
13 14 15	(iii) That the prior owner's property and improvement disclosures at the time of sale did not indicate any permitting, compliance or similar issues pertinent to the ADU; and
16 17	(iv) That any third party involved in the sale or inspection of the ADU did not disclose any permitting, compliance or other issues pertinent to the ADU;
18 19	(g) The parcel has a history of property tax assessment and a history of continuous tax payments on the principal and the accessory dwelling;
20 21 22 23 24	(h) Acceptable documentation for subsections (B)(3)(m)(i)(a) through (g) of this section may include but is not limited to current or previous county assessment records, real estate disclosure forms, listing agreements, records of sale, title reports and aerial photography establishing compliance with the required conditions.
25 26 27 28 29 30	ii. Application. Persons who meet the criteria of subsection $(B)(3)(m)(i)$ of this section desiring to gain approval of their accessory dwelling shall make application to the director of the department of community development on forms provided by the department, with fees to be paid at the time of application as provided in subsection $(B)(3)(m)(v)$ of this section. Such application shall be a Type II permit under Chapter 21.04.
31 32	iii. Approval. The director, or his designee, is authorized to approve submitted applications that satisfy all of the following:
33	(a) All the requirements of this section;
34 35	(b) All the applicable zoning, health, fire safety and building construction requirements:
36 37	(i) The applicable requirements shall be those in effect when the accessory dwelling was constructed. The burden of proof of when the accessory dwelling

1	was constructed shall be upon the applicant and may consist of dated aerial
2	photography, tax assessments, surveys or similar documents.
3 4	(ii) If the applicant cannot prove a date of construction, the applicable requirements shall be those currently in effect on the date of application.
5 6	(iii) If the applicant can only show a date range for construction, the applicable requirements shall be the latest requirements of the range;
7	(c) Proof of adequate potable water;
8 9 10	(d) Proof of adequate sewage disposal systems for both the principal and the accessory dwelling. Proof shall be shown by Kitsap County health district approval; and
11 12	(e) Verification by Kitsap County inspection staff that the accessory dwelling is habitable.
13 14	Applications approved subject to these provisions shall be considered legal nonconforming uses.
15	iv. Variances.
16 17 18 19 20 21 22	(a) When reviewing the application, the director is authorized to grant an administrative variance to the requirements of subsection (B)(3)(m)(iii)(b) of this section only when unusual circumstances relating to the property cause undue hardship in the application of subsection (B)(3)(m)(iii)(b) of this section. The granting of an administrative variance shall be in the public interest. An administrative variance shall be granted at the director's sole discretion only when the applicant has proven all of the following:
23 24	<ul><li>(i) There are practical difficulties in applying the regulations of subsection (B)(3)(m)(iii)(b) of this section;</li></ul>
25 26	(ii) The applicant did not create or participate in creating the practical difficulties;
27	(iii) A variance meets the intent and purpose of this section;
28 29	(iv) The variance will not be materially detrimental to the public welfare or injurious to property in the vicinity or zone in which the property is located; and
30	(v) The variance is the minimum necessary to grant relief to the applicant.
31 32 33	(b) The director is authorized to require mitigation in connection with the administrative variance to minimize the effect of the variance on surrounding properties.
34 35 36	(c) In reviewing a request for an administrative variance, the director shall notify and solicit comments from surrounding property owners of the application and the intended variance and mitigation. The director shall consider

1 2 3 4	such comments when determining whether or not to approve the variance. The director is further authorized to require mediation to resolve issues arising from the notification process and the costs of such mediation shall be paid by the applicant.
5 6 7	(d) Variance requests submitted as part of this subsection shall be considered as part of the original application and not subject to additional procedural or fee requirements.
8 9 10 11 12 13 14	v. Fees. Applicants shall pay a fee established by resolution at the time of application. Additionally, applicants shall pay notification costs, reinspection fees, additional review and other applicable fees in accordance with Chapter 21.10. Applicants may initiate a staff consultation in considering or preparing an application under these provisions. The staff consultation fee established in Chapter 21.10 shall not, however, be credited towards any subsequent application submitted under these provisions.
15 16 17 18	vi. Land Use Binder. Following approval of the accessory dwelling and any administrative variance, the applicant shall record a land use permit binder with the county auditor using forms provided by the Kitsap County department of community development.
19 20 21	vii. Expiration. Qualifying property owners shall have one year from the time that the noncompliant ADU is discovered to submit an application for approval of the ADU.
22 23 24	4. Accessory Living Quarters. In order to encourage the provision of affordable housing, accessory living quarters may be located in residential zones, subject to the following criteria:
25 26	a. Accessory living quarters shall be located within an owner-occupied primary residence;
27 28	b. Accessory living quarters are limited in size to no greater than fifty percent of the habitable area of the primary residence;
29 30	c. The accessory living quarters are subject to applicable health district standards for water and sewage disposal;
31	d. Only one accessory living quarters shall be allowed per lot;
32 33	e. Accessory living quarters are to provide additional off-street parking with no additional street-side entrance; and
34	f. Accessory living quarters are not allowed where an accessory dwelling unit exists.
35 36 37	g. Existing Unpermitted Accessory Living Quarters. Existing unpermitted accessory living quarters may be approved under the provisions of subsection (B)(3)(m) of this section.

1	5.	5. Adult Entertainment.			
2		a. The following uses are designated as adult entertainment uses:			
3	i. Adult bookstore;				
4	ii. Adult mini-motion picture theater;				
5	iii. Adult motion picture theater;				
6		iv. Adult novelty store; and			
7	v. Cabaret.				
8 9		b. Restrictions on Adult Entertainment Uses. In addition to complying with the other sections of this title, adult entertainment uses shall not be permitted:			
10		i. Within one thousand feet of any other existing adult entertainment use; and/or			
11 12	ii. Within five hundred feet of any noncommercial zone, or any of the following residentially related uses:				
13 14		(a) Churches, monasteries, chapels, synagogues, convents, rectories, or church-operated camps;			
15 16		(b) Schools, up to and including the twelfth grade, and their adjunct play areas;			
17 18		(c) Public playgrounds, public swimming pools, public parks and public libraries;			
19		(d) Licensed day-care centers for more than twelve children;			
20		(e) Existing residential use within a commercial zone.			
21		iii. For the purposes of this section, spacing distances shall be measured as follows:			
22		(a) From all property lines of any adult entertainment use;			
23		(b) From the outward boundary line of all residential zoning districts;			
24		(c) From all property lines of any residentially related use.			
25		c. Signage for Adult Entertainment Uses.			
26 27 28 29 30	i. In addition to special provisions relating to signage in this title, it shall be unlawful for the owner or operator of any adult entertainment use establishment or any other person to erect, construct, or maintain any sign for the adult entertainment use establishment other than one primary sign and one secondary sign, as provided herein.				

1 2		ii. Primary signs shall have no more than two display surfaces. Each such display surface shall:	
3		(a) Be a flat plane, rectangular in shape;	
4		(b) Not exceed seventy-five square feet in area; and	
5		(c) Not exceed ten feet in height or ten feet in length.	
6 7		iii. Primary and secondary signs shall contain no photographs, silhouettes, drawings or pictorial representations of any manner, and may contain only:	
8		(a) The name of the regulated establishment; and/or	
9		(b) One or more of the following phrases:	
10		(i) "Adult bookstore,"	
11		(ii) "Adult movie theater,"	
12		(iii) "Adult cabaret,"	
13		(iv) "Adult novelties,"	
14		(v) "Adult entertainment."	
15 16		iv. Primary signs for adult movie theaters may contain the additional phrase, "Movie Titles Posted on Premises."	
17 18 19 20		(a) Each letter forming a word on a primary or secondary sign shall be of a solid color, and each such letter shall be the same print-type, size and color. The background behind such lettering on the display surface of a primary sign shall be of a uniform and solid color.	
21 22	(b) Secondary signs shall have only one display surface. Such display surface shall:		
23		(i) Be a flat plane, rectangular in shape;	
24		(ii) Not exceed twenty square feet in area;	
25		(iii) Not exceed five feet in height and four feet in width; and	
26		(iv) Be affixed or attached to any wall or door of the establishment.	
27	6. Storage of Junk Motor Vehicles.		
28 29 30	a. Storage of junk motor vehicles on any property outside of a legally constructed building (minimum of three sides and a roof) is prohibited, except where the storage of up to six junk motor vehicles meets one of the following two conditions:		

1 i. Any junk motor vehicle(s) stored outdoors must be completely screened by a 2 sight-obscuring fence or natural vegetation to the satisfaction of the director (a 3 covering such as a tarp over the vehicle(s) will not constitute an acceptable visual barrier). For the purposes of this section, "screened" means not visible from any 4 5 portion or elevation of any neighboring or adjacent public or private property. 6 easement or right-of-way; or 7 ii. Any junk motor vehicle(s) stored outdoors must be stored more than two hundred 8 fifty feet away from all property lines. 9 b. Environmental Mitigation Agreement. The owner of any such junk motor vehicle(s) must successfully enter into an environmental mitigation agreement with the department 10 11 of community development (the "department") regarding the property where such vehicle(s) will be located or stored. 12 13 i. An environmental mitigation agreement between a property owner and the department is required before the outdoor storage of up to six screened junk motor 14 15 vehicles will be approved. A property owner may enter into such agreement with the department for a one-time fee of \$10.00 per vehicle, the proceeds of which shall be 16 used to assist with clean-up costs associated with the administration of Chapter 9.56. 17 18 ii. In order to mitigate any potential environmental impact from the storage of these 19 junk motor vehicles, the property owner must agree to institute one of the following 20 two preventative measures: 21 (a) Each junk motor vehicle must be drained of all oil and other fluids 22 including, but not limited to, engine crankcase oil, transmission fluid, brake fluid and radiator coolant or antifreeze prior to placing the vehicle on site; or 23 24 (b) Drip pans or pads must be placed and maintained underneath the radiator, engine block, transmission and differentials of each junk motor vehicle to 25 26 collect residual fluids. 27 (c) Either preventative measure shall require that the owner of such vehicle(s) 28 clean up and properly dispose of any visible contamination resulting from the storage of junk motor vehicles. The agreement will require the property owner 29 30 to select one of the two preventative measures and to allow for an initial 31 inspection of the property by the department to assure that the preventative 32 measure has been implemented to the satisfaction of the department. By entering 33 into the agreement, the property owner further agrees to allow the department 34 entry onto the property on an annual basis for reinspection to assure compliance with the approved agreement. If a property is found to be in compliance with the 35 36 terms of the agreement for two consecutive inspections, the department may 37 waive the annual inspection requirement. A property owner found to be in 38 violation of the agreement may be issued a civil infraction pursuant to this 39 section and could later be deemed a nuisance in accordance with Chapter 9.56.

407. Model Homes. Notwithstanding any other provision of this code, model homes may be41constructed within a subdivision prior to final plat approval by the board. The purpose of the

1 2 3	model homes shall be to demonstrate a variety of housing designs together with associated on-site improvements, e.g., landscaping, improved driveway, patios. Model homes shall be subject to the following requirements:
4	a. The subdivision shall have received preliminary plat approval;
5	b. One model home may be occupied as a temporary real estate office;
6 7	c. A model home may not be occupied as a dwelling unit or sold until the approved final plat is recorded;
8 9	d. The number of model home permits that may be issued for any approved preliminary plat or division thereof shall not exceed six;
10 11 12 13 14 15	e. If the lots to be used for model home purposes are in a block of two or more contiguous lots, temporary uses may be incorporated onto one or more lots, including temporary offices, parking, parks and playgrounds, subject to the approval of the director, and subject to obtaining a temporary use permit, which shall authorize the temporary uses for a period of one year. The director may extend the temporary use permit for up to two additional periods of six months each;
16 17	f. Lots used for model homes must be clear of restrictions or easements that may be subject to line changes before recording;
18 19	g. Stormwater management facilities must be in place and/or approved for recording. Temporary erosion control must be completed prior to occupancy of a model home;
20 21 22	h. Roads must be constructed to final alignment and grade such that the building inspector can determine if connecting driveways meet county standards prior to occupancy of a model home;
23 24	i. Permanent or temporary fire flow for the final plat must be approved by the fire marshal, constructed and operational prior to occupancy of a model home; and
25	j. Final plat restoration bonds must be posted prior to occupancy of a model home.
26 27	8. Guest Houses. Guest houses may be located in those zones specified in Sections F.17.410.042 through F.17.410.046 subject to the following conditions:
28 29	a. Guest houses shall not exceed nine hundred square feet. Dimensions are determined by exterior measurements;
30 31	b. Guest houses shall not include any kitchen plumbing, appliances or provisions for cooking;
32	c. Guest houses shall not include more than one bathroom (may be full bathroom);
33	d. Guest houses shall not include more than two habitable rooms and a bathroom;
34	e. Guest houses shall not be rented separately from the primary residence;

1	f. Only one guest house is allowed per parcel;	
2 3	g. No guest house is allowed on a parcel with an existing accessory dwelling unit or accessory living quarters;	
4 5 6	h. Newly constructed guest houses must meet the required setbacks for a single-family dwelling consistent with their zone. Legally established, existing structures built before May 7, 1998, may be remodeled into guest houses at their existing setback;	
7	i. Guest houses must be within one hundred fifty feet of the primary residence;	
8	j. Guest houses must use the same street entrance as the primary structure;	
9 10	k. Guest houses must meet all applicable health district standards for water provision and sewage disposal; and	
11 12 13	1. The property owner must record a notice to title outlining these conditions. This notice must be approved by the department and may not be extinguished without the county's written permission.	
14 15	9. High-Risk Secured Facility. A high-risk secured facility shall comply with the following conditions:	
16 17	a. The county shall hold a neighborhood meeting prior to a public hearing for a proposed high-risk secured facility. The project applicant shall cover all meeting costs.	
18 19 20 21	b. The county shall mail community notification to the school district and all landowners within a half-mile radius of a proposed high-risk secured facility at least two weeks prior to the required neighborhood meeting. The project applicant shall cover all community notification costs.	
22 23 24	c. A high-risk secured facility shall not be located adjacent to, immediately across the street or parking lot from, or within the line of sight of a risk potential activity or facility in existence at the time a facility is established.	
25 26	i. "Within the line of sight" means that it is possible to reasonably visually distinguish and recognize individuals.	
27 28 29 30 31 32 33 34 35	ii. "Risk potential activities and facilities" means an activity or facility that provides a higher incidence of risk to the public from persons conditionally released from the special commitment center. Risk potential activities and facilities include: public and private schools, school bus stops, licensed day-care and licensed preschool facilities, domestic violence shelters, public parks, publicly dedicated trails, sports fields, playgrounds, recreational and community centers, churches, synagogues, temples, mosques, public libraries, public and private youth camps, and other specific uses identified during a neighborhood hearing. For the purpose of this section, "school bus stops" does not include bus stops established primarily for public transit.	
36 37	d. A high-risk secured facility shall not be located in a community protection zone as defined in RCW 9.94A.030(6).	

1 2	i. Distance shall be measured from all property lines of a high-risk secured facility from all property lines of the facilities and grounds of a public or private school.		
3 4	e. A high-risk secured facility shall meet the applicable health district standards for water and sewage disposal to account for staff and residents.		
5	f. Principal access to the site shall be from a county-maintained right-of-way.		
6 7	g. A high-risk secured facility shall be equipped with an automatic fire sprinkler system, installed in accordance with applicable building and fire codes.		
8 9 10	h. A high-risk secured facility shall be equipped with a mechanism that is interlocked with the fire protection system to automatically release any facility security locks and allow safe egress from the structure in the event of fire or other emergency.		
11 12 13	i. A high-risk secured facility shall be equipped with a backup power system and an automatic transfer switch sufficient to energize and maintain the function of safety, security, and surveillance systems in the event of a power outage.		
14 15	Chapter F.17.470 MULTIFAMILY DEVELOPMENT – DESIGN CRITERIA		
<ol> <li>16</li> <li>17</li> <li>18</li> <li>19</li> <li>20</li> <li>21</li> <li>22</li> <li>23</li> <li>24</li> <li>25</li> <li>26</li> <li>27</li> </ol>	Sections:F.17.470.010Purposes and intent.F.17.470.020Applicability – How to use the design criteria.F.17.470.030Multifamily site design – Orientation (UCR, UM and UH zones).F.17.470.040Fences and walls.F.17.470.050Recreation centers, mailboxes, site lighting, bus stops.F.17.470.060Grading and tree/vegetation retention.F.17.470.070Open space.F.17.470.080Landscape design.F.17.470.090Multifamily – Site design – Parking location and design.F.17.470.110Multifamily – Signs.		
28 29	<b>F.17.470.010 Purposes and intent.</b> The general purposes of these design criteria are as follows:		
30	A. To encourage better design and site planning.		
31 32	B. To ensure that new multifamily development is sensitive to the character of the surrounding neighborhoods.		
33	C. To enhance the built environment for pedestrians in higher-density areas.		
34 35 36	D. To provide for development of neighborhoods with attractive, well-connected streets, sidewalks, and trails that enable convenient, direct access to neighborhood centers, parks, and transit stops.		

- 1 E. To ensure adequate light, air, and readily accessible open space for multifamily
- 2 development in order to maintain public health, safety and welfare.
- 3 F. To ensure the compatibility of dissimilar adjoining land uses.
- 4 G. To maintain or improve the character, appearance, and livability of established
- 5 neighborhoods by protecting them from incompatible uses, excessive noise, illumination, loss of 6 privacy, and similar significant impacts.
- 7 H. To encourage creativity and flexibility in the design of multifamily developments in a
- 8 manner that maximizes unique site attributes and is compatible with the character and intensity
- 9 of adjoining land uses.

#### 10 **F.17.470.020** Applicability – How to use the design criteria.


- 11 A. Applicability. The "requirements sections" in the following design criteria apply to each
- 12 multifamily project requiring conditional use review under Chapter 17.540 or 17.550.
- 13 B. How to Use the Design Criteria. The "requirements sections" state the design criteria that
- 14 each project shall meet. These design criteria are intended to supplement the development
- 15 standards of the UCR, UM and UH zones. Where the provisions of this chapter conflict with the
- 16 provisions of Chapters 17.210 (UCR), 17.220 (UM), and 17.230 (UH), the provisions of the
- 27 zoning district shall apply. The "guidelines" which follow each requirement statement are
- 18 suggested ways to achieve the design intent. Each guideline is meant to indicate the preferred
- 19 conditions, but other equal or better design solutions will be considered acceptable by the
- director or hearing examiner, so long as these solutions meet the intent of these sections. They
- 21 are to be applied with an attitude of flexibility, recognizing that each development site and 22 project will have particular characteristics that may suggest that some guidelines be emphasized
- and others de-emphasized. However, while alternative solutions can be proposed, none of the
- criteria in the requirement statements can be disregarded.

### 25 F.17.470.030 Multifamily site design – Orientation (UCR, UM and UH zones).

- A. Requirement. Design multifamily projects to be oriented to public streets or common open spaces and to provide pedestrian and vehicular connections to existing neighborhoods.
- 28 B. Guidelines. Possible ways to achieve neighborhood connections include:
- Use a modified street grid system where most buildings in a project front on a street.
   Where no public streets exist, create a modified grid street system within the project.
- Locate parking areas behind or under building and access such parking from alley-type
   driveways. If driveway access from streets is necessary, minimum width driveway providing
   adequate firefighting access should be used.
- 34 3. Provide each building with direct pedestrian access from the main street fronting the35 building and from the back where the parking is located.
- 36 4. Another alternative may be to orient the buildings into U-shaped courtyards where the
- 37 front door/main entry into the building is from a front courtyard. Access to the courtyard
- from the rear parking area should be through a well-lighted breezeway or stairway. This

alternative will work where projects abut an arterial or major collector street where the
 quality of living could be enhanced with building facing into the courtyard. The buildings
 would still be located between the street and parking lot.

- 5. The following illustrations depict site-planning techniques that orient multifamily
  projects to streets, adding value and identity to the complex, by siting parking behind the
  buildings:
- 7



8

## 9 Examples of preferred site planning that orients multifamily projects to streets, adding 10 value and identity to the complex, by siting parking behind the buildings.

#### 11 **F.17.470.040** Fences and walls.

12 A. Requirement. Design the site to minimize the need for fences and walls that inhibit or

discourage pedestrian use of sidewalks or paths, isolate neighborhoods, or separate
 neighborhoods from main roads.

### 15 B. Guidelines.

Place pedestrian breaks and/or crossing at frequent intervals where a fence, wall or
 landscaped area separates a sidewalk from a building or one development from another.

18 2. Employ small setbacks, indentations, stepped fence heights, or other means of breaking19 up the wall or fence surface and height.



#### Alternative to solid or blank-looking fence.

- 4 3. Employ different textures, color or materials (including landscape materials) to break up
  5 the wall's surface and add visual interest.
- 6 4. If fencing is required, repeat the use of building facade materials on fence columns7 and/or stringers.

#### 8 F.17.470.050 Recreation centers, mailboxes, site lighting, bus stops.

A. Requirement. Provide adequate lighting, screening and pedestrian access to supporting
facilities such as recreation centers, mailboxes, play yards, bus stops and dumpsters. If otherwise
required as a condition of project approval, locate passenger shelters in well-lit areas with access
to the multifamily walkway network. Provide for shielding and directing of light to minimize

- 13 impacts upon residents and abutting property owners.
- 14 B. Guidelines.

1

2

3

- 15 1. Recreation Centers.
- a. Recreation centers should have adequate parking and bike racks for the guests oftenants.
- b. The center should be directly connected by a series of walkways to all the
  multifamily buildings in the complex. These walkways should be barrier free,
  landscaped, and lighted with fixtures not to exceed fifteen feet in height. The walkways
  should provide visual contrast where they cross driveways or streets.
- 22 2. Site Lighting.
- a. Site lighting (pedestrian-scale and low level) should be provided throughout the
  project.
- b. Security lighting should be provided in parking areas and play areas.
- 26 c. Lighting should not shine into the dwelling units in the development.

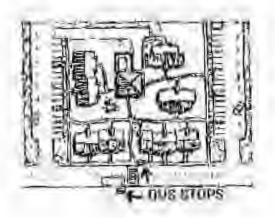
d. Lighting should be directed away from neighboring development.

3. Mailboxes. If common mailboxes are used, they should be located near the project entry
or near the recreational facilities. The architectural character should be similar in form,
materials, and colors to the surrounding buildings. Mailboxes should be well lighted and
pedestrian accessible.

6 4. Bus Stops. The multifamily walkway network shall provide convenient pedestrian7 access to the nearest transit stop.

8

1



9

#### 10 F.17.470.060 Grading and tree/vegetation retention.

- 11 A. Requirement. To the extent reasonable and practicable, multifamily projects shall be
- 12 designed to minimize impacts to existing topography and vegetation.
- 13 B. Guidelines.
- 14 1. Incorporate the natural grades in the overall design of the project.
- 15 2. Incorporate existing groups of trees/vegetation to be protected and retained on the site.
- 16 3. Minimize disturbance of open space to better facilitate storm water infiltration.
- 174. Stepping the building down a hillside to match the topography can reduce the impact of18the building on smaller, nearby buildings.



2

1

#### 3 **F.17.470.070** Open space.

4 A. Requirement. Open space shall be provided in or adjacent to multifamily development for 5 all the residents of the development.

6 B. Guidelines.

7 1. Where possible, combine the open space of contiguous properties to provide for larger8 viable open space areas.

- 9 2. Site permanent outdoor recreation equipment away from storm drainage facilities.
- 3. Use walkways to connect the open spaces to the multifamily buildings, parking areas,and adjacent neighborhoods.
- 12 4. Incorporate a variety of activities for all age groups in the active recreational open space.
- 13 5. Consider drainage/retention areas that enhance the environment and open space usage.
- 14



15

#### 16 **F.17.470.080 Landscape design.**

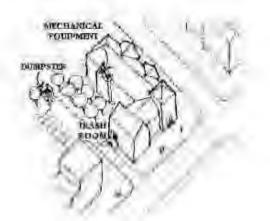
- 17 A. Requirement. In addition to the requirements in Chapter 17.500, landscaping and supporting
- 18 elements (such as trellises, planters, site furniture or similar features) shall be appropriately
- 19 incorporated into the project design.
- 20 B. Guidelines.
- 1. Minimize tree removal and incorporate larger caliper trees to obtain the immediate
- 22 impact of more mature trees when the project is completed.

- 1 2. Provide frameworks such as trellises or arbors for plants to grow on.
- 2 3. Incorporate planter guards or low planter walls as part of the architecture.
- 3 4. Landscape the open areas created by building modulation.
- 4 5. Incorporate upper story planter boxes or roof plants.
- 5 6. Retain natural greenbelt vegetation that contributes to greenbelt preservation.
- 6 7. On streets with uniform planting of street trees and/or distinctive species, plant street
  7 trees that match the street tree spacing and/or species.
- 8 8. Use plants that require low amounts of water, including native drought-resistant species,
  9 and require low amounts of chemicals and fertilizers.
- 10 9. Incorporate vegetation-based LID BMPs.

#### 11 **F.17.470.090** Multifamily – Site design – Parking location and design.

A. Requirement. Minimize the impact of driveways and parking lots on pedestrians and
 neighboring properties by designing and locating parking lots, carports, and garages in a way that
 creates few interruptions on the street, sidewalk or building facade (UVC).

- 15 B. Guideline.
- 16 1. Locate surface parking at rear or side of lot (UVC);
- 17 2. Break large parking lots into small ones, and share with adjacent property owners wherepossible (UVC);
- 19 3. Minimize the number and width of driveways and curb cuts (UVC);
- 20 4. Share driveways with adjacent property owners (UVC);
- 21 5. Locate parking in areas that are less visible from the street (UVC);
- 22 6. Locate driveways so they are visually less dominant (UVC);
- 23 7. Berm and landscape parking lots when they are visible from the street (UVC);
- 8. Screen parking lots abutting single-family residences with landscaping and/or fencing
   (UVC); and
- 26 9. Limit parking lots on street frontages to thirty percent of the street frontage (UVC).
- 27 F.17.470.100 Multifamily Site design Screening.
- A. Requirement. Provide adequate screening for support facility needs associated with
- 29 multifamily developments (UVC).
- 30 B. Guideline. Support areas should be located adjacent to parking areas and should be fully
- 31 screened with a minimum six-foot-high fence. The screening material should match the main
- 32 buildings, and the perimeters planted with shrubs and ornamental trees (UVC).



3 4	Service elements located away from the street edge and not generally visible from the sidewalk.		
5 6 7	<ul> <li>F.17.470.110 Multifamily – Signs.</li> <li>A. Requirement. Minimize the amount of signage needed to identify the multifamily development (UVC). Signs shall conform to Chapter 17.510, Sign Code.</li> </ul>		
8	B. Guideline.		
9 10	1. Multifamily projects should have a sign at the main entry from the street to identify the project. The sign should also include the street address (UVC).		
11 12	2. Internal directional signs showing the building locations and building numbers are encouraged (UVC, NC).		
13 14 15	3. Each building will have clearly displayed street numbers, building numbers, and building name, if applicable. Choose materials for the signs that are used in the architectural details of the buildings (UVC).		
16	Chapter F.17.520		
17	MARIJUANA REGULATIONS		

18 Sections:

1

2

- 19 F.17.520.010 Findings and application.
- 20 F.17.520.020 Definitions.
- 21 F.17.520.030 Location.
- 22 F.17.520.040 Permits.
- 23 F.17.520.050 Public nuisance.
- 24 F.17.520.060 Nonconforming uses.

#### 25 F.17.520.010 Findings and application.

- 26 A. Marijuana is illegal under Federal Controlled Substances Act, 21 U.S.C. Section 801 et seq.
- 27 State and local regulations do not preempt federal law. People and businesses involved in the

DRAFT: 1/19/2022 Zoning Use Tables Ordinance

- 1 production, processing, sales, and possession of marijuana could still be subject to prosecution
- 2 under federal law. Local zoning and other regulations are not a defense against a violation of
- 3 federal law.
- 4 B. This chapter is necessary to protect the public health, safety and welfare of Kitsap County
- 5 citizens. Nothing in this chapter shall be construed as an authorization to circumvent or violate
- 6 state or federal law, as permission to any person or entity to violate federal law, or to supersede
- 7 any legislation prohibiting the uses subject to this chapter.
- 8 C. This chapter shall apply to those marijuana producers, processors and retailers that are
- 9 licensed by the Washington State Liquor and Cannabis Board under Chapter 314-55 WAC.

#### 10 **F.17.520.020 Definitions.**

- 11 For purposes of this chapter, the following definitions shall apply. Where these definitions
- 12 conflict with RCW 69.50.101, as now or hereafter amended, those in state law shall govern.
- 13 A. "Marijuana" means all parts of the plant Cannabis, whether growing or not, with a THC
- 14 concentration greater than 0.3 percent on a dry weight basis; the seeds thereof; the resin extracted
- 15 from any part of the plant; and every compound, manufacture, salt, derivative, mixture, or
- 16 preparation of the plant, its seeds or resin. The term does not include the mature stalks of the
- 17 plant, fiber produced from the stalks, oil or cake made from the seeds of the plant, any other
- 18 compound, manufacture, salt, derivative, mixture, or preparation of the mature stalks (except the
- resin extracted therefrom), fiber, oil, or cake, or the sterilized seed of the plant which is incapable
- 20 of germination.
- B. "Marijuana processor" means a person licensed by the State Liquor and Cannabis Board to
- process marijuana into useable marijuana, and marijuana-infused products, package and label marijuana concentrates, useable marijuana, and marijuana-infused products for sale in retail
- 24 outlets, and sell marijuana concentrates, useable marijuana, and marijuana, and marijuana-infused products at
- 25 wholesale to marijuana retailers.
- C. "Marijuana producer" means a person licensed by the State Liquor and Cannabis Board to produce and sell marijuana at wholesale to marijuana processors and other marijuana producers.
- D. "Marijuana-infused products" means products that contain marijuana or marijuana extracts
   and are intended for human use. The term "marijuana-infused products" does not include useable
- 30 marijuana.
- E. "Marijuana retailer" means a person licensed by the State Liquor and Cannabis Board to sell
   marijuana concentrates, useable marijuana, and marijuana-infused products in a retail outlet.
- F. "Useable marijuana" means dried marijuana flowers; it does not include marijuana-infused
   products.

#### 35 **F.17.520.030** Location.

- 36 A. Marijuana Producers. Subject to the requirements of this chapter, marijuana producers may
- 37 be located as follows. Further, such facilities and uses may only be located at designated sites
- 38 licensed by the state of Washington and fully conforming to state law and this chapter.

- 1 1. Tier 1, 2, and 3 marijuana producers may be located in the urban industrial (IND), rural 2 employment center (REC), and 12 Trees employment center (TTEC) zones.
- 3 2. Tier 1 and 2 marijuana producers may be located in the business park (BP) zone.
- 4

3. Tier 2 and 3 marijuana producers may be located in the business center (BC) zone.

5 4. Tier 1 and 2 marijuana producers may be located in the rural industrial (RI) zone.

6 B. Marijuana Processors. Subject to the requirements of this chapter, marijuana processors may

7 be located in the business center (BC), business park (BP), urban industrial (IND), rural

8 employment center (REC), and 12 Trees employment center (TTEC) zones. Further, such

- 9 facilities and uses may only be located at designated sites licensed by the state of Washington
- 10 and fully conforming to state law and this chapter.
- 11 C. Marijuana Retailers. Subject to the requirements of this chapter, marijuana retailers, both
- 12 with and without endorsements, may be located as follows. Further, such facilities and uses may
- 13 only be located at designated sites licensed by the state of Washington and fully conforming to
- 14 state law and this chapter.
- Marijuana retailers may be located in the commercial (C), regional center (RC), low
   intensity commercial (LIC), neighborhood commercial (NC) and rural employment center
   (REC) zones.

18 D. Marijuana Producers, Processors and Retailers. All marijuana producers, processors and 19 retailers must be a minimum of one thousand feet away, as measured by the shortest straight line 20 between property boundaries, from any elementary or secondary school, playground, recreation

20 between property boundaries, non any elementary of secondary school, prayground, recreation 21 center or facility, child care center, public park, public transit center, library or game arcade as

22 defined in WAC 314-55-010.

### 23 **F.17.520.040** Permits.

- A. Kitsap County makes no representations as to the legality of the use subject to this chapter.
- All applicable permits (e.g., administrative conditional use permits, building permits or tenant improvement permits) shall be required.
- B. Only state-licensed marijuana producers, processors and retailers may locate within
- unincorporated Kitsap County. Upon request, all producers, processors and retailers must supply
   a copy of the state-issued license.
- C. No permit shall be approved unless the applicant demonstrates full compliance with Chapter
  69.50 RCW and Chapter 314-55 WAC.

### 32 **F.17.520.050** Public nuisance.

- 33 Any violation of this chapter is declared to be a public nuisance per se, and, in addition to any
- 34 other remedy provided by law or equity, may be abated by the county under the applicable
- 35 provisions of this code or state law.

### 36 **F.17.520.060** Nonconforming uses.

- 37 No use that constitutes or purports to be a marijuana producer, processor or retailer as those
- terms are defined in this chapter that was engaged in that activity prior to the enactment of this

- 1 chapter shall be deemed to have been a legally established use under Kitsap County Code and
- 2 that use shall not be entitled to claim legal nonconforming status.

#### 3 Section 190: Adoption.

- 4 **NOW THEREFORE, BE IT FURTHER ORDAINED** that the Kitsap County Board of
- 5 Commissioners, based on the above findings, \_\_\_\_\_\_ the amendments herein.

#### 6 Section 191: Severability.

- 7 If any provision of this ordinance or its application to any person or circumstance is held invalid
- 8 or unconstitutional, the remainder of the ordinance or its application to other persons or
- 9 circumstances shall not be affected.

#### 10 Section 192: Scrivener's Error.

- 11 Should any amendment to Kitsap County Code that was passed by the Board during its
- 12 deliberations on this Ordinance be inadvertently left out upon publication, the explicit action of
- 13 the Board as discussed and passed shall prevail upon subsequent review and verification by the
- 14 Board.

#### 15 Section 193: Effective Date.

- 16 This Ordinance shall take effect on June 28, 2022, three months after being adopted.
- 17

#### 1 ADOPTED this 28th day of March, 2022.

# BOARD OF COUNTY COMMISSIONERS KITSAP COUNTY, WASHINGTON

4 5		EDWARD E. WOLFE, Chair
5		
6		
7		CHARLOTTE GARRIDO, Commissioner
8		
9		<b>ROBERT GELDER</b> , Commissioner
10		
11 12		
12		
13	ATTEST:	

- 16 APPROVED AS TO FORM:
- 17
- 18 Lisa J. Nickel, Deputy Prosecuting Attorney