



Welcome

Introductions



Presentation

5:30pm-6:30pm

Questions & Comments

6:30pm-7:00pm



Agenda

2025 Year of the Rural

Growth Management Act

Rural Kitsap

Groundwork

Scope of Work, Timeline, and Roles

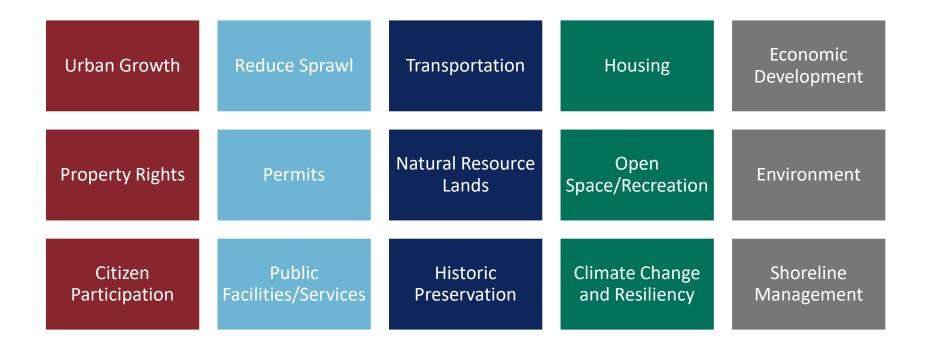
Deliverables, Approach, and Outcomes

Community Engagement

Questions and Comments



14 Goals to Balance



No priority order. Balancing based on local circumstances.



Core Concepts

Three main types of land

- Urban
- Growth focused
- Dense housing, shopping, jobs
- Rural
- Protected from growth
- Large properties, rural jobs, limited commercial
- Resource
- Protected from all development
- Timber, agriculture, mining

Urban services

- Sewer, sidewalks, multi-family housing) limited to urban boundaries (UGAs)
- Generally prohibited in rural and resource lands (e.g., sewer).



Kitsap County's History

Many small lots (< 5 acres) in rural areas including dense housing developments (urban sprawl)

Lower density development in urban areas without access to urban services (sewer)

Heavily subdivided shorelines

Undesignated resource lands

Strong public interest in maintaining these historic development patterns

Invalid plans. Three different plans in the 1990's.



Today in Kitsap County

Urban Areas

Cities, city-adjacent, Silverdale, Kingston

Generally, 5 homes per acre min development

Predominantly single-family development

Rural Areas

5-, 10-, and 20-acre property sizes

Limited existing denser communities

 Manchester, Suquamish, Keyport, and rural job areas

Resource Lands

Timber limited to state lands

No commercial agriculture

Mining limited to existing gravel and other pits




Rural Element


The Rural and Resource Land Chapter Update will provide a definition of rural character in Kitsap Count and establish measures to preserve it.


Legislature finds that in defining its rural element under <u>RCW 36.70A.070(5)</u>, a county should foster land use patterns and develop a local vision of rural character that will: Help preserve rural-based economies and traditional rural lifestyles; encourage the economic prosperity of rural residents; foster opportunities for small-scale, rural-based employment and self-employment; permit the operation of rural-based agricultural, commercial, recreational, and tourist businesses that are consistent with existing and planned land use patterns; be compatible with the use of the land by wildlife and for fish and wildlife habitat; foster the private stewardship of the land and preservation of open space; and enhance the rural sense of community and quality of life. <u>RCW 36.70A.011</u>



Previous and Current Plans









2024 Kitsap

Rural Baseline Data & 2024 Comp Plan Projections

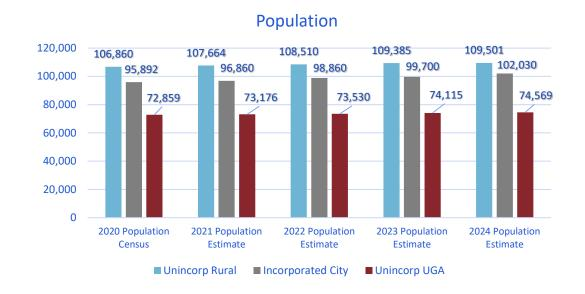


Table 1. Estimated Population Growth Targets 2022

Bremerton 10,105 2,762 2,544 Silverdale 19,675 9,896 9,442 Kingston 2,435 3,200 3,121 Poulsbo 528 1,065 1,054 Port Orchard 15,370 3,552 3,486 Central Kitsap 24,741 5,000 4,787						
Silverdale 19,675 9,896 9,442 Kingston 2,435 3,200 3,121 Poulsbo 528 1,065 1,054 Port Orchard 15,370 3,552 3,486 Central Kitsap 24,741 5,000 4,787	UGA	sus Population Growth	Adjusted Growth 2022-2044			
Kingston 2,435 3,200 3,121 Poulsbo 528 1,065 1,054 Port Orchard 15,370 3,552 3,486 Central Kitsap 24,741 5,000 4,787	Bremerton	10,105 2,762	2,544			
Poulsbo 528 1,065 1,054 Port Orchard 15,370 3,552 3,486 Central Kitsap 24,741 5,000 4,787	Silverdale	19,675 9,896	9,442			
Port Orchard 15,370 3,552 3,486 Central Kitsap 24,741 5,000 4,787	Kingston	2,435 3,200	3,121			
Central Kitsap 24,741 5,000 4,787	Poulsbo	528 1,065	1,054			
•	Port Orchard	15,370 3,552	3,486			
Rural 106.865 5.415 4.391	Central Kitsap	24,741 5,000	4,787			
100,003	Rural	106,865 5,415	4,391			
Total 179,719 30,890 28,825	Total	179,719 30,890	28,825			

Sources: Targets from the Countywide Planning Policies and extrapolated based upon historic growth patterns.



2024 Kitsap Rural Baseline Data

	Count of Account Number	Sum of Acres
Residential	40,629	75,175.06
10-14 UNITS	4	6.25
20-29 UNITS	1	1.26
50+ UNITS	1	8.28
5-9 UNITS	9	23.31
CABIN	206	355.58
CONDOMINIUMS - RESIDENTIAL	6	0.88
DUPLEX	207	152.12
FOUR UNITS	21	35.23
MOBILE HOME - REAL PROPERTY	5,873	13,475.19
MOBILE HOME COMMUNITY	19	178.67
OTHER RESIDENTIAL	31	137.95
SHED/GARAGE	925	2,349.80
SINGLE FAMILY RESIDENCE	33,315	58,444.72
TRIPLEX	11	5.82
Grand Total	40,629	75,175.06

Single family residence uses are 82% of the total tax parcels in the rural area and account of 78% of the rural acres.



Groundwork

Prepare in the scope of work for the project

Year of the Rural Project Charter

Community Engagement Plan

Published on the website

Board of County Commissioners Presentations Planning Commission Presentations

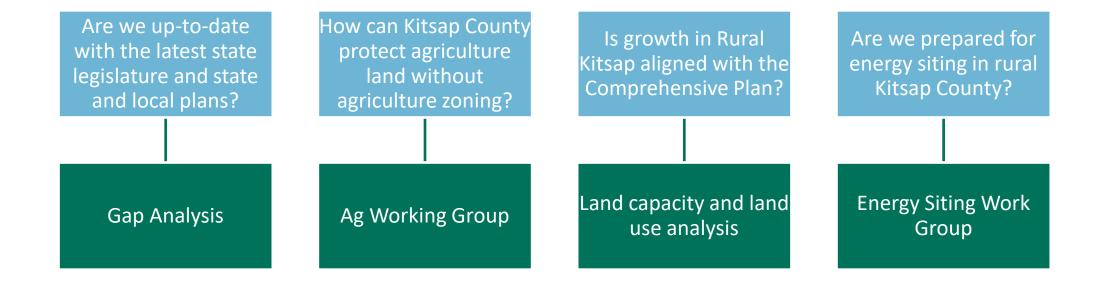


What is the problem we are trying to solve?



Problems

What are the problems we are trying to solve?



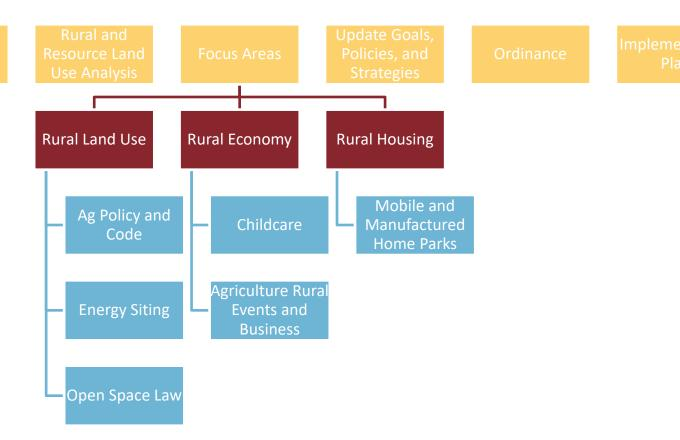


Scope of Work

Rural and Resource Lands Chapter Update

Vision and Rural Character Assessment

Gap Analysis





Scope of Work Additional Work

Reclassification Requests

Potential Code Updates

Updated Agriculture **Advisory Council** Proposal

Administration

Outreach



Reclassification Request

Process

17 applications deferred from the 2024 Comprehensive Plan Update

Feb: Additional information was requested last week that aligns with KCC 21.08

March-May: Initial staff review and land use analysis

June/July: Staff will provide additional information about the requests and a preliminary recommendation in June/July.

June/July: Docket will be updated

Reclassification requests that move forward, staff will complete review and provide public notice prior to adoption process through Dec. – including:

- notice to property owners within 800 feet
- posted on the webpage



Collaboration Internal Review Team

Kitsap County Dept, Program, or Organization	Assigned
Long Range Planning - Facilitator	Heather Cleveland
Planning & Environmental Programs	Scott Diener
Long Range Planning	Colin Poff
Long Range Planning	Jim Rogers
Current Planning	Darren Gurnee
Environmental Programs	Kirvie Mesebeluu-Yobech
Noxious Weeds Program	Jade Jarvis
Building, Fire, and Safety	David Lynam
Public Works	Rose Schaffer
Public Works	Michelle Perdue
Parks	Carmen Smith
Emergency Management	Brian Nielson
Public Health	Rudy Baum
Public Health	Eric Evans



Collaboration

Collaborate with Departments, Organizations, and the Community

Park Zoning

- Differentiate between recreational and conservation park zones
 - From IRT Meeting Landscaping zones are in progress

Septic Systems

- Update code to allow for improved septic system technology (e.g., Membrane Biofiltration Reactor)
 - From IRT Meeting information about updated Stated code

Mineral Resource Overlay

Assess existing MRO with WDNR updated mineral resources map

Watershed Restoration and Enhancement Plan: WIA 15 Kitsap Watershed

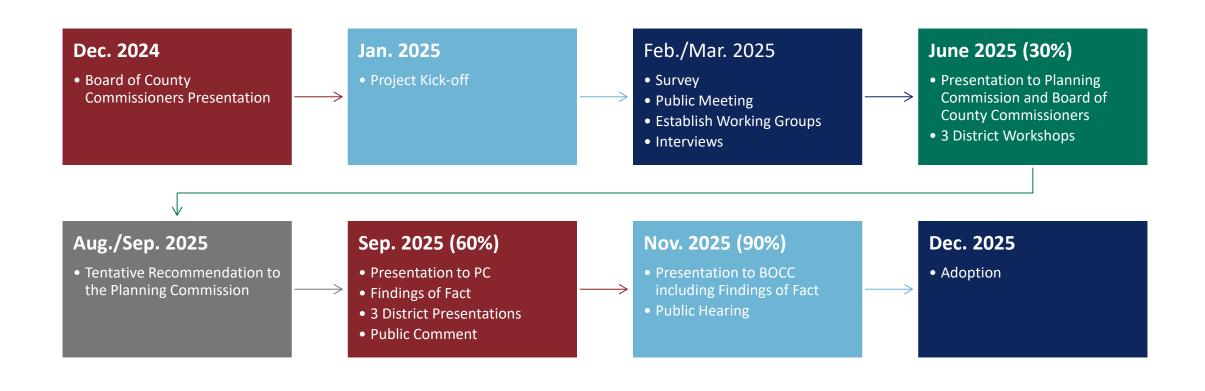
- Gap analysis, e.g., permit-exempt wells impact on groundwater recharge preventative actions
 - From IRT meeting information from Kitsap Public Health and will include additional outreach and discussions

Wildland Urban Interface

• Emergency Management updating the Comprehensive Emergency Management Plan



Timeline





Roles

Role	Person	General Responsibilities	Project Responsibilities
Project Director	Scott Diener	Scope, direction, liaison to leadership, staffing and capacity	Boundary Line Adjustment
Project Manager	Colin Poff	Oversight, big picture, communication with other levels, interim deadlines, accountability to work plans	Rural Reclassification, Mineral Overlay Assessment, Code Updates Review
Project Administrator and Lead	Heather Cleveland	Managing day-to-day project tasks, develop and maintain project relationships, regular progress reports	Outreach Engagement, Policy Review, Data Assessment and Analysis Coordination, Draft Goals, Policies, and Strategies
Topic Lead	Jim Rogers	Technical support and review	TBD
Topic Lead	New Planner	Technical support and review	TBD
Communication and Outreach	Alicia Adler	Support outreach, events, and graphics	Newsletters, Graphics, Website, Outreach Event Coordination
Data Analyst	Cindy Read	Data analysis, maps, and graphics	Rural Reclassification, Mineral Resource Overlay, Rural and Resource Lands Analysis



Deliverables

- Rural and Resource Lands Chapter Update
- Rural Land Use Reclassifications
- Rural Code Updates, if applicable

Approach

- Community engagement including working groups and interviews
- Gap Analysis, land use analysis, review, and research
- Internal Review Team (IRT)
- Iterative updates

Outcomes

- Consistent with Growth Management Act
- Consistent with PSRC Vision 2050 and KRCC CPP
- User friendly, comprehensive chapter
- Plan and goals that are aspirational and fiscally responsible
- Policy direction that preserves and enhances rural character
- Used in project level guidance



Community Engagement

Website

• January and updated regularly

Survey

• February 1 – March 7

Interviews/Working Groups

 Feb/March; June/July; Sept/Oct

IRT Meetings

• February, June, and September

Presentations

- Small group presentations
- Kick-off and Public Comment period

Public Meeting/Presentation

- February (initial period)
- September (60%)

Public Workshops

- June/July
- Three Kitsap County Districts

Public Comment Period

• September (60%)

Board Testimony

• November (90%)

Newsletters/Gov Delivery

• On-going

Majority of the outreach will occur

- Feb/March (engagement)
- June/July (workshops)
- September (comment)



Working Groups/Interviews

Agriculture – Agriculture Working Group Steering Committee **Managed Forest Energy Siting** In-home Day Care Manufactured/Mobile Home Parks Equestrian Mineral Resources Environment – Green Belts and Wildlife Corridors **Tribes** Water – Private Wells **Internal Review Team**



Engagement to Date

Ad-hoc Agriculture Working Group

Review Rural Comments

Survey

WA Agritourism Study

Specific Outreach

Community Event



Discussion

Engagement

- Survey open through March 7, 2025
- Project webpage
- Year of the Rural email list



Thank you!

We welcome your comments and questions.

Please introduce yourself before speaking.