2024 Comprehensive Plan Preliminary Alternatives, Public Comments as of 02/21/23

Name	Summary of Concern	Comment
Chadrick Ashby	Opposes including in Alt 3	My name is Chadrick Ashby and I am a Port Orchard native and local property owner. My family and I own and operate a small farm along Cool Creek, which directly borders the land being considered in Reclassification Request #49, I would like to highlight the discrepancies between Reclassification Request #49, and the Kitsap Countywide Planning Policies document. Please consider two key details: *Expanding the UGA per Request #49 (alternative 3) exceeds population growth needs while taking away the rural character. The Phillips Road corridor in Port Orchard, has historically been a rural, forested area, that people chose to live along for these reasons. Expanding the UGA down Phillips Road is not focusing growth on downtown Port Orchard, and is taking away from the rural nature of our community. According to this document, section UGA-3-h: "Unban Growth Area expansion shall not result in new areas being included for population or employment capacity that exceeds what is necessary to accommodate the growth management planning projections, plus a reasonable land market supply factor, or market factor." According to the Alternatives Summary document, Alternative 3" exceeds expected population growth needs." More specifically in Port Orchard, adding undeveloped Inard along Philips Road into It? This seems contradictory and unfitting for community developed forested land along Philips Road into It? This seems contradictory and unfitting for community developed forested land along Philips Road into It? This seems contradictory and unfitting for community developed professed land along Philips Road into It? This seems contradictory and unfitting for community developed professed land along Philips Road into It? This seems contradictory and unfitting for community developed professed land along Philips Road and the Italy is to add undeveloped forested land along Philips Road and the Italy is seem so that a stranger to the foot of developed forested land along Philips Road and the Italy is seem to a stranger to the season
Emilee Ashby	Opposes including in Alt 3	Dear Kitsap County Comprehensive Plan Team, Thank you for the opportunity for public comment on the future planning of Kitsap County. Just as important as the desires of landowners wanting to rezone their properties, are the real impact that such requests will have on neighbors and surrounding communities. I am a 4th generation property owner and community, the environmental impact of unity member of South Kitsap. My family has lived on and worked farmland in Port Orchard since the 1960's, and the conservation and protection of our rural lands are of utmost importance to us, our neighbors, and our community. The environmental impact of unity this part of the comprehensive Plan Update, the purpose of this update is to ensure adherence to the Growth Management Act (GMA) in order to plan for the next 20 years of population and employment growth. If complying with the GMA is of primary importance, I would like to point out direct violations of GMA compliance with Alternative 3 in Port Orchard, specifically Reclassification Request #49, along Phillips Road. They are as follows (GMA components are buileted, my comments are bolded in parentheses): • Encourage development in urban areas near public facilities and services (Request #49 and Parenthese) and the 2016 Comprehensive Plan Update, for several reasons, including environmental concerns, the prevention of urban sprawal, and to make the border of the UGA more linear. Adding these 20 acres back into the UGA (with zoning for 5-9 single farmily residences (SFR) per acre) would not encourage development in existing urban areas, which directly violates the facety violates to the UGA more linear. Adding these 20 acres back into the UGA (with zoning for 5-9 single farmily residences (SFR) per acre) would not encourage development in existing urban areas,

NACHE D. A. L. C.	In.,	
William D. Ashby Sr.	Opposes including in Alt 3	My name is William Dean Ashby Sr. I have lived in Port Orchard since my family and I moved here from South Dakota in the 1940s so my father could take a job at the Puget Sound Naval Shipyard. In 1965, my wife and I started a 40-acre cattle farm along Cool
		Creek in Port Orchard. This is the property that my children, my grandchildren, and now my great-grandchildren have all been raised on. This place is my livelihood and I want to protect it for generations to come. I would like to briefly tell you about the
		conservation efforts that my late wife, Myrna, and myself, took on in the 1990s in order to promote the Coho Salmon population throughout Cool Creek and other feeder streams on our property. Because of the small head of cattle that we keep (15-25
		Hereford cows/steers), we wanted to make sure that we were being responsible to the native salmon populations while maintaining a viable and healthy water source for our animals. We teamed up with the Mid-Sound Salmon Enhancement Project in order to
		fully fence our farm and wetlands, rehabilitate the stream system, and promote salmon habitats for future generations. We put in over 7 miles of fencing over the course of almost 10 years. We created a meandering stream with native plants, fish ladders, and
		pools for spawning. For nearly a decade, myself and my family gave all of our free time to this project, as it was the most responsible thing to do. The Coho salmon population increased on our properties in the years to follow. Our efforts have lasted decades
		and we all still work very hard to maintain this property and this salmon stream. If Alternative 3 is entertained in Port Orchard, the conservation efforts that myself and my family worked so hard for, will be greatly threatened. In 2016, when the Comprehensive
		Plan Update was revised, there was an identical request to 2024's Reclassification Request #49. This 20 acres of land was left OUT of the UGA in 2016 for multiple reasons, but a large part due to the environmental concerns that development of this land will
		bring. These Comprehensive Plan Updates should not be a "put and take" activity. Our neighborhood and community should have some assurance of dependable, lasting decisions! There are many good reasons this land was removed from the UGA in 2016;
		and the environmental concerns that we had in 2016 have only been amplified today. Between the threat of climate change and urban sprawl. There is an even bigger cause for concern regarding the environmental impacts of urban development, especially
		along our stream systems. The abundance of coho salmon remains unstable in WA state, and the population varies between years because this species of salmon is particularly susceptible to changes in conditions. If reclassification request #49 is considered
		(Alternative 3 in Port Orchard), it would put 20 acres of forested land along Phillips Road into the UGA. This will allow for 5-9 homes per acre. That is 100-180 homes (instead of currently zoned for 4 homes), on the banks of critical wetland habitat, that will
		absolutely put my farm, cows, and the native Coho salmon population, in real danger of non-existence. According to the Countywide Planning Policies in Kitsap, "Rural land use designations in the County's Comprehensive Plan shall recognize ecological
		functions and support rural uses such as farming, forestry, mining, recreation, tourism, and other rural activities, and permit a variety of low-density residential uses that preserve rural character and ecological functions, and can be sustained by rural service
		levels. "Please keep our rural farmlands, stream systems, and wetlands in mind when considering changes made to our 2024 Comprehensive Plan. I urge you to adopt Alternative #1 or #2 for Port Orchard, and leave Reclassification Request #49 OUT of the
		UGA. My farm and livelihood depend on it.
Hannah Orando Baldus	Supports Alt 2	I'm urging you to adopt a Focused Growth/ Urban Center Focused approach to the 2024 plan. As a current Kitsap County farmer and nearly lifelong Silverdale resident, I have deep roots here and I love our community. Encouraging economic growth and
		encouraging ecological conservation (such as preserving our farmlands) are not mutually exclusive; we can do both. And this is exactly what the Focused Growth proposal can accomplish. Furthermore, we need an Agricultural Board, or at least an Agricultural
Dan Buratan	Maria Barking to Alt 2	seat at the table for planning decisions. A clear need has been identified, time to make it happen.
Don Proctor Jason Highberg	Move Portion to Alt 2 Central Kitsap - Oppose Rezoning	See attachment We don't need any rezoning in Kitsap. The central valley area is beautiful and needs to be preserved. What we need is to not have greedy rental companies asking for so much money that keeps renters away. Building so many more new homes on top of each
Jason Highberg	Central Kitsap - Oppose Rezoning	other where there is no chance for a lawn with each property does not help the situation when these are just going to be sold at current prices and do nothing for lowering average prices. Address the real issues before destroying the environment.
Deborah Brennan		I am against rezoning the acreage of the Old Christa Camp on Island Lake from Rural to Urban Low for several reasons.
		1) How can this level of density be approved when it is next to Barker Creek?
		2) Homes in this area are currently using septic systems. How will the sewer needs be addressed?
		3) With our changing climate, what about the impact of all of these additional homes have on our water supply
		4) With increased traffic on Central Valley Road, will that road need to be widened? Does the county have the easements and would the developer be liable for the associated costs?
	Opposes Island Lake/ Barker	5) Additionally, the proposed density will be out of keeping with the surrounding properties.
	Creek Rezone	If the property is approved for development it should be at the current rate of one house per five acres.
Colleen O'Brien	Opposes Crista Camp	What is going to happen with all the traffic on the upper portion of NW ISLAND LAKE ROAD? Just back into or out of my driveway is already a nightmare with the humans driving way over the speed limit. Yes, I have spoke to Ron Pierce. Yes, they did put the
	Development	computerized rubber speed "strips" across the road last last Summer. What a joke!!! I watched the same automobile go up and down the street THREE TIMES at crazy rate of speed and it only registered it ONCE between 55-59 MPH. I understand it is a Level I
		street during the Winter for busses. Now you want to add 350 homes with at least two people working and flying past my home. That is at least 700 more cars on a tiny road, with curvesand that is just before and after work. What about trips to store, school
		busses, garbage pick-ups, etc. TWO SUGGESTIONS 1. Speed bumps from Gallery to Bennington. There needs to be at least three. 2. Close NW Island Road where it meets Camp Court so none of the traffic comes up the hill (heading West). All those
		automobiles can drive on the lower part of NW Island Lake Road near the lake WHERE THERE ARE ONLY A HANDFUL OF HOUSES. The condos on Slate and Granite would have two exits to get out. The four houses that are on the South side of NW Island Lake
		Road, just up the hill from Camp Court, can easily change their addresses to Silverdale vice Poulsbo, per the Silverdale Postmaster. Additionally, the upper portion of NW ISLAND LAKE ROAD has a sidewalk and has AT LEAST 100 people walking right next to cars
		going 40 MPH. I have a Service Dog and TWICE we have almost been hit by people flying down the road. Yes, they came across the 2-foot "green patch" and onto the sidewalk. You going to pay for a new trained Service Dog for me when we get hit? As far as
		calling 911PleaseThey ask me what kind of automobile and license plate, SERIOUSLY? I tell them it was white or light grey or cream coloredI can not tell with a streak going past my home. Since I started this email, I have counted 22 cars going AT LEAST 35
		MPH. I have repeatedly called Sheriff to complain. Deaf ears. When someone is hit and killed on this streetNOT IFthe county will be liable. There are speed humps on Tracyton Beach. Do not lie and say "Level I roads can not have speed bumps". The county
		can make so much money by having a Sheriff sit on this street and nail every speeder.
Brent Hecht		en Just putting in my two cents are Christa Camp: let's get more housing in the county!
Laura Izzard	Opposses Rezoning	Hi my name is Laura Izzard and I am writing to let you know my concerns about the rezoning. I think it is unbelievable that the rezoning is possibly going to change so drastically. I live on Plateau Circle in the Point of View neighborhood and we all know the
		developers are going to cut down the forest which is unfortunate because we have seen deer, owls, raccoons, frogs and many animals in the forest. So many of my neighbors and myself are heartbroken about these new changes and If you change the zoning
Alasas Wassalas		and allow developers to come in and build massive buildingsthe animals don't stand a chance. Please do the right thing and keep the zoning guidelines the same.
Aleena Yunuba		I live in the neighborhood of the land formerly called Camp Christie, 95 acres which has been proposed to be rezoned from Rural to Urban Low Density. We live at 1410 NW Island Lake Rd and own our home, and are concerned about the development. Our
		primary concern is the traffic flow to and from the proposed development. The main access road to this area is a single-lane dirt road which branches off of Island Lake Rd at the bottom of a hill. The hill here is very dangerous during winter road conditions and
		while we have lived here, cars have slid down the icy road and into the properties at the base of the hill multiple times and caused property damage to the fences there. This will likely happen more with the increased traffic on the road, as well as be more
		damaging since large construction trucks will be routinely traveling in and out. This area also doesn't have good visibility around the corners and cars often speed. Combined with the lack of sidewalks, it makes it dangerous to walk along the road and the
		increased traffic would increase the danger. Currently I walk my dog along this road every day but I do not know if I will be able to should the land be rezoned without any additional steps. We would like to lobby for any or all of the following to address this
		issue: - Sidewalks installed along at least one side of Island Lake Road, specifically on the hill between 1410 and Camp Court A reduced speed limit for the area - Speed bumps, again specifically on the hill Street lamps at top and bottom of hill to improve
		visibility. We also have concerns about the environmental impact of the development. Other neighbors who have lived in this neighborhood longer have shared stories about a development in the 80s that clearcut trees and caused massive soil runoff, then
		didn't drill deeply enough to reach the water table and drained several inches out of the lake. We are concerned that this development will not be handled responsibly and we will see a repeat of these issues, or a crop of other unintended consequences. We
		hope that the county will require a full report of potential environmental impacts based on the development and regulate the construction appropriately to protect the area in which we live. I am also curious whether a survey has been conducted or will be
		conducted on the land to assess indigenous/cultural impacts of developing the land, prior to rezoning/issuing permits for development. Finally, my understanding is that the developer intends to build rental properties, not properties to sell to new
	0	homeowners. I do have concerns about the quality of our neighborhood and of Island Lake Park if the majority of these people are short-term renters with no investment in the area - specifically that they will bring an influx of litter, disrespect our park, and
	Opposes Island Lake/ Barker	make this a less pleasant place to live. Thank you for taking the time to read through my concerns. I hope some are able to be addressed before rezoning the land.
	Creek Rezone	

Danna Olson	Opposes Crista Camp Development	I am asking you to please not implement by our plan for land owners to build up to 360 houses total on our road. Please realize that the reason we all moved out this way to get away from close neighbors and traffic originally. I know that all you think about is the money which is unfortunate and sad. We wanted more peace and quiet which has become an absolute joke. I know you don't care because it's all about the tax money to you. But the residents out here do care. We don't need any more housing out here or
	Development	traffic. Please start listening to us and don't allow this plan to go through none of them. We are on SE Emelia Ln and hear the cars on Phillips speed on it all hours of the day. There is no way the speed limit should be 45!!!!!!!!!!!!!!!!!!!!!!!!!!!!!!!!!!!!
		driving the limit— instead they go about 50? to 55! It's crazy. That speed limit needs to be lowered immediately. It is not safe. Phillips road speed limit is higher than many like mile hill road that is even 35. Please don't be deaf to our concerns about not allowing any mor building and ruining our current rural area anymore than you already have in the past by allowing so many new houses out here!!!!!!!!!!!!!!!!!!!!!!!!!!!!!!!!!!!
Forrest Nichols	Supports Alt 2	I have lived in Kitsap County for 36 years, and have seen it change an enormous amount in my time here. It is important to plan for responsible development with the inevitable future growth of our county. Of all the options that are being considered, the "Focused Growth/Urban Center Focus" Is the only one that allows for kitsap to grow and to still maintain farmland, wildlife habitat, and open space.
Heather Carnocki	Supports Alt 2	I, Heather Carnocki, am a Kitsap resident and small scale farmer in Seabeck, WA and I want to let you know I support: 2. Focused Growth/Urban Center Focus: Population growth is focused in existing urban areas with policies to incentivize more diverse housing
Joe Crawford	Opposes Island Lake/ Barker Creek Rezone	types such as townhomes, multi-family and cottage housing. I support preserving farmland in Kitsap County. I believe we need an agricultural land use designation, and someone representing Agriculture on the board. I'm reaching out you regarding the potential rezoning of the 95 acres along Barker Creek in Central Valley from the current rural zoning to your proposed urban low density zoning. As a resident homeowner on Island Lake, I'm highly concerned and absolutely against this rezoning proposal. The environmental impact this will have on one of the last fresh water reservoirs in the area would be potentially devastating. It goes without saying the long term safety and security of Island Lake itself is at stake here and will be completely impacted with your rezoning decision. With the environmental impact rezoning such a large area adjacent to it with potentially hundreds of new homes, I see absolutely nothing positive promoting the health of Island Lake. I urge you to consider NOT rezoning this area and seek alternative methods to safely secure the area adjacent to Island Lake.
Donald Fenton	Opposes Island Lake/ Barker Creek Rezone	an commenting on a portion of Alternative 3 of the 2024 Comprehensive Plan Update. I as well as several of my neighbors are very much opposed to the inclusion of 3 parcels being added to the Silverdale Urban Growth Area (UGA) as proposed in Alternative 3 of the plan update. These properties are identified as: App ID #13 being tax parcel 102501-1-016-2004 App ID #156 being tax parcel 102501-4-001-2005 and 102501-4-002-2004 App ID #13 is the eastern portion of the Crista property and borders Island Lake at its Northwest corner. This property also is a part of the Barker Creek Watershed se Barker Creek begins on this property and runs the entire length of it. App ID #56 is approximately 20 acres due south of the Crista property. It is also part of the Barker Creek Watershed with the creek running the entire length of this property from north to south. All of these tracts are rural in nature and a part of the Central Valley corridor. They are for the most part, densely wooded properties. They provide much needed habitat for many deer, birds, coyotes, small animals, and fish. It would be a travesty should these properties be included in the Silverdale UGA resulting in destruction of critical wildlife habitat that will be impossible to replace. My opposition is based on 3 main points: 1) Environmental: The Barker Creek Watershed has been a crucial waterway in the Central Valley area. It has been adversely impacted by the development of the properties west of the creek off Ridgetop Boulevard. Just since Christmas 2022, the Cottages development off of Ridgetop bas contaminated Barker Creek two times with muddy runoff entering the creek. Who knows what other contaminates we're carried into the creek during those events. The Barker Creek Watershed and exclude the above the creek and remain a viable waterway. Wisely, in 2006, the then County Commissioners refused to include property within the Central Valley corridor in the Silverdale UGA. The County Commissioners refused to have translated to the creek and remain a viab
Donna Etchey	Opposes Island Lake/ Barker Creek Rezone	Regarding the rezoning of parcels: 016, 001 and 002 from Rural Density to Urban Low Density. I live on the corner of Island lake Rd and Carry St. The traffic that this type of development would bring to our small community is unfathomable. We walk island lake road quite often and the shoulder already is tight to walk on. I get nervous every time a car comes towards me. This development would bring hundreds of cars a day into our small community. Let's talk about what this development would bring to our lake. It is a known fact that the number of homes that this development has plans for would be detrimental to the lake. Even with the best of intentions on controlling the runoff. The lake would be gone in less then 10 years or at least become nothing more than a swampy pond. I cannot imagine this area without the forest or the wild life that live here, instead, full with Housing, Condos, Townhouses and apartments. Please reconsider and keep the parcels in urban density. Silverdale currently has a population of 21,301 and is one of the best places to live in Washington. Living in Silverdale offers residents a dense feel. The public schools are rated very good and we have a fairly low crime rate. The traffic in Silverdale is already challenging. What is the county's plan for streets and traffic if you keep adding these types of developments so close to town. Keep Barker Creek Urban density
Edeb Heald	Supports Alt 2	Please choose alternative 2 when addressing future growth issues in Kitsap County, especially keeping Central Valley as undeveloped as possible. I am curious and alarmed to consider how all of this new construction of homes will source the water supply for all these new families as our local rainfall continues to diminish, and the thought of seeing this delightful valley turned into a densely populated area which would not be safe for folks to ride their bikes and horses along the roads any longer just plain turns my stomach. We already have a hospital which can't support the current population. If you're PLANNERS, then make GOOD PLANS!
Jane Rebelowski	Supports higher density in Silverdale (Alt 2)	Please concentrate growth in Silverdale instead of re-zoning rural properties for higher density housing.
Jerry Butler	Supports Alt 2	Dear Kitsap County Planning commission — I am a resident of Tracyton, in unincorporated Kitsap CountyI love the drive down Central Valley Road through the Central Valley areait is a precious area full of wildlife, a beautiful lake, and bucolic setting. I do NOT want to see this area developed via more homes and businesses and therefore I support Alternative 2, which you have presentedplease keep this 100 acre Central Valley area zoned rural re future growth, and have businesses and multiple occupied residences in Silverdale, close to transportation, a hospital and businesses.
Mike Shoudy	Supports Alt 2	We support keeping the 95 acre parcels 016, 01 and 02 Rural due to following concerns:-Destruction of the forest leading to erosion and wetter critical areas delineated on the county map. Forested areas are needed to recharge the Island Lake Aquifer where many of us get our clean well water Pollution of Barker Creek due to toxic runoff from clearing and from impermeable surfaces once covered with homes cars and blacktop. Also warming of the creek with tree canopy goneRoad access to Central Valley is inadequate for construction or bussing, garbage or EMSStrain on utilities/ power, water and sewer systems: Current plans are to use Silverdale water which has wells that pump out of Island Lake Aquifer to supply drinking water and also pump millions of gallons back into the lake to keep the level up. There has been a moratorium on digging private wells in the area for years due to concerns about draining the aquifer and lake. A sewage pump station is planned next to the creek and unsure that sewer treatment facilities can handle the amount of sewage created by a thousand new homes. We support Alternate 2 in Silverdale, keeping and expanding housing in current Urban area and supporting our rural areas in Central Valley which is why many of us live here. It supports many animals, deer, rabbits, bear, eagles, osprey and hawks to name a few. It seems it would be necessary to have an environmental impact statement complete before rezoning 95 acres of rural wetland with a salmon stream running through it and designated on the map as nearly half critical area to urban. Waiting until approval of the rezone then EIS seems backwards to us.

Heather Biermann	Supports Alt 2	I would like to express my support for a focused growth/urban center focus, in order to protect and manage the quickly shrinking amount of farmland and habitat within Kitsap County. Having grown up near the Auburn Valley, and then in the Skagit Valley, I have witnessed two vastly different outcomes where farmland and open space are concerned. The Auburn Valley was comprised of mostly farmland when I was growing up; it was not actively protected, and now has dwindled to a small percentage of land, in favor of warehouses, commercial properties, and homes. The Skagit Valley, in contrast, took a managed approach to preserve farmland, and has a majority open space, in stark contrast to the area north of the main valley, which is now malls, businesses, and housing developments. Farms and open space are important, for food, conservation, provide important habitat, and contribute to people's mental and physical health, through contact with nature, in the form of parks, trails, farm visits, and fresh food. Farms
		and conservation represent livlihood for people; conservation projects, parks, and food and nature based tourism create jobs and livlihoods for individuals, families, and communities (look at the success of farms and "agritourism" in Jefferson County). Additionally, the open spaces of Kitsap County, and the farms contained therein, create a unique character, which should be preserved, rather than turning the county into "anywhere USA". I have lived in Kitsap County for 20 years, long enough to see many changes, including reduction of farmland and habitat spaces; I have also witnessed, expanded programs to create parks and trail systems, grassroots efforts to preserved watersheds, and an increase in interest in farmer's markets/stands, and farm visits. I believe that Kitsap County should focus on these positive efforts, and create policy and systems to manage our precious natural resources, including farms.
cheylee		I was sad to hear that Crista camp sold to developers a short while ago. But hey,it's a sign of the times I suppose. However, i am writing to voice my opposition to the developers intention to rezone the property from rural 1 home per 5 acres to 5-9 homes per acre. Rural development of 5 acres with only 1 home was decided on by voters in 2013. The fact that a developer owns the property should not give them the ability to decide it's density. With 350 plus homes that are being planned on the 50 acres nearby this,rezoning of the 100 acres would add a possible 700 plus more homes! The infrastructure can in no way handle that increase especially in such a fast span of time. The access roads in the Island Lake area are one lane in each direction narrow, with many turns and homes on both sides of the roads, also Central Valley Road and the roads going into Ridgetop neighborhoods are also one lane roads in each direction. These roads I'm sure were not
	Opposes Island Lake/ Barker Creek Rezone	intended to handle that much traffic and weight each day. The impact on our community will be felt in our already understaffed businesses, schools, hospital and medical community. There will also be an environmental impact. The lack of accountability is concerning as there is no environmental impact report required at this time. This property borders Island Lake which is the headwaters to Barker Creek.
Bieber, Peter K	Opposes Island Lake/ Barker Creek Rezone	I am opposed to the rezoning of parcels: 016, 001, and 002 from Rural Density to Urban Low Density per The Kitsap County Comprhensive Plan 2024. As a county we should be looking to preserve our forests and add to them and not clear them to increase our density. Forests are used by individuals and all the animals both ground dwellers and those that live in the trees. Our waterways no matter how small also need to be protected. The rezoning could have an big impact on Barker Creek.
Amber Taylor	Opposes Island Lake/ Barker Creek Rezone	Island lake is already being destroyed by many homes. The allege growing from chemical run offs of peoples yards is taking over the lake. Killing many animals and causes humans who swim in the lake to get bacteria infections. This water is drinking water for Silverdale?! With more houses planned to go around the lake I don't see how this water will be safe for anyone to drink. Stop the rezoning for the safety of people and the animal habitats surrounding the area. Leave the land untouched and keep Barker Creek rural.
Mary D Ramsey	Opposes Island Lake/ Barker Creek Rezone	I am writing to encourage a thoughtful process to the request to rezone parcels 016, 001 and 002 from rural density to urban low density. This area is forest land and a natural habitat for wildlife. It is also a environmentally sensitive are for Barker Creek and Island Lake. As you know Island Lake is not in the best health and further development would not help. I am concerned that Kitsap County will succumb to urban sprawl like many other precious areas of Puget Sound. The reason most of us live here is to enjoy the tranquil beauty which surrounds us. As can be evidenced when out and about driving, Kitsap County has not addressed the infrastructure to support the development. Such as roads/traffic, schools, utilities, water, medical care, law enforcement, fire & rescue to name just a few that are impacted by more process. I understand that development is inevitable but careful consideration must be made when the request is for critical and vulnerable areas such as Barker Creek & Island Lake. Also, at
Jeffery Stockdale	Supports Alt 2	some point making money for a small few is not in the best interest of the many. I am asking that the rezoning of these parcels be denied until the broader impact can be addressed. Central Valley has a rich history, and has added mimensely to the quality of life for our community for many generations. Today it is threatened because of development permitted in previously rural zoned areas. No in-depth study of the impact on the environment is required before rezoning. This is unfathomable to me. This acreage is home to an abundance of wildlife including bear, deer, coyotes, eagles, hawks, and many other woodland animals. We see the larger animals each summer since they migrate our direction during the busy camp time, but there is n't enough habitat to sustain them in our area year round. Destruction of the forest destroys their habitat, but it destroys ours as well. Development of up to nine houses per acre will lead to excise a receive our destroys their habitat, but it destroys ours as well. Development of up to nine houses per acre will lead to the cover of the received on the restoration of Barker Creek and yet, approval of this development totally ignores the existence of this important salmon stream. There will be a warming of the creek with the tree canopy gone. There will be additional pollution of Barker Creek due to the toxic runoff from clearing the property, and from impermeable surfaces once they're covered with homes, cars, and blacktop. We can already say this will happen, and yet, the reality of this is being ignored in favor of more revenue in the county coffer. The road access to Central Valley is inadequate for construction or bussing, garbage or EMS. It appears that our county shirks its management responsibilities for road requirements by blacing them on the developer. This hands-off approach leads to trouble. The small winding roads around island Lake were never meant for high volume traffic, and there is no way to expand them with the type of terrain and existing buildings surrounding the
Joan Gorner	Opposes Island Lake/ Barker Creek Rezone	Planners, the stresses and strains currently being sought by developers and currently being considered by DCD would put a great strain on the areas surrounding the Island Lake Camp. The additional homes will have not only a major impact on Central Kitsap, but all of Kitsap County. The strain on utilities, including water, will prove to be a far greater problem in the future than the findings show and therefore they are not a basis for long term decisions. After due consideration and weighing all of the environmental consequences, a re-appraisal of the Comprehensive Plan changes should be mandated.
Rose-Marie Stacy	Land Preservation in Central Kitsa	This email is in favor of preserving and protecting our beautiful natural resource right here in central kitsap. And the Rezone of parcels 016,,001,002. under the Kitsap county comprehensive plan 2024. While I understand what is to become of these parcels,I am also reminded that once this land is developed it will never return to its natural beauty. I have lived in the area of Island lake for 20 years, I am fortunate to own 5 acres of land and have observed a lot of flora and fauna, animals have been able to more freely through our properties and live amongst us. With development will come the loss of so much we all appreciate. Please consider supporting growth and development that allows for the preservation of land and natural resources. Keeping development to a minimal while allowing others to share in our community of an healthy environment. While protecting nature, animals and our sanity.

Dhanda K. Hana	Т	
Rhonda K. Harer		I am a tax-paying homeowner who resides off Central Valley Road. Please save Central Valley and Barker Creek. Please stop allowing the raping of our land and killing of our natural waterways. Please stop developers from buying up every patch of land, just to
		destroy the land by building as many living units as they can. Please put aside what financially looks good on paper. For once, think of the toll you are putting on our environment. About fifteen years ago the County sent out people to talk to residents about
		how we were polluting Barker Creek and steps we should take to restore it. Since that time the County has allowed more than 25 houses to be built within a half mile radius of our home. This over development is what is killing Barker Creek. The allowance of
	Opposes Island Lake/ Barker	developers to come in and build as many units as permited is ruining the environment. Please, please stop this selling and development of land. It is ok for trees to grow and wild animals to have refuge. It is ok to say "no" to permits that would allow the
	Creek Rezone	decimation of the little bit of nature we have left. Please, think ahead.
Kathleen Pulici and	Opposes Island Lake/ Barker	As residents living near Island Lake, we are urging you to consider the damage a rezone of 95 acres south of the lake would have on the lake, Barker Creek and Dyes Inlet. A rezone would be detrimental for all the reasons already put before the commission. Do
Jacques Dubos	Creek Rezone	your job and protect this property. High density should be encouraged around urban centers, not adjacent to a lake and a salmon stream.
Thomas and Katherine		I live on lake shore drive, right on island lake. I am very concerned about the plan to rezone the 100+ acres which includes Barker creek. How can you ensure the creek will not affected thru the course of building that many houses? 55 acres have already been
Zimmerman	Opposes Island Lake/ Barker	zoned for higher density with only one road designated for access, the roads in the area are quite narrow. With plans to build 350+houses already in process, you are putting "low density urban zoning "into a rural area. Please keep the 100 acres zoned rural
ZiiiiiiCiiiiaii	Creek Rezone	and protect my neighborhood, and protect Island lake and Barker creek.
Nathan Hart	- Orean Mezerie	I'm a resident of the Island Lake Community near Central Valley Road. I've recently been made aware of your commission's plan to re-zone along the Barker's Creek area; parcels 016, 001, and 002. I cannot overstate the concern I have for this irresponsible
		proposal. While the former Christa Camp development is concerning enough, nothing can be done about it due to it being a private deal. However, the commission trying to rezone the aforementioned parcels can and should be stopped. The environmental
		impact of the Christa Camp deal is going to go unrealized for, potentially years, if not decades. Before this project has even broken ground, you people want to rezone, for urban low development, almost another 100 acres of land that directly impacts a salmon
		stream and an untold amount of wild animals and natural resources. This isn't even talking about the quality of life impact on the citizens that already live in the area and do so, primarily, because of its current zoning. Your plan is going to not only impact
		current residents and wildlife, but also dramatically alter the quality and capacity of the Island Lake aquifer, and place an undue burden on the area's ability to accommodate the added traffic, pollution, infrastructure demands, and available natural resources.
		It appears, from my humble unqualified perspective, that the primary driver of population growth in our area is due to people moving here from Seattle and making the commute. It seems as though you plan to fulfill that demand by making this county into the
		very concrete jungle they're trying to escape and in so doing destroy everything that makes our county so special. With that said, let it be known, that I absolutely do not support this re-zoning plan. Any vote that I may take part in that supports any part of this
	Opposes Island Lake/ Barker	plan or any person who supports this plan will be voted against by me, and, I suspect, by most everyone else who lives in the area and would be affected by this absurdity.
	Creek Rezone	
Jana Otto		My name is Jana Otto, and I live in the Lakeland Heights condominiums. The forthcoming Island Lake development of 354 homes on current pristine forest land is already a done deal, but I am sending this email in protest of the new potential rezoning of the 95
		acres along Barker Creek in Central Valley from the current zone of Rural (1 home on 5 acres) to the new designation of Urban Low Density (5 to 9 homes per ONE acre). It is my understanding that it is not too late to stop this mistake. I am joining other like-
	Opposes Island Lake/ Barker	minded neighbors to make our voices heard. Please reconsider this short-sighted and potentially disastrous plan. The 354 homes going in closest to me is too late to stop, but please don't compound the problem with this new proposal. Thank you for your
	Creek Rezone	consideration.
Maria Carlos		I am a resident homeowner of Kitsap County, living on Lost Lake Way, off of Central Valley Road. I use Central Valley Road daily as I conduct personal business in Poulsbo and Silverdale and sometimes Bremerton. I recently learned of plans to rezone some
		parcels south of us, which will impact our use of Central Valley Road, as well as possibly the utilities available in our area. Specifically, I refer to changing the zoning of areas south of Island Lake, parcels 016, 001 and 002 in particular, from Rural Density to Urban
		Low Density. As someone who lives in a Rural Density area, I know well what an increase in density has the potential to achieve. I am concerned about several factors that will be impacted by rezoning these parcels in particular. The parcels are adjacent to
		Island Lake and Barker Creek. Their development will require use of Central Valley Road for construction in the beginning, and daily access for residents in the newly built areas. Increased density will affect the health of Island Lake and Barker Creek, which
		empty into Dyes Inlet. Toxic runoff from impermeable surfaces covered with houses and blacktop, as well as from cars traveling through the area, can pollute the Creek. As Island Lake is part of the Silverdale water supply, additional homes using that same
		water supply will increase the load on the Lake. Further, more homes will greatly increase the load on sewage treatment facilities. Has an environmental impact study recommended how to mitigate these effects? Further, increased density will place a heavy
		burden on utilities such as electrical power, internet supply networks, and garbage/recycling pickup. Then, there is the increased burden on emergency services such as ambulance and fire. With every windstorm, we who live in our area become concerned
	Opposes Island Lake/ Barker	about all of these services if just one tree falls in the wrong place. Increased density will only increase the load on these rather fragile services. Are there any plans to increase capacity for these services? I am not usually opposed to growth and progress.
	Creek Rezone	However, in this particular case, I am greatly concerned about the impact of growth without careful consideration to its impact in an area already burdened.
		I appreciate the interactive maps and the PDFs and other documents in the above-referenced matter.
		I suggest that you supplement the documents to include the name of the entity (individual, business, etc.) requesting the reclassification. In the past, this was included in the list and all documents describing the reclassification requests.
		Of assume this information is available via the Once Decords Act to the interest of the quality asserted by a section of the cution and action is all of the charge and This is in the cutous of the quality asserted.
Dahamb Catas	la de de mana ef en mande de l'acort	Of course, this information is available via the Open Records Act. In the interest of transparency, I respectfully suggest that you include the name of the entity seeking reclassification in all of the above-referenced. This is in the interests of the public.
Deborah Gates	Include name of owner/applicant	
		Specifically, concerning the proposal to revise the zoning to allow for 5-9 houses per acre on what was formerly rural residential property, I would like to ask the county to consider the negative environmental impact to wildlife that is present in the ecosystem
		surrounding Island Lake, which also feeds into the rest of Barker Creek. The applicants have stated that only "birds and squirrels" reside on the property. I believe there should be a more extensive study to either prove their claim, or discover additional species.
		We know that deer, coyote, racoon, frogs, and even bear have been residing in the region and to say that they don't exist on former camp property is hard to believe.
		It is not to desire that the content of the content
		It is my understanding that the urban growth boundary serves to preserve some percentage of undeveloped rural space in our county and that creeks are of particular importance to protect. If there are still areas to develop INSIDE the current urban growth
		boundary, then why would Kitsap County want to allow critical drainage areas to be developed instead of protecting them? Doesn't the state require the county to adhere to protecting wetlands? If the critical drainage areas require a 150ft buffer, is that being
		held to for this development? If not, why is it OK to infringe on this property, but not all of the other properties along Barker Creek?
		As for infrastructure, are the current roads equipped for the amount of traffic this new development would produce? Will the burden of road improvements be placed on the developers?
	Opposes Island Lake/ Barker	It is my hope that Kitsap County stands with residents and developers equally. It is my perception, as someone who has gone through the building process on Rural Residential land, that code standards are enforced on home owners, so they ought to be
Grace Quartson	Creek Rezone	consistent when it comes to developers. Developers should not just get to "re-zone" something to make themselves more buildable space, if that space has already be delineated as a critical drainage area.
Grace Quartson	OF COR INCZOFIE	Of the three visions set forth, my preference of the three is the second one. I favor the "village" ideal where there is a cluster of homes that would support a few local businesses. Driving for twenty minutes to the nearest grocery store for a needed onion is
		also desirable. Fifty years ago there were far more options available to pick up misc merchandise. The convince stores then had a varied selection of food staples and supplies. Sure they cost a bit more but not the cost of a gallon of gas per item. There was
		limited fresh food. But they seemed to survive OK . I think Kitsap could do a better job making local markets successful.
Barbara Culbert	Supports Alt 2	Sent from my iPhone

		I agree with recent Kitsap Sun OPED writer, Jeri Stockdale, who implores local residents to join her in promoting preservation of the Rural Residential Status of Central Valley She refers to the recent sale of 150 acres of the former Island Lake Camp property where 55 acres has already been successfuly rezoned from the (1unit per 5 acres) to the lower URBAN DENSITY of (5-9 units per 1 acre). My husband and I do NOT support changing the (1-5 acre) Rural Residential Zoning for the remaining 100 plus acres We support and ask that Kitsap County Planners choose Alternative 2 for any future growth in the greater Central Valley area.
		I too, site environmental issues of having access to adequate water; previous development around Island Lake saw articles abound in the paper of then residents siting insuffient water and even the lake level itself had lowered due to the increased housing. Barker Creek runs south through this property in a parallel way all along Central Valley Road and has a host of wildlife that any marked development would negatively impact. But interestingly enough, no environmental statements are required to rezone! Whis that planners? Only when an owner or perspective owner brings a proposal for a project does such a statement be required for review by Kitsap County.
		While it has been some time, and no active development has appeared as yet, back on November of 2015 Royal Valley LLC had proposed a Reclassification Request for the 155 acres to have URBAN CLUSTER RESIDENTIAL Zoning be added for Single Family, Multi-family, Congregate Care (Senior Living) Mixed Use Residential and Commercial Activities for a community wide vision for acreage that fronts on then Waaga Way, now desginated as State Hwy 303 that runs north to Paulson Road. Access to St Hwy 303 and Fire/Police ingress/egress off Paulson Road was proposed. We already had issues with the ingress/egress for services as how would you prevent residents to not opt to come out the back way onto Paulson Road, a side road that is not designed to carry the kind of traffic that could handle a development's needs. The intersection of Central Valley and Paulson Road would end up requiring a light or mitigation of some kind. This development would negatively impact the Central Valley area. This plan proposal never materialized.
		In more recent years, a propsed buyer of this same Royal Valley LLC property had again, another low density plan request of the county and the sale was contingent upon Kitsap County approval of their plan. I did not follow through on the status of that requestno development is apparent at this point.
		Why do my husband and I care about the environmenal and rural status of the Central Valley area? We live here, 330' feet from the intersection of Paulson Rd and Central Valley and up to the 3rd 2.5 acre site carved from an original 10 acre plot. We purchased our raw land in 1987 and put a single wide mobile in where we lived with two children for 4 years ahead of building our 2,400 sq foot home. We developed our own septic/drainfield system, have a well, and added propane for our heating and cooking. After four years of research and getting told we would have gas since they wanted to tie the loop up crossing over Waaga Way, the county "gave" or "sold" Waaga Way to the State and lengthened St. Hwy 303 and would no longer cross a State Hwy with the gas lines. Taxes for 2023 on our 330x330 parcel, land/custom home has risen to \$6,226,28. We successfully paid off our home mortage in 2022 and are very interested in maintaining the livability of this Central Valley area we have grown to love.
		We have deep roots here, our children are fourth generation Kitsap County born. I graduated in 1971 from CKHS, my kids as well, in 1997 and 1999. I even spent 24 years working and retired from CKSD. We have seen changes occur in this area that have changed Silverdale from the community that you drove through the singular "blinking light" down from CKHS to a community with a commercial mall and the surrounding businesses that accompany such growth. Silverdale, alas, is not incorporated and must rely on Kitsap County Planners to develop responsibly. We who live in the county must rely on our County Planners to not be swayed by the development dollars they would receive from such huge proposals that literally strip our communities of their "rural" feel and status that we expect to maintain our tax values from. After all, the price tag you say our home is worth lessens when indescriminate, possibly reckless development invades spaces that have been so been protected by our forbearers.
	Opposes Island Lake/ Barker	Teer and status that we expect to maintain our tax values from: After all, the price tag you say our forsearers.
David/Nina Morse	Creek Rezone	I implore County Planners to not reduce the Rural Residential (! Unit-5 Acres) Zoning for the remaining 100 plus acres of the former Island Lake Camp property. Low density of (5-9 units per acre) is unacceptable for this Central Valley area.
		A vibrant life, strong community, and energy efficiency are all made possible by making close connections. This can't be done in 'dispersed growth' in our rural areas. When the Comprehensive Plan is updated, I would like to see continued focused growth
Brian Berdan	Supports Alt 2 or no Growth	though I would of course prefer no growth at all. That's another letter, but I will say the county needs to support reproductive healthcare options, of which we have been recently facing a shortage.
	Supplemental Information for	
Dave Wixson	Request #4 - Please include in Alt	See attachment
Dave Wixsuii	3	I am attending the meeting and from what I can gather I need to request a zoning reclassification. How do I go about this and get my change added to the alternative 2?
		Tail attending the meeting and nom what i can gather rheed to request a zoning reclassification. How do i go about this and get my change added to the alternative 2:
		My properties, 252501-1-058-1008, 252501-1-059-1007, 252501-1-060-1004 total 5.5 acres and connect with the Silverdale UGA. They are in walking distance of the Faith Fellowship Church Park and Ride which serves the Worker/Driver Bus to PSNS. I would
		like the propertyies rezoned in order to be able to fill Kitsap Countys need for more housing: In particular multifamily dwelling units in the form of duplexes.
	Would like property to be	
Jacob Cook	considered for rezone	Please let me know if there is anything I can do to move forward with getting the land rezoned. Thank you.
		I have three points to make about the alternatives being considered:
		1. I support the comments of the early speakers at the Planning Commission's public hearing who spoke in support of protecting farmland. The loss of farmland in our county is shocking. How can we develop food security in this county without protecting
		farmland? I support Alternative 2 to protect farmland and the natural environment. Alternative 2 also improves the possibility of housing for farm workers.
		2. In alternative 3, I want to express opposition to the rezoning from 1unit/20 acres to 1 unit/5 acres. Such rezoning would increase single family dwellings rather than the affordable housing we need. It also would reduce the rural and forested lands that are so important to the health of all living beings. We need to respect the homes of wildlife in our county.
		3. ElS seems to look at the amount of degradation that is occurring. It seeks to minimize damage/degradation. Yes, it is important to minimize environmental damage, but less damage is not the same as rejuvenation of our land and natural environment. Can
		the EIS also assess the effect of a given alternative's ability to allow for and support the rejuvenation of our natural environment? This might not be a state requirement, but we
		need to be more visionary in our ways of doing things to support the well-being of future generations.
		Along these lines, I would like to see the consultants include the following questions/criteria in their EIS work.
		To what extent does the alternative:
		a. promote a safe, healthy, fair, and sustainable relationship among the people, cultures, and natural environment of Kitsap County for current and future generations with attention to climate change and the limits of a healthy ecosystem? b. promote a local economy that provides a living wage and quality of life for all; the ability to live and work in one's community; and protects and rejuvenates our ecosystems in the midst of climate change?
	Í.	c. ensure that all people are treated equitably, protected, and secure with clean (non-toxic) air, water, and land where they live, work, and play?
Beverly Parsons	Additional questions about altern	a d. assure that the county's ecosystems (including forests, air, soil, water, streams, and wildlife) are protected, safe, healthy, and sustainable for current and future generations of Kitsap inhabitants, human and endemic forms of life?

		My internet cut out before I was able to testify. Kindly add these thoughts to the record for public feedback.
		Kitsap County must respond to the local affordability crisis (which parallels the regional and national crises) by reducing constraints and allowing a dramatic supply increase. By contrast, increasing regulations and other barriers to entry have made it more
		difficult to build for the lower price points. This reality has grown over the decades.
		From 1976 through 1979, 418,000 entry-level single-family houses/year were built, 34% of all new homes constructed. In the 1980s, the number fell to 314,000/year, still 33% of all new homes built. In the 1990s it shrank to just 207,000/year, and in the 2010s
		about 150,000/year. During the just completed 2010s, starter homes averaged just 55,000/year, or just 7% of new residential construction. Yikes!"
		Source: www.econ70.com
		Source: www.econ/o.com
		Therefore Leumant a combination of the Vitage Planning Commission's Dispersed Crowth Drangest Distribute growth similar to historia transfer as single family baseing. Urban areas are available accommodate growth and come additional rural
		Therefore, I support a combination of the Kitsap Planning Commission's Dispersed Growth Proposal: Distribute growth similar to historic trends focusing on single-family housing. Urban areas are expanded to accommodate growth and some additional rural
		development is allowed for housing and jobs.
Kane Fenner	Supports Alt 2 /for affordability ro	a Opponents do not recognize that attempting to preserve the status quo will only delay their children from buying (or even renting!) a starter home that they would have been able to afford in their 20'suntil their 40's.
Dr Sheila Sheinberg	Opposes including in Alt 3	Opposed to option #3. Phillips Road is not designed to accommodate hundred of additional residences.
Di Silella Silellibelg	Opposes including in Ait 5	
		I attended and spoke at the Planning Commission Mtg on Feb 21.
		Concerns I have for the proposed rezoning of the 95 acres East of Barker Creek are:
		Concerns thave for the proposed rezoning of the 33 acres tast of barker creek are.
		Destruction of the forest leading to erosion and wetter critical areas delineated on the county map. Trees help air quality.
		Destruction of the forest leading to erosion and wetter critical areas defineated on the county map. Trees help all quality.
		Rural areas are needed to recharge the Island Lake Aquifer where many get our well water. Drilling in the Island Lake Aquifer was prohibited for years due to drop in lake levels. The solution was for Silverdale Water to drill new wells on Ridgetop and pump
		millions of gallons into the lake each year. I am concerned for local wells running dry with additional water needs of new large developments
		Infillions of gallons lifto the take each year. Fail concerned for local wens running dry with additional water needs of new large developments
		Dollution of Daylor Crook due to taxis runoff from clearing and from impermeable surfaces and warming of the great from less of favort canony
		Pollution of Barker Creek due to toxic runoff from clearing and from impermeable surfaces and warming of the creek from loss of forest canopy.
		landequate read access on lakevious read to Control Valley for construction by seing FMC read is your parrow.
		Inadequate road access on Lakeview road to Central Valley for construction, bussing, EMS, road is very narrow.
		Destruction of helitat for an involetion
		Destruction of habitat for animals, birds, fish
		Infrastructura desir de Coura Boura Wester Colonda Hamilton EMC Laurantina
		Infrastructure strain on Sewer, Power, Water, Schools, Hospital, EMS, Law enforcement
		Foor of caread of Lirhan regions all through Control Valley if this is approved
		Fear of spread of Urban rezone all through Central Valley if this is approved.
		No superator of effective in the second of t
		No guarantee of affordable housing as there are no requirements for developers to provide that. The 55 acres on the West side of Barker Creek has proposal for 340 homes which are rentals and are rumored to be sold to a California investor. We need to figure
		out how to incentivize and or require affordable home ownership. New homes are needed but also need to be truly affordable.
		Environmental Impact Studies should be required before approving a rezone of a sensitive area.
Mike Shoudy	Creek Rezone	
		First of all we want to clarify that we understand that there is a housing shortage. As the county tries to plan the future growth we would like to be proactive and participate in the process. Our hope is that the county chooses ALTERNATIVE 2 to meet the need
		for housing in central Kitsap.
		As 150 acres of the Island Lake camp was sold to developers, and may be rezoned to low-density urban, we are very concerned about the counties growth management considering rezoning of the Island Lake area. If this were to be rezoned to allow 5-9 houses
		per acre, that would result in over 1000 homes in that area. We are unclear as to when an impact/feasibility study would be done but it sounds as if it would NOT be accomplished PRIOR to a rezoning. That makes no sense to us. This will effect aquifers, creeks,
		wildlife habitat etc., the need for additional utilities, not to mention the traffic problems. Central Valley road is not capable of handling that amount of additional vehicles. Developments and developers, are always devastating to the land and natural habitat,
		because the developer will most likely clear cut that land and their only concern is their bottom line. We've seen this already in new housing areas where the houses are 20ft apart.
		We own a farm off central valley road and my husbands family has been here for 3 generations. Its very disappointing to realize the loss of so many farms in this county. The county doesn't seem to recognize the importance of family farms whatsoever. When
		you look at any Kitsap County websites there is LITTLE OR NO MENTION OF FARMING. We have children coming for field trips to see our cows, chickens and gardens and it surprises me to no end that they have no idea where their food comes from (except
		you look at any kitsup county websites there is an a to he have their look comes from the arrangements and guitaris and to surprises the to he character their look comes from texture to he have the later to surprises the to he characters and guitaris and to surprises the to he characters and the surprises the surprise that the surprises the surprise the surprises the surprise the surprises the surprises the surprise that the surprise the surprises the surprise the surprises the surprise that the surprise the surprises the surprise that the surprise the surprise the surprise that the surprise the surprise that the surprise the surprise that the surprise the surprise that
		Safeway). NO FARMS, NO FOOD.
		Safeway). NO FARMS, NO FOOD. Also there is a plan for 159 homes to be built just east and adjacent to our farmland. Its very disturbing that according to the developer, there is NO PLAN TO LEAVE ANY TREES as a buffer to our pastureland. We have requested that they retain some trees
		Safeway). NO FARMS, NO FOOD.
		Safeway). NO FARMS, NO FOOD. Also there is a plan for 159 homes to be built just east and adjacent to our farmland. Its very disturbing that according to the developer, there is NO PLAN TO LEAVE ANY TREES as a buffer to our pastureland. We have requested that they retain some trees between properties, but we have never received a straight answer, and our concerns have fallen on deaf ears at the DCD. So Im very leary of any new projects in our area. Lets look at what we want Kitsap to look like in the future, just another urban community or do we have a vision of something a little more original?
Cindy Alpress		Safeway). NO FARMS, NO FOOD. Also there is a plan for 159 homes to be built just east and adjacent to our farmland. Its very disturbing that according to the developer, there is NO PLAN TO LEAVE ANY TREES as a buffer to our pastureland. We have requested that they retain some trees between properties, but we have never received a straight answer, and our concerns have fallen on deaf ears at the DCD. So Im very leary of any new projects in our area. Lets look at what we want Kitsap to look like in the future, just another urban community or do we have a vision of something a little more original? Keep the urban growth in Silverdale. I hope that there will be some effort to help those of us who want to keep the farming industry healthy in Kitsap. I dont see that as a priority at the present.
Cindy Alpress Rick Cadwell	Supports Alt 2, Opposes Island Lak Opposes including in Alt 3 (oppose	Safeway). NO FARMS, NO FOOD. Also there is a plan for 159 homes to be built just east and adjacent to our farmland. Its very disturbing that according to the developer, there is NO PLAN TO LEAVE ANY TREES as a buffer to our pastureland. We have requested that they retain some trees between properties, but we have never received a straight answer, and our concerns have fallen on deaf ears at the DCD. So Im very leary of any new projects in our area. Lets look at what we want Kitsap to look like in the future, just another urban community or do we have a vision of something a little more original? Keep the urban growth in Silverdale. I hope that there will be some effort to help those of us who want to keep the farming industry healthy in Kitsap. I dont see that as a priority at the present.
		Safeway). NO FARMS, NO FOOD. Also there is a plan for 159 homes to be built just east and adjacent to our farmland. Its very disturbing that according to the developer, there is NO PLAN TO LEAVE ANY TREES as a buffer to our pastureland. We have requested that they retain some trees between properties, but we have never received a straight answer, and our concerns have fallen on deaf ears at the DCD. So Im very leary of any new projects in our area. Lets look at what we want Kitsap to look like in the future, just another urban community or do we have a vision of something a little more original? Keep the urban growth in Silverdale. I hope that there will be some effort to help those of us who want to keep the farming industry healthy in Kitsap. I dont see that as a priority at the present.
		Safeway). NO FARMS, NO FOOD. Also there is a plan for 159 homes to be built just east and adjacent to our farmland. Its very disturbing that according to the developer, there is NO PLAN TO LEAVE ANY TREES as a buffer to our pastureland. We have requested that they retain some trees between properties, but we have never received a straight answer, and our concerns have fallen on deaf ears at the DCD. So Im very leary of any new projects in our area. Lets look at what we want Kitsap to look like in the future, just another urban community or do we have a vision of something a little more original? Keep the urban growth in Silverdale. I hope that there will be some effort to help those of us who want to keep the farming industry healthy in Kitsap. I dont see that as a priority at the present. See attachment
		Safeway). NO FARMS, NO FOOD. Also there is a plan for 159 homes to be built just east and adjacent to our farmland. Its very disturbing that according to the developer, there is NO PLAN TO LEAVE ANY TREES as a buffer to our pastureland. We have requested that they retain some trees between properties, but we have never received a straight answer, and our concerns have fallen on deaf ears at the DCD. So Im very leary of any new projects in our area. Lets look at what we want Kitsap to look like in the future, just another urban community or do we have a vision of something a little more original? Keep the urban growth in Silverdale. I hope that there will be some effort to help those of us who want to keep the farming industry healthy in Kitsap. I dont see that as a priority at the present. See attachment Thank you very much for allowing me to speak Tuesday evening. Our parcels are the four which front on 11631 and 11643 Silverdale Way. As noted, they are ideally located for amenities: access to dog park, skate park, Clear Creek walking trail, transit, and

		The plan has several flaws.
		A)It does not reflect Kitsap County's needs!!
		B)The UGA is too small!!
		C)Climate change provisions are not supportable by actual science.
		D)No preplanning for future roads.
		E)No substantive and workable solutions to address housing affordable for all income levels and in particular the median income households and navy families, E3-E5, in particular.
William Palmer	Various Issues with County Plans	F)No meaningful involvement of citizens in plan construction. Open house is not interactive debate about what should or should not be addressed in plan.
Richard A. Brown	Various Issues with County Plans	Not workable. This plan not enough urban growth area. It will destroy single family housing.
	Bernie Kenworthy on Behalf of	
	Baumgarter, Parcel #092501-4-	
	081-2001, 092501-4-064-2002 &	
	092501-4-080-2002). More	
	supplemental information was	
	sent for the record on Feb 17,	
Bernie Kenworthy	2023.	See Attachment
Bernie Kenworthy	Bernie Kenworthy on behalf of Pai	See Attachment
	Bernie Kenworthy on Behalf of	
	Dumont Parcel (James Alford),	
	(TPN: 4472-002-021-0101), More	
	supplemental	
	information/support was sent on	
Bernie Kenworthy	Feb 17, 2023	See Attachment
		I am writing concerning the new zoning plan that would rezone parcels 016, 001 and 002 from Rural Density to Urban Low Density.
		I know that the county is under pressure to get more housing. However, I think one still has to consider the stewardship of the land for ALL, including wildlife.
		I know that the country is under pressure to get more nousing. However, I think one still has to consider the stewardship of the land for ALL, including wilding.
		Please keep this land Rural.
		Friedse keep tills latiu kurat.
		We have spent plenty of money trying to mitigate the damage we have done to the salmon habitat. PLEASE don't change this. Please be cognizant of the impact this will have on wildlife in the area that depend on that area for refuge and access to water.
		If you look at areas of this photo, you will see which areas at the top that have been built up and how thick it can be. The trees directly below will all be gone. From the shed on middle left, where Barker Creek starts to flow, would be better served to remain
		open. (The picture is from the top of the current development project is, looking south. Emerald Heights Elementary is to the top right as a reference.)
	Opposes Island Lake/ Barker	Topen. (The picture is noth the top of the current development project is, looking south. Emerald neights Elementary is to the top right as a reference.)
	Creek Rezone	I am sorry that land bought on spec. by California developers might not turn the big profit. However, there was a reason this land wasn't zoned differently. We need to be cognizant of how we are impacting our environment.
Caroline Futaansuu	Creek Nezone	That is sorty that land bought on spec. by Camornia developers might not turn the big profit. However, there was a reason this land wash t zoned differently. We need to be cognizant of now we are impacting our environment.
		Leave things the way they are!!
		Last time they adjusted the comprehensive plan we got screwed over so bad —it was ridiculous. And it was CORRUPT! Jan Angel put an individual or two on the committee who had vested interest in property that they rezoned from 1 house per 5 acres to 6-7
		houses per acre over on Baker/Phillips Rd. When the guy. Dupree submitted plans he didn't even show our community Lake on his plans! So corrupt! All about the money for him and more tax money for the county of course. You've got to start taking into
		consideration why we moved out this way originally—>> to have more land and peace and quiet! Please consider our feelings once in a while instead of money, money, money for developers. It has become a zoo out by us. We can't afford to move. Just leave
		Phillips road alone PLEASE!!! We don't need any more housing out this way. The traffic is crazy on Phillips and the speed limit of 45 needs to be reduced from 45 down to 35. We are 5 houses up from Phillips and it sounds like a freeway as the cars go about 55!
Danna Olsen	Opposses Phillips Rd. Rezone	Our Lake Emelia was ruined by the Ridgeline development. Just stop changing land use out here. Leave it alone. No more building except for 1 house per 5 acres. I am sick of our county reps not representing our views.
William Broughton (Kitsap		I support both alternatives 1 and 2.
		As you are aware Ueland Tree Farm (UTF) owns over 2000 acres in central Kitsap County with over 20 millions tons of permitted basalt and round rock that will support Kitsap County for decades to come. We also recycle concrete, asphalt and are permitted to
		construct a soil facility that will take in woody debris and create wood chips, mulch, compost and top soil. We support Alternative 3 (https://www.kitsapgov.com/dcd/PEP%20Documents/CompPlan2024_BremWest%20UGA_draft_zoning_map_ALT3.pdf).
		The proposed zoning in Alternative 3 will bring the permitted uses in the Kitsap County Comprehensive Plan in line with the historical industrial activity at Kitsap Quarry that dates back to at least the 1960s, as well as anticipated future industrial uses. These
		industrial uses include taking in clean fill, concrete, asphalt and woody debris that will provide a variety of recycled, basalt, round rock and soil products for residents and businesses in Kitsap County. The community directly benefits from having these resources
		centrally located and near major roads. Both transportation costs and the carbon footprint are lower because these products are available closer to their customers. Plus, operating locally keeps family wage jobs in the County and substantially reduces the
		number of long haul truck trips driven on the County's roads. Kitsap Quarry often has trucks dump clean fill, concrete and asphalt and then leave with a finished product, reducing operator and project costs as well as the negative environmental impact of the
		activity.
	Supplemental information for	
Mark Mauren (Ueland Tre	• •	After considerable private investment, the main access to Kitsap Quarry is via Werner Road, which has long been an arterial road that supports industrial uses and provides direct access to Hwy 3.
,	Supports Alt 3, in particular	I would like to go on record that I support the implementation of Alternative # 3 changes in the Silverdale Growth area. In particular the change to property on Nels Nelson Road.
	reclassificatoin to property on	
Jodee Strickland	Nels Nelson Road	Thank-you for including this email into the record and for choosing Alternative # 3 for the Sivlerdale area.
-		,

		Helpdesk@kitsap.gov]
		We love Kitsap County and live here because of it's unique beauty and quality of life. We strongly feel that Kitsap County is a special place that needs to be protected from further development.
		Last year, we were devastated to learn that a developer (Sequoia Springs) had submitted an application that proposes to completely clear-cut 55 acres of pristine forestland adjacent to our home. This development is on land already zoned for Urban Low Density. Sequoia Spring's proposal for premium lease/rental homes provides no buffer or greenbelt between the existing neighborhoods. Our concerns about the impact of this development and future proposed developments include:
		The clear-cutting of forest destroys the natural beauty of the neighborhood(s) and cause potential damage to surrounding properties.
		The complete destruction of habitat for animals, birds and fish.
		Removal of trees that are needed for air quality and ground stability. Island Lake needs rural areas to recharge Island Lake's Aquifer.
		The Barker Creek will become polluted from impermeable surfaces and warming of the creek from loss of the forest canopy.
	Supports Alt 1; Concerned with clear cutting of forest land, and	Kitsap County's infrastructure is already strained. Residents of the area are already highly cognizant of this fact! Adequate roads, sewers, power, water, schools, hospital, EMS/fire department and law enforcement all need to be in place BEFORE any additional developments are approved.
Dave and Diana McReyno	l Opposes Barker Creek Rezone	For these reasons and more, we are in favor of "Alternative One" of the Comprehensive Plan. We do not want to see any additional rezoning of Kitsap County land at this juncture.
		The Port of Kingston Newsletter Issue 03/March 2023 outline three alternatives for the comp plan updates.
Deborah macKinnon	Supports Alt 2	I would simply like to go on record in support of Alternative 2 "Compact Growth/Urban Center Focus."
Staci C. Jocson	Opposes Island Lake/ Barker Creek Rezone	It is ridiculous to cram in 5-9 houses per acre in an already too congested area. Silverdale Kitsap is turning into a city with the population of Seattle moving to this side and out of staters in droves since Covid driving up house prices and availability. Homelessness is up and so is crime. These homes will not be affordable to low income or senior citizens so it is only going to add to our problems. Our own children who grew up here cannot even afford to buy their own homes in their home towns. Our infrastructure cannot keep up. Too many people here already for our local schools, police, firefighters, and hospitals to keep up. If you offer up these new homes the prices will still be way too high and it doesn't help any locals who have paid into and developed this area for years or help keep families together. It's only gotten worse and this new explosion of homes is adding to the problems. Say "NO" to the re-zoning of the Barker Creek/Central Valley/ Island Lake areas. We are not equipped to add that huge development here. My name is Dan Parker and along with my wife Emese Parker and my parents, Tim and Becky own the Parker parcels up for reclassification (TPN: 092501-4-013-2004, 092501-4-019-2008, 092501-4-041-2000, 092501-4-014-2003).
		I grew up in Kitsap County and I am a proud graduate of Central Kitsap High School, later graduating from the University of Puget Sound and eventually Tufts Medical School, and my parents have lived in Silverdale for 30 years. My father worked as a local teacher and my mother worked and continues to work as a local pharmacist. Over the last 10 years we have developed and rented local properties and have current low income housing tenants. We understand the difficulty facing Kitsap county residents in finding affordable housing.
		It is our desire to transform these four parcels into an active and vibrant neighborhood which can meet our community's needs. The parcels are ideally situated close to downtown Silverdale and the freeway, with easy access to parks, bus service, and community trails. Utilities will be easy to access on Silverdale Way, and the parcels are flat lots without streams or wetlands and will be very easy to develop.
		We would like to maintain active ownership of the property, and will seek to work with the county to provide environmental and affordable housing to meet future needs. We have a dream to make the entire community Zero Net Energy if possible, or at least low energy, which will greatly reduce the energy costs of the occupants and the burden to the energy grid. To this end, we need the zoning to allow for Urban Medium-Density so that energy gains can be had through shared walls and structures. Urban Medium-Density will also enable us to keep more units available for affordable housing.
		As a doctor, I would also like to see if Harrison Hospital has interest in long term rental of some of the dwellings to allow traveling nurses and other short term and new staff the opportunity to meet local needs. This partnership has worked well for other communities and could be a huge win for Kitsap County in providing the critical medical staff we need.
		We have a sincere interest in developing this property in a responsible manner with long term implications, and we would like to partner with the Planning Commission to make this happen. We are a small family with limited resources and will seek the partnership of state and local government to make a truly exciting community for Kitsap County. Our ability to undertake this project hinges directly on the overall burden and cost of the project. We would like to meet the housing and community needs of Kitsap while also pioneering the way into the future of zero energy housing, so please help us in this process.
Dan Parker	Supports Reclassification and Supplemental Information	Please approve our rezoning to Urban Medium with Urban Medium-Density comprehensive plan designation.

		I just received in the mail the newsletter from Port of Kingston detailing the update to the comp plan that is underway.
		All of the public meetings on the schedule have already occurred, before notice was given to Kingston residents.
		This lack of advance notice is unacceptable. This update affects Kingston probably more than any other part of the county.
		If the goal is to have a plan that takes into consideration the needs of the public, how can this be fair?
		Why has DCD not made its own outreach to the community?
	More advanced notice and	We currently have a 140 unit apartment project sitting unfinished and vacant in Kingston which is a blight on our community.
	outreach is needed for large	Before we proceed with more efforts like this to force unaffordable multifamily housing we need to involve as many residents in the process, rather than have people wonder how this happened after the fact. We already have zoning in place that allows for
Paul Groomer	multifamily projects.	dense housing in buildings up to 45' in height. Please consider revising your schedule to include more engagement opportunities with the community.
		North Kitsap School District has reviewed all three alternatives and supports both alternatives 2 and 3.
		As a provider of community services, North Kitsap School District believes that both options 2 and 3 uphold the intent of the Growth Management Act and provide practical means to accommodate growth.
		Specifically, the North Kitsap School District owns property currently adjacent to the Silverdale UGA. Our parcel, 032501-2-002-2007, is identified for inclusion into the Silverdale UGA as part of both alternatives 2 and 3. The NKSD parcel was previously part of the Silverdale Urban Growth Area. (2006 Comprehensive Plan)
	Supports Alt 2 and Alt 3. This parcel was part of UGA in 2006	The property has access to utilities and public services such as transit and can serve as a sensible zoning transition for the border of the Urban Growth Area.
Jason Rhoads (North Ki	tsa Comp Plan.	NKSD thanks the planning commission for its efforts and consideration of alternatives 2 and 3.
·		I am writing to express my opposition to further-rezoning of the former Island Lake Crista Camp property which would allow builders to construct 5-9 houses per acre, rather than current zoning of 1 home per 5 acres. 150 acres in total (some has been rezoned
		already) would be so jam-packed with houses, people, cars, crime, pollution, etc). The rural Central Valley area needs to be protected from the urbanization and detriment such a change would cause!
		Four generations of my family have enjoyed the country life that Central Valley offers. With acreage between homes, we and our neighbors have farmed, raised livestock, rode horses, ice-skated together on local ponds, attended potlucks and barn dances, and
		contributed well to society. Get the picture?! We did not overburden our roadway, waterway (aquifer), or any other 'way'. There was an abundance of wildlife, health and happiness as we grew up! 'Hoot Creek' in Central Valley was named after my brother.
		Our roots run deep here, and I am adamant in wanting the Central Valley area protected from overzealous land developers forcing detrimental consequences. Our rural community deserves better!
	Opposes Island Lake/ Barker	
Lori Iles	Creek Rezone	Please divert growth toward the already urbanized Silverdale area rather than compromise the future and legacy of our Central Valley gem!

Kitsap County Department of Community Development, Planning Commission, and Board of County Commissioners:

Re: Objection to a portion of Alternative 3 of the ten-year comprehensive plan update

Dear Sirs and Madams,

Please consider the following as objection to changing the zoning of the property located at 9506 Mickelberry from Regional Commercial to Urban Restricted as contained in Alternative 3 of the currently contemplated ten-year comprehensive plan update.

This property as currently zoned (Regional Commercial) allowing multifamily housing, meets the goals of State House Bill 1220 as well as Alternative 2 contained in the currently contemplated ten-year comprehensive plan update. Among the goals, features, and policy initiatives this property helps meet as currently zoned include:

- -Helps meet population and employment growth.
- -Increases housing diversity by promoting multi-family and missing middle housing.
- -Property Tax Programs, expedited permitting and regulatory flexibility to incentivize development in centers. The subject property would be a prime candidate for the contemplated Multi-Family Tax Exemption to increase affordability. Over-the-counter permitting as well as establishing this general area as a SEPA exclusionary zone due to recent studies with positive outcomes conducted related to traffic, wetlands, geotechnical, and hydrogeology on the subject property as well as the neighboring properties that have recently been developed as well as the regional hospital serving the greater area located just a couple of blocks to the Northeast. All of the above lead to more timely and affordable housing.
- -Multifamily in this zone does not affect density or alterations in rural areas.
- -This property is located within walking distance to major employers and would help support transit if established at 30 minute intervals within the Silverdale Urban Center.
- -<u>Urban Growth:</u> This property has been proven to encourage development in urban areas where adequate public facilities and services exist.
- -**Reduces Sprawl:** This property reduces the inappropriate conversion of undeveloped land into sprawling, low-density development.
- -<u>Transportation</u>: This property encourages efficient multimodal transportation systems that are based on regional priorities and coordinated the County comprehensive plan.
- -<u>Housing:</u> This property helps plan for accommodate housing that is affordable to a majority of economic segments of the population and helps promote a variety of residential densities and housing types.
- -Economic Development: This property, as currently zoned, encourages economic development throughout the area that is consistent with adopted comprehensive plans and promotes economic opportunities for citizens in the area.

-<u>Property Rights:</u> The current property rights of landowners shall be protected against arbitrary and discriminatory actions. Below is the stated purpose of the "Urban Restricted" zone being proposed in Alternative 3 from the Kitsap County Zoning Code:

"The urban restricted zone is applied to areas within urban growth areas that have been identified with a significant concentration of critical areas regulated pursuant to Title 19, or are planned as greenbelts, and are therefore appropriate for lower-density development.

These areas may include significant salmon spawning streams, wetlands and/or steep slopes. Actual densities allowed will be determined at the time of land use approval, following a site-specific analysis and review of potential impacts to the on-site or adjacent critical areas."

Numerous studies are currently on file with Kitsap County that prove there is not a "significant concentration of critical areas" as stated in the purpose of zoning this property as Urban Restricted.

In summary, to zone this property as Urban Restricted as outlined in the proposed Alternative 3 would be arbitrary and discriminatory.

Thank you for the opportunity to comment,

Rick Cadwell Kitsap County Resident Re: Wixson Reclassification request & Public Comment for Consideration (#4 on KC County Reclassification list)

Parcel #'s: 022501-2-007-2003, 022501-2-034-2000, 022501-2-006-2004, 352601-3-024-2000, 352601-3-023-2001

I am writing this document in regard to my public comment/request for zoning reclassification on parcels that I own off of Anna Rd in Poulsbo (North end of Central Valley Rd.). These parcels were not included in Alternative 3, for consideration by Kitsap County Board of Commissioners.

Following the release of the current proposed plan I phoned Colin Poff and he explained to me that the main reasons a parcel(s) would not be considered for reclassification from Rural Protection to Rural Residential are:

- 1. If it has more intense critical areas
- 2. Or to avoid spot zoning.

In this document I will describe why those restricting characteristics do not describe my parcels. I believe that with further evaluation, these parcels should be identified as Rural Residential in the Alternative 3 Plan.

All five parcels included in my reclassification request are owned by my wife and me and are contiguous to each other. We have owned these parcels since the 1980s/1990s. These Parcels are currently zoned Rural Protection (1 Du/ 10 Ac), we are requesting a zoning change to Rural Residential (1 Du/ 5 Ac). With Rural Residential zoning and the few additional lots we will be able to add, it will be feasible to bring utilities to our parcels, which can then eventually be sold and developed into additional housing stock for Kitsap County. It is worth mentioning that we already have PSE Primary power 660' into our property and Silverdale Water has confirmed that a water main is available to serve this property from Anna Rd.

Rural Protection and Rural Residential zoning are very similar in description. We believe it is important to point out the similarities in "purpose" to these two types of zonings to show that they can coexist successfully (like they currently do in many parts of Kitsap County). According to the Kitsap County website, both the Rural Residential and Rural Protection zones "...promote low-density residential development and agricultural activities that are consistent with rural character".

Spot Zoning

Other parcels that are on the Alternative 3 list requesting RR from RP are also bordering RP zoning. Our parcels also legally abut RR zoning.

These parcels abut publicly owned Anna Rd via a private driveway (60'x 660') that is owned by us. This means that they physically abut the zoning area that we want, just like other parcels in our area that have requested to reclassify from RP to RR. As Colin Poff mentioned in his follow up email, there is no specific criteria for how much of a parcel must abut the requested zoning. Since our contiguous parcels abut RR, as well as abutting another parcel (owned by our neighbor) that is on the Alt 3 list for RR consideration, our request cannot be excluded by using "spot zoning" as a reason.

Anna Rd. is the North/South split between Rural Residential and Rural Protection zoning, so if our zoning is changed, we will not be changing the neighborhood feel to Anna Rd. residents, as half of them already

have rural residential zoning, and the overwhelming majority of parcel owners on both sides off Anna Rd are on parcels much smaller than 5 acres.

We were made aware (by Colin Poff) that the planning commission does not take historical zoning into account when making decisions about current and future zoning, however historical zoning has allowed 90% of neighboring parcels to be 5 acres or smaller already. By making this note, we are not trying to infer those previous zonings allowed smaller lots (ironically historical zoning would have allowed our parcels to be 2.5 acres), we are simply pointing out what lot sizes exist in our area, and how if ours were made smaller, they would in turn fit in better to our neighborhood.

In the entire cluster of parcels that span the distance from Anna Rd to Liberty Bay (as shown on the county parcel search "zoning" overlay) I have only been able to count 9 parcels that are even bigger than ten acres. Because of the Rural Protection classification - Kitsap County is negatively restricting just 9 parcel owners in this area. The remaining parcel owners in this area are unaffected by the change to 5 acre lots, even if the entire region adopted 1 du/ 5ac zoning.

Even if reclassifying our property to RR was "Spot Zoning" (although as previously defined it is not "Spot Zoning") - it would have no negative effect on our neighborhood as the majority of our neighboring parcels are 5 acres or smaller.

Early in this process we had a virtual Q&A with a staff member from Kitsap County (I believe her name is Melissa Shumake). She mentioned that I should try to get one of my neighbors involved in the reclassification request as it would be more likely to get consideration if more than one family/parcel was making the same request. I did discuss this point with one of my neighbors (Case Zegstroo) and he too wanted to request RR zoning for his parcel. He filled out an application and was able to make it on to the Alt 3 list, and ironically we were not. Does that make his inclusion (and our exclusion) in the Alt 3 recommendations - spot zoning? To be clear – we are in no way suggesting that the Zegstroo property should be removed from the RR recommendation.

Critical Areas

According to Kitsap County's "purpose" for each zoning classification, as well as phone and email correspondence with Colin Poff the differences in the two zoning classifications - involve critical areas. Rural Protection; "...protects environmental features such as significant visual, historical and natural features, wildlife corridors, steep slopes, wetlands, streams and adjacent critical areas". Whereas Rural Residential; "... is applied to areas that are relatively unconstrained by environmentally sensitive areas or other significant landscape features. These areas are provided with limited public services".

When questioned on these differences, Colin did share the following explanation: "...Again, RP generally covers properties that have more critical areas than RR would, but this is not always the case. This is not always consistent because RP covers large areas, and RR covers large areas. We wouldn't necessarily have an RP parcel surrounded by RR, simply because it has more critical areas".

Our parcels can easily be described as "relatively unconstrained" by critical areas, a key word in the Rural Residential zoning purpose. We have equal or less critical areas than other parcels on the

Alternative 3 list as well as equal or less critical areas on parcels currently zoned Rural Residential - according to the Kitsap County Parcel Search "critical areas" overlay.

When our parcels are examined on the Kitsap County parcel search "critical areas overlay" it can be observed that our parcels do not contain any extreme critical area characteristics that would group them into not being able to fit with rural residential zoning. We do not have "steep slopes", "large fish streams" or "wetlands". Our property's critical areas can be easily defined as "relatively unconstrained by environmentally sensitive areas or other significant landscape features".

I have included in my email, a document showing three examples of similar parcels that wish to be rezoned to Rural Residential that have made it onto the Alt 3 list, which contain multiple types of critical areas that are equal to or more extreme than the critical areas found on our parcels.

I have also included a couple of examples of parcels that are near our parcels, that already have Rural Residential zoning, and contain critical areas equal to or more extreme than our parcels.

With these minimal relatively unconstrained critical areas, we believe that it is incorrect to say that "critical areas" prevents our parcels from being good candidates for Rural Residential zoning.

Request

Because of the reasons discussed, we believe that our parcels should be reconsidered for inclusion in the current zoning reclassification map as Rural Residential. We do hope that the members of the board will take the time to review the details that we have shared. If the Board decides not to recommend our property for Rural Residential zoning we would like to know the reason(s) why we would be excluded. We appreciate your time in this process.

Sincerely,

David Wixson

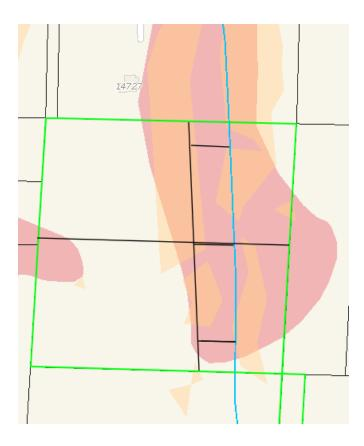
Critical areas on our parcels

022501-2-007-2003 (10.69-acre parcel)

Has low-moderate slope on less than half of parcel with a seasonal 1ft wide creek running along one edge of the parcel. On the Kitsap County Parcel Search "critical areas" overlay, it should be noted that the creek is light blue signifying that it is a "non-fish habitat". According to my own knowledge of the parcel and the "critical area" overlay, there are no areas with "hydraulic soils/potential wetlands", there are also no "DNR NWI Surveyed wetlands or waterbodies".

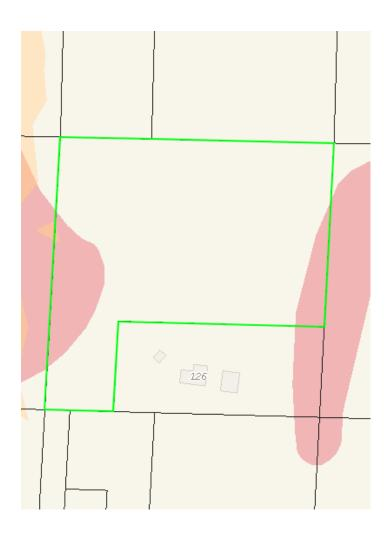
When using the measuring tool on the Kitsap County Parcel search to create a 100 ft buffer from the seasonal creek, there are 6.5 acres of almost level, usable land. If we split this parcel horizontal, to create two 5-acre parcels (like the four existing 5-acre parcels to the north of our 10-acre parcel), each of our two 5 acre lots would have approximately 3.25 acres of property for a homesite, yard, driveways, septic system, and 1.75 acres of trees, walking trails, and preserved rural forest.

The angled black vertical line drawn on the parcel below displays a potential 100 ft buffer from the creek. The horizontal black line is an example of how to split the parcel into two five acre lots. These two lots would each have over 3.25 acres of buildable area.



022501-2-006-2004 (7.43-acre parcel)

Parcel has low-moderate slope on approximately 10% of parcel with no creeks, waterbodies, or wetlands of any kind. There are no other critical areas of any kind on the parcel it is gently sloped to the north.



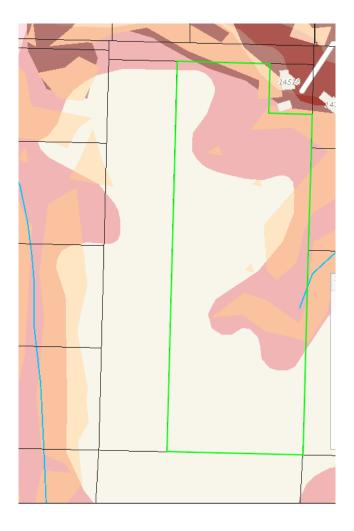
352601-3-024-2000 (12.08 acres)

352601-3-023-2001 (6.3 acres)

The 12-acre parcel (highlighted in green) has low to moderate slope in two areas of the property but is not by any means incumber by these areas. The parcel search shows a non-fish creek that extends 20 feet into the parcel on the eastern line, there are no other critical areas of any kind on this parcel.

The 6-acre parcel (to the left of the highlighted parcel) has no wetlands, streams, or any kind of critical areas, except for a low slope on the western property line in about the middle of the parcel.

Neighboring parcels to the west (5 acre lots) have more critical areas than these two parcels.



Example 1 of parcel on Alternative 3 list with critical areas.

Reclassification Request #25

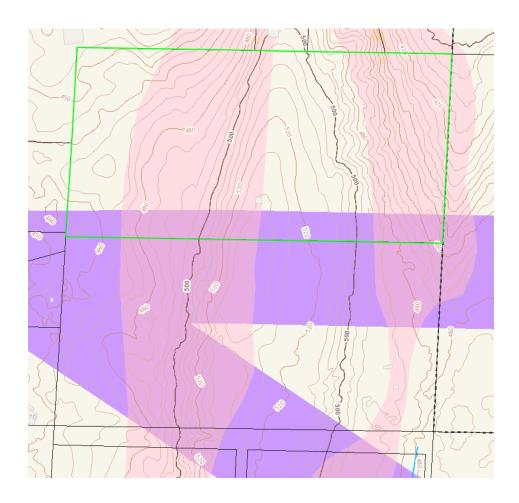
Parcel #'s: 012401-1-023-1008, 012401-1-023-1009

Owner: Hubert's Christmas Tree Farm

Location: Seabeck Hwy

Two 20-acre parcels both with critical areas (High seismic hazard area and Moderate erosion hazard area). The zoning on these parcels is currently Rural Wooded (1 DU/ 20 Ac). Owners have requested Rural Residential (1 DU/ 5 Ac). These two parcels are on the Alt 3 map.

Our parcels have equal critical areas in terms of "moderate erosion hazard" but our parcels have no dark purple overlay signifying "High seismic hazard area". We are only trying to change one zoning level, this parcel owner is changing two levels.



Example 2 of parcel on Alternative 3 list with critical areas.

Reclassification Request #74

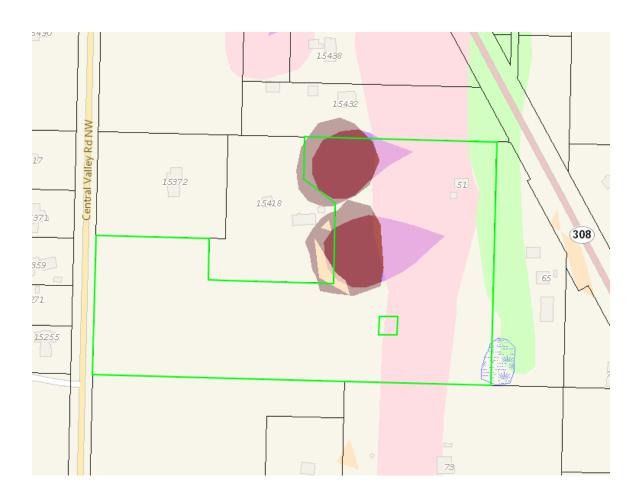
Parcel #: 342601-1-002-2001

Owner: Gloria Edwards

Location: Central Valley (Northwest of our parcels)

One 11.5-acre parcel with critical areas (High seismic hazard area, Moderate erosion hazard area). The zoning on these parcels is currently Rural Protection (1 DU/ 10 Ac). Owners have requested Rural Residential (1 DU/ 5 Ac).

Our parcels have far less critical areas than this parcel. Our parcels, like this one abut the rural residential zoning that we both have requested, but this parcel is on the alt 3 map, and we are not.



Example 1 of parcel in general vicinity of ours with critical areas and existing Rural Residential zoning.

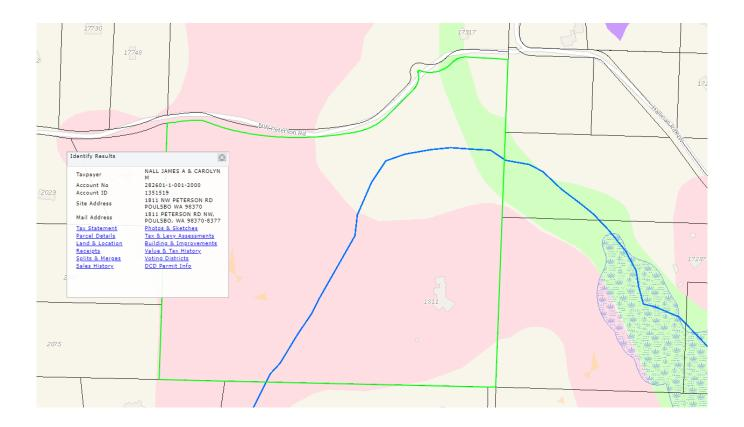
Parcel #: 282601-1-001-2000

Owner: James and Carolyn Nall

Location: Central Valley (Northwest of our parcels towards HWY 3)

One 31.8-acre parcel with critical areas (Fish Habitat Stream, Moderate erosion hazard area, Potential Wetlands). The zoning on this parcel is currently Rural Residential (1 DU/ 5 Ac).

Our parcels do not have any fish habitats or potential wetlands. We share the same "moderate erosion hazard" overlay, however this parcel is almost completely covered in this overlay. This parcel has more critical features than any of ours.



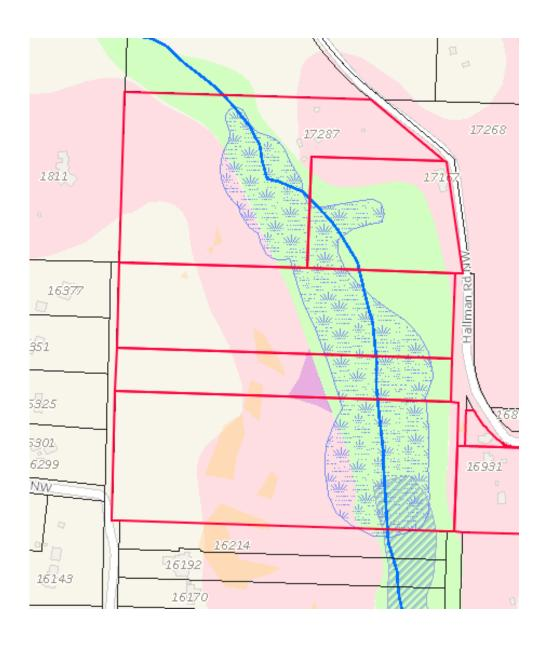
Example 2 of parcel in general vicinity of ours with critical areas and existing Rural Residential zoning.

2000, 272601-3-017-2009

Owner: Larry Mueller

Location: Northwest of our parcels West of Viking Way off Hallman Rd)

5 parcels totaling 48.46 acres parcel with critical areas much more extreme than our parcels have (Fish Habitat Stream, Moderate erosion hazard area, Potential Wetlands, 100 year floodplain, High seismic hazard, DNR surveyed wetlands). The zoning on this parcel is currently Rural Residential (1 DU/ 5 Ac).



February 11, 2023

Colin Poff Planning Supervisor Kitsap County DCD CPoff@Kitsap.gov

Subject: Rezone/UGA Incorporation for Parcel 262702-2-030-2003 (Kingston)

Colin,

Thank you for your notification that our parcel is under consideration for rezone to Urban Restricted (UR 1-5 DU/AC). We see that it is included in Alternative 3, which is the "Dispersed Growth/Rural Jobs Focus" scenario, instead of the Alternative 2, the "Compact Growth/Urban Center Focus" scenario. We think that a portion of our 20-acre parcel should be considered to be zoned UM and included with Alternative 2 and that doing so would advance the County's goals for the Kingston area as much or more than other proposed UM inclusions (shown on Alternative 2) mainly because our parcel abuts two relatively small parcels that are already zoned UM so that all three parcels together make a higher density development more feasible for the area.

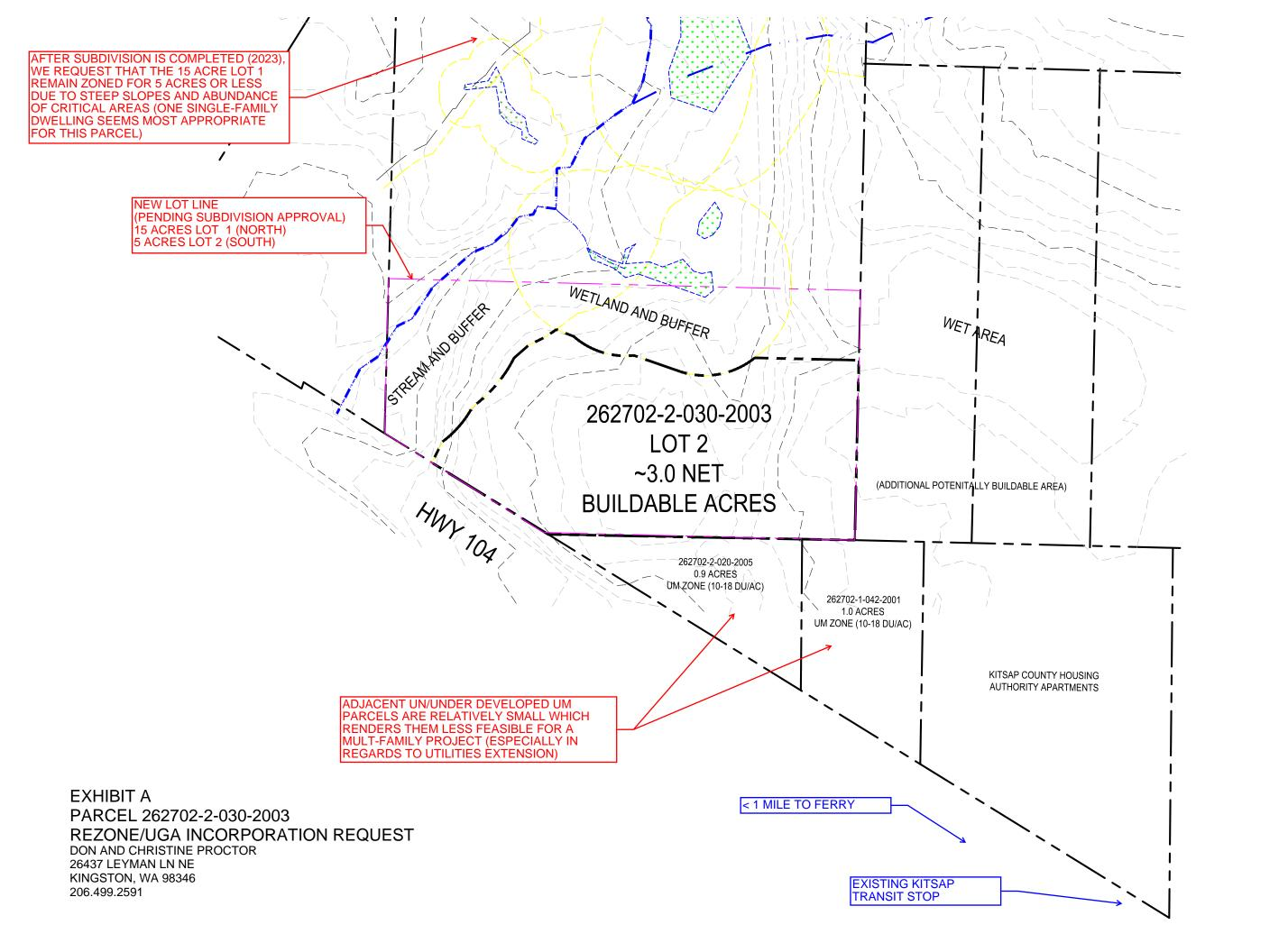
But, we are not asking for our entire 20 acres to be rezoned (see Exhibit A, attached). We submitted a subdivision application in 2022 that would create one 5-acre lot along Highway 104 (adjacent to the two UM zoned parcels) and one 15-acre lot to the north. We desire to withdraw the 15-acre lot from the rezone request after the subdivision is approved. As part of the subdivision application, we have surveyed all critical areas and buffers as delineated by our consultants (also shown on Exhibit A) and our geotechnical consultant has determined that the area is feasible for construction. Following is a list of reasons why we think our proposal is beneficial to the Kingston area and the County's planning goals:

- 1. Our new 5-acre parcel will provide up to about 3 acres of buildable area which could be an attractive multi-family project especially if combined with the adjacent 2 acres of undeveloped UM zoned parcels.
- 2. A multi-family development at this location would fit in well with the surrounding uses. It would be the third complex in a row along the north side of the highway. Zoning along the south side of Hwy 104 is Industrial. The other sides would be open spaces which would be very nice for a multi-family development to have somewhat of a rural characteristic and environment for at least some of the residents. Our new 5-acre lot will not abut any existing single-family homes so that development of a multi-family project there would not make any existing homeowners uncomfortable.
- 3. Our parcel is on Hwy 104, has access rights onto WSDOT right of way, is less than one mile to the ferry system, and there is a Kitsap Transit stop one block away.
- 4. Inclusion of our parcel would spread the costs for extending utilities into the area over more development and make all other projects more feasible, increasing the chances that the County's plans for this part of Kingston will come to fruition sooner.

Thank you for your consideration.

Don and Christine Proctor 26437 Leyman Ln NE Kingston, WA 98346

copy: compplan@Kitsap.gov; RGelder@Kitsap.gov attachments: Exhibit A



Colin Poff

From: Berni Kenworthy berni kenworthy@axislandconsulting.com

Sent: Friday, February 17, 2023 8:25 AM

To: Eric Baker; Colin Poff
Cc: jimalford1701@gmail.com

Subject: Planning Commission - Dumont Parcel Reclassification Request Letter of Support

Attachments: EmailFromMegSands.jpg

Follow Up Flag: Follow up Flag Status: Flagged

[CAUTION: This message originated outside of the Kitsap County mail system. DO NOT CLICK on links or open attachments unless you were expecting this email. If the email looks suspicious, contact the Helpdesk immediately at 360-337-5555, or email at Helpdesk@kitsap.gov]

Eric & Colin – I am submitting the following to the Planning Commission record for the referenced reclassification request.

Planning Commissioners,

I am a representative for the Dumont parcel (TPN: 4472-002-021-0101) reclassification application which requests to revert the subject parcel back to its pre-2016 **Urban Low** zoning designation. The Dumont parcel is outlined in green below and is home to a single-family residence:



The neighboring parcel to the north which is home to the Tracyton Tavern (TPN: 4472-002-016-0207) filed for a reclassification during the 2016 comprehensive plan update in an effort to bring its parking lot into compliance. The request was to rezone from **Urban Low** to **Neighborhood Commercial** to resolve the nonconforming use of a parking lot in a residential zone. A boundary line adjustment was then to be conducted in order to place the tavern and parking lot on the same parcel while maintaining code-required setbacks. See below for an aerial of the neighboring parcel (Tracyton Tavern) outlined in green for reference.



The Dumont parcel to the south was inadvertently also rezoned from **Urban Low** to **Neighborhood Commercial** during the comprehensive plan update. The Dumont parcel was not part of the request, and it was later confirmed by Kitsap County Planner, Meg Sands, that the rezone of the Dumont parcel was in error and that the error would be corrected during the next update (see attached email from Meg Sands). I respectfully request that this parcel now be rezoned back to **Urban Low** as part of the preferred alternative in order to correct the noted error.

Thank you, Berni Kenworthy



Berni Kenworthy, MSE, PE Owner at Axis Land Consulting

PO Box 596 Poulsbo, WA 98370

Mobile: 360-509-3716

Email: berni.kenworthy@axislandconsulting.com

Colin Poff

From: Berni Kenworthy berni kenworthy@axislandconsulting.com

Sent: Friday, February 17, 2023 11:12 AM

To: Eric Baker; Colin Poff

Cc: Tim; 'Dan Baumgartner'; Jeff Coombe - JCM Property Management (jeff@jcmpm.com)

Subject: RE: Planning Commission - Baumgartner & Simons Family Reclassification Request

Letter of Support

[CAUTION: This message originated outside of the Kitsap County mail system. DO NOT CLICK on links or open attachments unless you were expecting this email. If the email looks suspicious, contact the Helpdesk immediately at 360-337-5555, or email at Helpdesk@kitsap.gov]

Good morning,

Please note the following correction below.

Thank you, Berni

From: Berni Kenworthy

Sent: Friday, February 17, 2023 7:42 AM

To: Eric Baker <Ebaker@kitsap.gov>; Colin Poff <CPoff@kitsap.gov>

Cc: Tim <tim@benik.com>; 'Dan Baumgartner' <dan@benik.com>; Jeff Coombe - JCM Property Management

(jeff@jcmpm.com) <jeff@jcmpm.com>

Subject: Planning Commission - Baumgartner & Simons Family Reclassification Request Letter of Support

Eric & Colin, I am submitting the following to the Planning Commission record for the referenced reclassification. Thank you, Berni

Planning Commissioners,

I am a representative for the reclassification application for the Baumgartner (Benik Corporation) and Simons Family (Silverdale Plumbing) parcels (TPN: 092501-4-081-2001, 092501-4-064-2002 & 092501-4-080-2002). The application requests that all three parcels be rezoned to **Business Center** with an **Urban Industrial** comprehensive plan designation. The two northern properties are currently zoned as **Business Park** and are home to Benik Corporation and Silverdale Plumbing. The southernmost parcel is currently zoned as **Urban Low Restricted** and is a vacant parcel where Benik Corporation would like to expand. The parcels are outlined below:



These three parcels are centrally-located to the Silverdale core – a regional center anticipated for population growth which will create an increased need for primary wage employment in the professional and technical fields. These parcels are easily served by existing access, utilities and transit services within Silverdale Way. No wetland, stream or geotechnical hazard areas are mapped on the vacant lot making expansion easily feasible from a critical areas perspective. Development of the vacant lot would be subject to the land use/development regulations and permitting requirements in place at the time of application. However, it is the intent of the owner that the development of the lot would result in neighborhood character similar to the existing character of the Fairfield Business Park. Because the parcels are uniquely located to provide living wage employment opportunities in an area of expected growth, I respectfully request that this application be considered for retention as part of the county's preferred alternative.

Thank you, Berni Kenworthy



Berni Kenworthy, MSE, PE Owner at Axis Land Consulting

PO Box 596 Poulsbo, WA 98370

Mobile: 360-509-3716

Email: berni.kenworthy@axislandconsulting.com



Colin Poff

From: Berni Kenworthy berni Kenworthy@axislandconsulting.com

Sent: Friday, February 17, 2023 7:52 AM

To: Eric Baker; Colin Poff

Cc: tkparker99@aol.com; dansportsmed@gmail.com

Subject: Planning Commission - Parker Reclassification Request Letter of Support

Follow Up Flag: Follow up Flag Status: Flagged

[CAUTION: This message originated outside of the Kitsap County mail system. DO NOT CLICK on links or open attachments unless you were expecting this email. If the email looks suspicious, contact the Helpdesk immediately at 360-337-5555, or email at Helpdesk@kitsap.gov]

Eric & Colin, I am submitting the following to the Planning Commission for the referenced reclassification. Thank you, Berni

Planning Commissioners,

I am a representative for the reclassification application for the Parker parcels (TPN: 092501-4-013-2004, 092501-4-019-2008, 092501-4-041-2000, 092501-4-014-2003). The application requests that all four parcels be rezoned from **Urban Restricted** to **Urban Medium** with an **Urban Medium-Density** comprehensive plan designation. The parcels are outlined below:



These four parcels are centrally-located to the Silverdale core – a regional center anticipated for population growth and associated housing needs. These parcels are easily served by existing access, utilities and transit services within Silverdale Way. No wetland, stream or geotechnical hazard areas are mapped on the vacant lots making development easily feasible from a critical areas perspective. Development of the properties would be subject to the land use/development regulations and permitting requirements in place at the time of application. It is the goal of the owner to explore alternative housing types to help address the housing affordability crisis within the Kitsap region. Because the parcels are uniquely suited to provide housing density where growth is expected and near living wage employment opportunities in the Silverdale urban growth area, I respectfully request that this application be considered for retention as part of the county's preferred alternative.

Thank you,

Berni Kenworthy



Berni Kenworthy, MSE, PE Owner at Axis Land Consulting

PO Box 596 Poulsbo, WA 98370

Mobile: 360-509-3716

Email: berni.kenworthy@axislandconsulting.com