

2026 – 2031 Transportation Improvement Program (TIP)

David Forte & Melissa Mohr

Kitsap County Public Works 2025

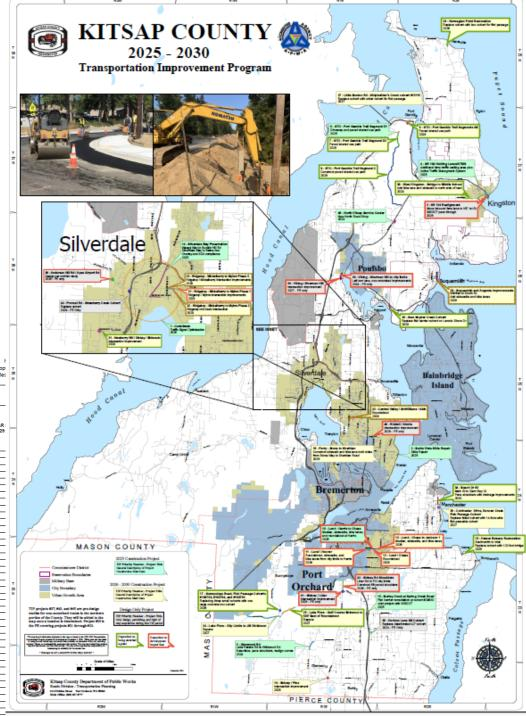


Transportation Improvement Program (TIP)

- 6-year <u>plan</u> for transportation improvement
- Identifies "Capital" (improvement) Projects
- "Constrained" must have dedicated funding
 Agency: Kitsap County

		PROJECT COSTS IN THOUSANDS OF DOLLARS																	
								FUNDING SOURCE INFORMATION											
								FEDERA	L FUNDS										
TIP PROJECT NO.	IMPROVEMENT TYPE(S)	FUNC. CLASS	TOTAL LENGTH	PROJECT PHASE	TIF District	FUND. STATUS	MONTH / YEAR PHASE STARTS	FEDERAL FUND CODE	FEDERAL COST BY PHASE	RAP / CAPP / TIA / UATA / PWTF / OTHER	STATE OR OTHER FUNDS	IMPACT FEES	LOCAL FUNDS	TOTAL	YEAR 1 2025	YEAR 2 2026	YEAR 3 2027	YEAR 4 2028	YEAR 2029
CRP# 3700				P.E.		Н													_
1 CodeGreen	CPTY			R/W		Н									_			-	├
Traffic signal optimization software	CFII	1	1	Const.		s	1/24	HSIP	484		_	_		484	484			_	_
Traine agrisi operinzazion sontrare				Total		Ť		11011	484		_			484					_
52690 MP 0.33-0.38		+		Total	-	Н			404					404					\vdash
Nonfreight CRP# 3701				P.E.		\vdash									_				-
2 Bahla Vista Silde Repair	RC	09	0.05			Н					_				_				_
2 Dania Vista Silos Repair	100	100	0.00	Const.		s	5/25				_		650	650	650				\vdash
				Total		ů	JI 20				_		650	650					-
20509 MP 2.75-3.35	_	+	_	Total	\vdash	\vdash					_		500					_	-
T3 CRP# 2618				P.E.		\vdash					_				_				\vdash
3 Glenwood Road	3R	07	0.60			Н					_	_			_			_	-
Lake Helena Road to Wildwood Road	J.C	10,	0.60	Const.		s	5/24			RAP-24	1152		748	1900	1900				-
Resurface and pave shoulders				Total	1 1	•	0124			PEAP*24	1152		748	1900					\vdash
MP 23.65-23.85		+	-	Total	-	Н				_	1102		/40	1300	1300			-	├
T3 CRP# 1636				P.E.	١.١	s	1/23	STP-23	10	WSDOT	30	_		40	40		_	_	-
4 SR 104 Holding Lane/ATMS	Ferry	٠,	0.20	R/W		Ť	1120	011-20	- 10	110001					-				_
Kingston Active Traffic Management System	1 0119	"	0.20	Const.		s	3/25	STP-24	1178					1178	1178				
rangabit Acave trailic management System				Total	1	ů	JIZJ	31F-24	1188		30			1218					-
MP 24.25-24.85	_	+	_	Total	1	\vdash			1100					1210	12.10				_
T3 CRP# 1635				P.E.	1.1	s	1/19					30		30	10	10	10		\vdash
5 SR 104 Realignment	cs	14	0.60			Ť					_				-				-
Move inbound ferry lane to NE 1st Street	"	1		Const.		Н									_				
County participation on State project				Total		Н						30		30	10	10	10		<u> </u>
71 1 17	\neg	+	_			\Box													-
CRP# 1631				P.E.		s	1/24						100	100	100				
6 STO - Port Gamble Trail Segment D1	P&T	N/A	0.14	R/W		H													<u> </u>
Construct gravel driveway and paved shared use path from park boundary to				Const.		s	4/25						1300	1300	1300				
south end of parking lot				Total		H							1400	1400					
	-	1		1	Н	Н									1				
CRP# 1644				P.E.		Р	1/25			Grant	200			200	200				
7 STO - Port Gamble Trail Segment D2	P&T	N//	0.67	R/W		Н													
Construct paved shared use path parking lot to Segment C	1.2		1	Const.		Р	4/26			Grant	1400			1400	1	1400			
				Total		Н					1600			1600					
79770 MP 0.00-0.13 / 79775 MP 0.00-0.16		1			т	Н									1				
Nonfreight CRP# 1645				P.E.		s	1/21						50	50	50				-
8 STO - Port Gamble Trail Segments AE	P&T	09	0.50	RW		S	1/23						50	50					
Construct naved shared use noth along Canyer fir and into Bort Camble	1	1	1	Const		P	4/26			Grant	3000	-		3000		3000			-





Available \$'s (Road Fund)

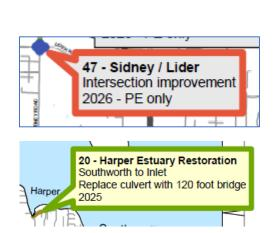
Property Tax (Road Levy, Unincorporated)

Fuel Tax (Unincorporated)

Misc.

Transportation Impact Fees

Grants



Slide Repair

14 - Bahia Vista Slide Repair

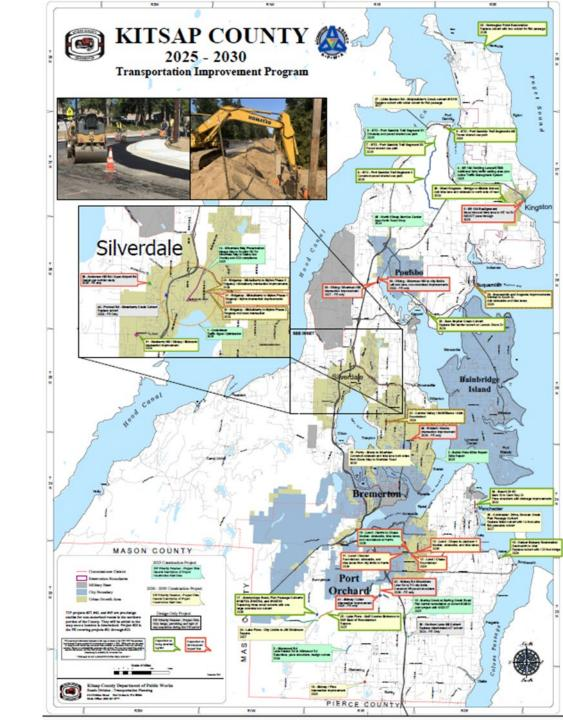




Project Identification

- "Contingency List" Projects
- Updated "deficiency lists" safety, congestion
- Public suggestions





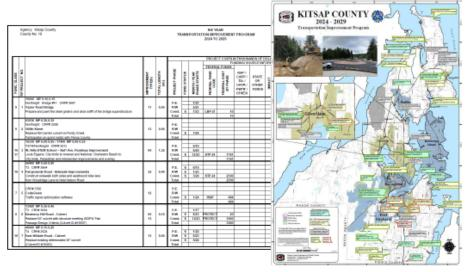
Competitive Project Selection

- Projects are scored and ranked
- Apply available \$'s
 - Type of available \$'s impact project selection
 - Project delivery scheduled
- Board of County Commissioners updated process in 2024



Transportation Improvement Program (TIP) Annual Update Process

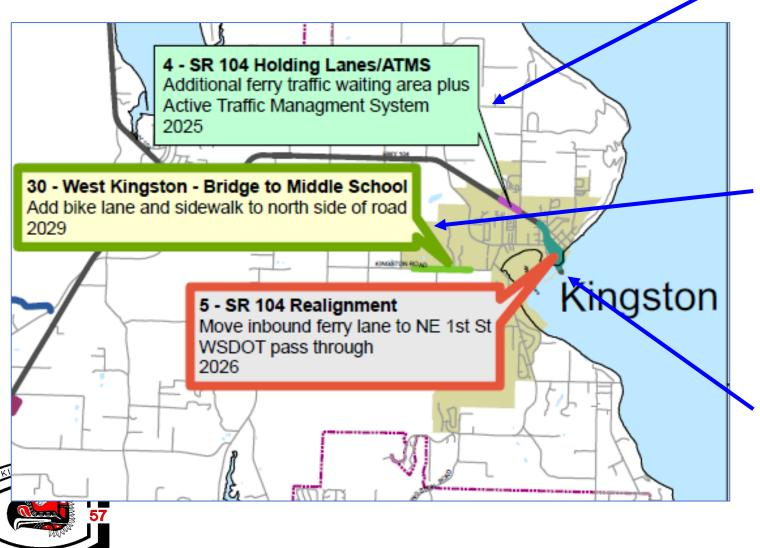
2024



Kitsap County Public Works Transportation Planning 614 Division Street, MS-26 Port Orchard, WA 98366



TIP Projects - Kingston

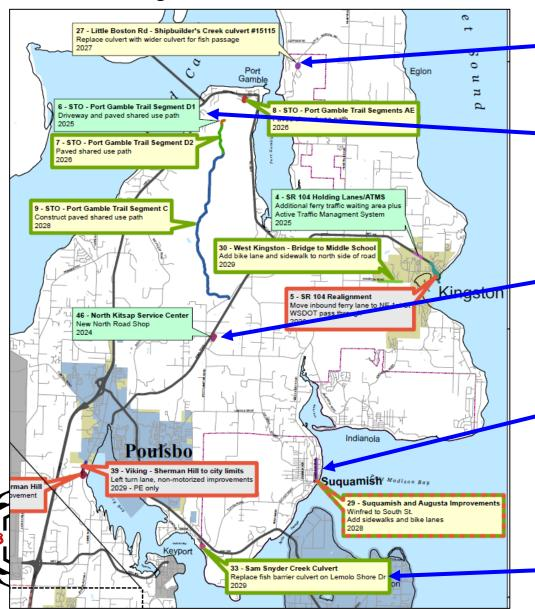


Construction start – July, (slight delay)
Operations – WSF in Fall

 Did not get grant, seeking other grant source

WSDOT: significant delay to identify need and scope of fish passage barrier

TIP Projects – Selected North Kitsap



- Requires additional funding from Navy
- Construction this summer

Completed this summer

Seeking grant funding

Awaiting grant determination

www.Kitsap.gov/pw



Plan Your Project

- > Call Before You Dig
- > Connect to Sewer
- Decant Facility Use
- > Rain Gardens
- Right of Way Permits
- > Roads Standards
- > Road Vacations
- > Title VI
- Transportation Improvement Plan
- > Water Purveyor Discharge

http://kcowa.us/tip



Roads Division

Transportation Improvement Program (TIP) & Annual Construction Program

Public Works prepares the Six-Year Transportation Improvement Program (TIP) and Annual Construction Program to update and coordinate the county's future plans for road and transportation improvements.

Prior to the adoption of the TIP, the Board of County Commissioners conducts formal public hearings so the public can provide input and suggestions for projects.

Six-Year Transportation Improvement Program Resolution 2024-2029

Annual Road Program Resolution 2024

<u>Annual Bridge Report 2022</u>

TIP Map for 2024-2029

TIP Project Evaluation Process: An evaluation system is used for the selection of transportation projects for funding in the county's TIP program. Projects that are placed into the process are scored and ranked using objective criteria. These criteria include safety and/or capacity needs, structural condition, availability of funding, and timing of the funding, especially for state and federally funded programs.

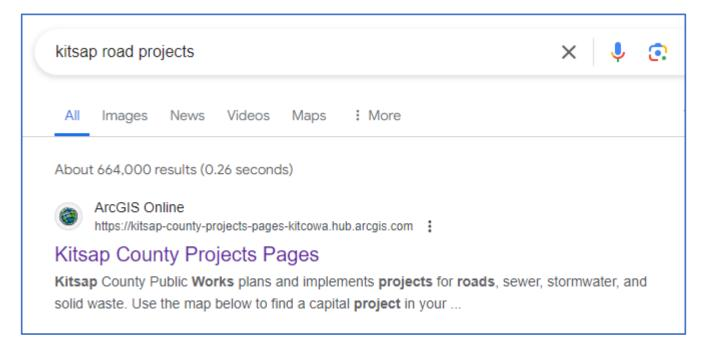
Project Evaluation System

To Submit A Transportation Capital Project Idea

Transportation Planning

Learn more about the Transportation Planning Section and view associated planning documents.







https://kitsap-county-projects-pages-kitcowa.hub.arcgis.com/



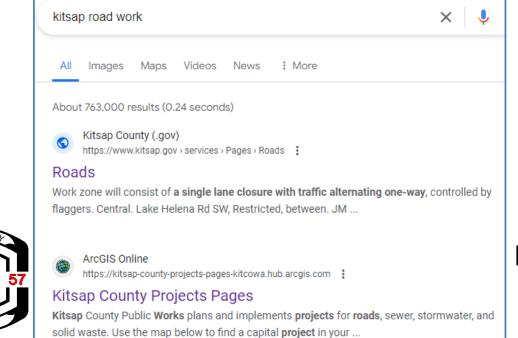
Kitsap1 - Your first stop for County services!

Roads



The Road Report

~	Road name	Road Status	Parameters	Location	Date work begins	Date work ends	Reason	Impact	Comments, notes or other information
	Anderson Hill Rd	Restricted	from	Rising Hill Ln to Mountain Vista Ln	4/30/2024	5/1/2024	Maintenance	Moderate delays between 5 and 10 minutes	Travel Way Paving -Flaggers Present, Moderate Delay
	Clear Creek Rd	Restricted	from	Pioneer Hill to Mountain View	5/1/2024	5/3/2024	Maintenance	Moderate delays between 5 and 10 minutes	Shoulder Maintenance -Flaggers Present, moderate delays.



https://www.kitsap.gov/services/Pages/Roads.aspx



Thank You www.Kitsap.gov/pw

Melissa Mohr

Kitsap County Public Works

mmohr@kitsap.gov

